

Council meeting agenda

Thursday, May 18, 2023

10:30 AM

Metro Regional Center Council Chamber, https://www.youtube.com/live/x2CR4xt9t2g ?feature=share, https://zoom.us/j/615079992, or

877-853-5257 (toll free) (Webinar ID:

615079992)

This meeting will be held electronically and in person at the Metro Regional Center Council Chamber. You can join the meeting on your computer or other device by using this link: https://www.youtube.com/live/x2CR4xt9t2g?feature=share

Call to Order and Roll Call

2. Public Communication

Public comment may be submitted in writing. It will also be heard in person and by electronic communication (video conference or telephone). Written comments should be submitted electronically by emailing legislative coordinator @oregonmetro.gov. Written comments received by 4:00 p.m. the day before the meeting will be provided to the council prior to the meeting.

Those wishing to testify orally are encouraged to sign up in advance by either: (a) contacting the legislative coordinator by phone at 503-813-7591 and providing your name and the agenda item on which you wish to testify; or (b) registering by email by sending your name and the agenda item on which you wish to testify to legislativecoordinator@oregonmetro.gov. Those wishing to testify in person should fill out a blue card found in the back of the Council Chamber.

Those requesting to comment virtually during the meeting can do so by joining the meeting using this link: https://zoom.us/j/615079992 (Webinar ID: 615079992) or 888-475-4499 (toll free) and using the "Raise Hand" feature in Zoom or emailing the legislative coordinator at legislativecoordinator@oregonmetro.gov. Individuals will have three minutes to testify unless otherwise stated at the meeting.

3. Consent Agenda

3.1 Consideration of the April 6, 2023 Council Meeting

23-5885

Minutes

Attachments: 040623c Minutes

MG Devereux (he/him), Metro

Resolution No. 23-5322

Staff Report

Attachments:

6.1 Ordinance No. 23-1493, For the Purpose of Annexing to

ORD 23-1493

ORD 23-1494

the Metro District Approximately 20.27 Acres Located in

Hillsboro on the East Side of NE Sewell Ave

Presenter(s): Glen Hamburg (he/him), Metro

Attachments: Ordinance No. 23-1493

Exhibit A
Staff Report
Attachment 1

6.2 Ordinance No. 23-1494, For the Purpose of Annexing to

the Metro District Approximately 27.41 Acres Located in Hillsboro on the East Side of NE Sewell Ave and the North

Side of NE Evergreen Rd

Presenter(s): Glen Hamburg (he/him), Metro

Attachments: Ordinance No. 23-1494

Exhibit A
Staff Report
Attachment 1

- 7. Chief Operating Officer Communication
- 8. Councilor Communication
- 9. Adjourn

Metro respects civil rights

Metro fully complies with Title VI of the Civil Rights Act of 1964, Title II of the Americans with Disabilities Act, Section 504 of the Rehabilitation Act and other statutes that ban discrimination. If any person believes they have been discriminated against regarding the receipt of benefits or services because of race, color, national origin, sex, age or disability, they have the right to file a complaint with Metro. For information on Metro's civil rights program, or to obtain a discrimination complaint form, visit oregonmetro.gov/civilrights or call 503-797-1890. Metro provides services or accommodations upon request to persons with disabilities and people who need an interpreter at public meetings. If you need a sign language interpreter, communication aid or language assistance, call 503-797-1890 or TDD/TTY 503-797-1804 (8 a.m. to 5 p.m. weekdays) 5 business days before the meeting. All Metro meetings are wheelchair accessible. Individuals with service animals are welcome at Metro facilities, even where pets are generally prohibited. For up-to-date public transportation information, visit TriMet's website at trimet.org

Thông báo về sự Metro không kỳ thị của

Metro tôn trọng dân quyền. Muốn biết thêm thông tin về chương trình dân quyền của Metro, hoặc muốn lấy đơn khiểu nại về sự kỳ thị, xin xem trong www.oregonmetro.gov/civilrights. Nếu quý vị cần thông dịch viên ra dấu bằng tay, trợ giúp về tiếp xúc hay ngôn ngữ, xin gọi số 503-797-1700 (từ 8 giờ sáng đến 5 giờ chiều vào những ngày thường) trước buổi họp 5 ngày làm việc.

Повідомлення Metro про заборону дискримінації

Metro з повагою ставиться до громадянських прав. Для отримання інформації про програму Metro із захисту громадянських прав або форми скарги про дискримінацію відвідайте сайт www.oregonmetro.gov/civilrights. або Якщо вам потрібен перекладач на зборах, для задоволення вашого запиту зателефонуйте за номером 503-797-1700 з 8.00 до 17.00 у робочі дні за п'ять робочих днів до зборів.

Metro 的不歧視公告

尊重民權。欲瞭解Metro民權計畫的詳情,或獲取歧視投訴表,請瀏覽網站www.oregonmetro.gov/civilrights。如果您需要口譯方可參加公共會議,請在會議召開前5個營業日撥打503-797-

1700(工作日上午8點至下午5點),以便我們滿足您的要求。

Ogeysiiska takooris la'aanta ee Metro

Metro waxay ixtiraamtaa xuquuqda madaniga. Si aad u heshid macluumaad ku saabsan barnaamijka xuquuqda madaniga ee Metro, ama aad u heshid warqadda ka cabashada takoorista, booqo www.oregonmetro.gov/civilrights. Haddii aad u baahan tahay turjubaan si aad uga qaybqaadatid kullan dadweyne, wac 503-797-1700 (8 gallinka hore illaa 5 gallinka dambe maalmaha shaqada) shan maalmo shaqo ka hor kullanka si loo tixgaliyo codsashadaada.

Metro의 차별 금지 관련 통지서

Metro의 시민권 프로그램에 대한 정보 또는 차별 항의서 양식을 얻으려면, 또는 차별에 대한 불만을 신고 할 수www.oregonmetro.gov/civilrights. 당신의 언어 지원이 필요한 경우, 회의에 앞서 5 영업일 (오후 5시 주중에 오전 8시) 503-797-1700를 호출합니다.

Metroの差別禁止通知

Metroでは公民権を尊重しています。Metroの公民権プログラムに関する情報について、または差別苦情フォームを人手するには、www.oregonmetro.gov/civilrights。までお電話ください公開会議で言語通訳を必要とされる方は、Metroがご要請に対応できるよう、公開会議の5営業日前までに503-797-1700(平日午前8時~午後5時)までお電話ください。

សេចក្តីជូនដំណឹងអំពីការមិនរើសអើងរបស់ Metro

ការគោរពសិទ្ធិពលរដ្ឋរបស់ ។ សំរាប់ព័ត៌មានអំពីកម្មវិធីសិទ្ធិពលរដ្ឋរបស់ Metro
ឬដើម្បីទទួលពាក្យបណ្ដឹងរើសអើងសូមចូលទស្សនាគេហទំព័រ
www.oregonmetro.gov/civilrights¹
បើលោកអ្នកត្រូវការអ្នកបកប្រែកាសានៅពេលអង្គ
ប្រជុំសាធារណៈ សូមទូរស័ព្ទមកលេខ 503-797-1700 (ម៉ោង 8 ព្រឹកដល់ម៉ោង 5 ល្ងាច
ថ្ងៃធ្វើការ) ប្រាំពីរថ្ងៃ
ប្រជុំសាធារណៈ សូមទូរស័ព្ទមកលេខ 503-797-1700 (ម៉ោង 8 ព្រឹកដល់ម៉ោង 5 ល្ងាច
ថ្ងៃធ្វើការ) ប្រាំពីរថ្ងៃ

إشعار بعدم التمييز من Metro

تحترم Metro الحقوق المدنية. للمزيد من المعلومات حول برنامج Metro الحقوق المدنية أو لإيداع شكوى ضد التمييز، بُرجى زيارة الموقع الإلكتروني www.oregonmetro.gov/civilrights. إن كنت بحاجة إلى مساحدة في اللغة، يجب عليك الاتصال مقدماً برقم الهاتف 797-1700 (من الساعة 8 صباحاً حتى الساعة 5 مساحاً وكم مساحة 5 مساحاً، أيام الاثنين إلى الجمعة) قبل خمسة (5) أيام عمل من موحد الاجتماع.

Paunawa ng Metro sa kawalan ng diskriminasyon

Iginagalang ng Metro ang mga karapatang sibil. Para sa impormasyon tungkol sa programa ng Metro sa mga karapatang sibil, o upang makakuha ng porma ng reklamo sa diskriminasyon, bisitahin ang www.oregonmetro.gov/civilrights. Kung kailangan ninyo ng interpreter ng wika sa isang pampublikong pulong, tumawag sa 503-797-1700 (8 a.m. hanggang 5 p.m. Lunes hanggang Biyernes) lima araw ng trabaho bago ang pulong upang mapagbigyan ang inyong kahilingan.

Notificación de no discriminación de Metro

Metro respeta los derechos civiles. Para obtener información sobre el programa de derechos civiles de Metro o para obtener un formulario de reclamo por discriminación, ingrese a www.oregonmetro.gov/civilrights. Si necesita asistencia con el idioma, llame al 503-797-1700 (de 8:00 a. m. a 5:00 p. m. los días de semana) 5 días laborales antes de la asamblea.

Уведомление о недопущении дискриминации от Metro

Metro уважает гражданские права. Узнать о программе Metro по соблюдению гражданских прав и получить форму жалобы о дискриминации можно на вебсайте www.oregonmetro.gov/civilrights. Если вам нужен переводчик на общественном собрании, оставьте свой запрос, позвонив по номеру 503-797-1700 в рабочие дни с 8:00 до 17:00 и за пять рабочих дней до даты собрания.

Avizul Metro privind nediscriminarea

Metro respectă drepturile civile. Pentru informații cu privire la programul Metro pentru drepturi civile sau pentru a obține un formular de reclamație împotriva discriminării, vizitați www.oregonmetro.gov/civilrights. Dacă aveți nevoie de un interpret de limbă la o ședință publică, sunați la 503-797-1700 (între orele 8 și 5, în timpul zilelor lucrătoare) cu cinci zile lucrătoare înainte de ședință, pentru a putea să vă răspunde în mod favorabii la cerere.

Metro txoj kev ntxub ntxaug daim ntawv ceeb toom

Metro tributes cai. Rau cov lus qhia txog Metro txoj cai kev pab, los yog kom sau ib daim ntawv tsis txaus siab, mus saib www.oregonmetro.gov/civilrights. Yog hais tias koj xav tau lus kev pab, hu rau 503-797-1700 (8 teev sawv ntxov txog 5 teev tsaus ntuj weekdays) 5 hnub ua hauj lwm ua ntej ntawm lub rooj sib tham.

January 2021

Consideration of the April 6, 2023 Council Meeting Minutes Consent Agenda

Metro Council Meeting Thursday, May 18th, 2023

Metro

600 NE Grand Ave. Portland, OR 97232-2736 oregonmetro.gov



Minutes

Thursday, April 6, 2023 10:30 AM

Metro Regional Center Council Chamber, https://www.youtube.com/live/-cKzqeCj2YU?feature=share, https:// zoom.us/j/615079992, or 877-853-5257 (toll free) (Webinar ID:6150799920

Council Meeting

1. Call to Order and Roll Call

Council President Peterson called the Metro Council Meeting to order at 10:30 a.m.

Present: 6 - Council President Lynn Peterson, Councilor Christine Lewis,
Councilor Mary Nolan, Councilor Gerritt Rosenthal,
Councilor Duncan Hwang, and Councilor Ashton Simpson

Excused: 1 - Councilor Juan Carlos Gonzalez

2. Public Communication

Council President Peterson opened the meeting to members of the public wanting to testify on a non-agenda items.

There was one person that testified:

<u>Lightning:</u> stated that Multnomah County was not running their animal shelter well. Lightning wanted a tri-county office of Animal Services created, a tri-county euthanasia panel made, for SB883 to be in effect, and a new animal shelter built.

Seeing no further discussion on the topic, Council President Peterson moved on to the next agenda item.

3. Consent Agenda

3.1 Resolution No. 23-5319, For the Purpose of Amending the 2021-24 MTIP to Re-Scope OR8/Canyon the Rd Project Reflect only the Beaverton Pedestrian Enhancement Portion Allowing it to Meet Federal Delivery Requirements

Attachments: Resolution No. 23-5319

Exhibit A
Staff Report

3.2 **Resolution No. 23-5324**, For the Purpose of Appointing a New Member to the Tri-County Planning Body

Attachments: Resolution No. 23-5324

Staff Report

Attachment 1

3.3 Consideration of the September 8, 2022 Council Meeting Minutes

Attachments: 090822c Minutes

3.4 Consideration of the September 15, 2022 Council Meeting Minutes

Attachments: 091522c Minutes

3.5 Consideration of the September 29, 2022 Council Meeting Minutes

Attachments: 092922c Minutes

Council President Peterson called for a motion to approve

the Consent Agenda.

A motion was made by Councilor Nolan, seconded by Councilor Rosenthal, to adopt items on the consent agenda. The motion passed by the following vote:

Aye: 6 - Council President Peterson, Councilor Lewis, Councilor Nolan, Councilor Rosenthal, Councilor Hwang, and

Councilor Simpson

Excused: 1 - Councilor Gonzalez

4. Resolutions

4.1 Resolution No. 23-5323, For the Purpose of Authorizing the Sale of General Obligation Refunding Bonds

Presenter(s):

Josh Harwood (he/him), Metro

Attachments: Resolution No. 23-5323

Staff Report

Council President Peterson called on Josh Hardwood

(he/him), Metro to present to Council.

Hardwood noted that staff has the chance to refinance some of the outstanding bonds from the 2008 Zoo Bond Program. Staff wants to shorten the maturities of some of the bonds and ultimately reduce interest payments that taxpayers pay. Metro has outstanding debt from 2006 Natural Areas Bond 2008 Zoo Bond, 2018 Affordable Housing Bond, and 2019 Parks and Nature Bond. Hardwood noted that staff regularly

looks at the debt for opportunities for savings and only moves forward with refinancing if there will be actual savings. Staff asked Council to authorize Resolution No. 23-5323.

Council Discussion:

Councilor Hwang asked how much the savings would be. He also asked if the savings are tied to current interest rates. Hardwood mentioned that they would be saving just under a \$1 million on about a \$50 million repayment. He mentioned that when issuing a bond, they forecast the tax base. If the tax base increases faster than expected, staff can maintain the same tax rates, capture more revenue, and pay back the bonds sooner. Hardwood noted that this is what staff is essentially trying to do.

Council President Peterson thanked staff for their work, so they can take advantage of these opportunities.

Councilor Rosenthal asked how often staff does this review. Hardwood noted that they do the review on an ongoing basis. He mentioned that it is at least annually because they have a contract with their financial advisors to monitor regularly.

Seeing no further discussion on the topic, Council President Peterson moved on to the next agenda item.

A motion was made by Councilor Simpson, seconded by Councilor Nolan, that this Resolution was adopted. The motion carried by the following vote:

Aye: 6 - Council President Peterson, Councilor Lewis, Councilor Nolan, Councilor Rosenthal, Councilor Hwang, and Councilor Simpson

Excused: 1 - Councilor Gonzalez

5. Ordinances (Second Reading and Vote)

5.1 **Ordinance No. 23-1492**, For the Purpose of Amending Metro Code Chapter 7.05 to Improve Clarity Regarding Penalties and Interest and Other Housekeeping Updates and Declaring an Emergency

Presenter(s): Josh Harwood, Metro

Attachments: Ordinance No. 23-1492

Exhibit A Staff Report

Council President Peterson stated that the first reading and public hearing for Ordinance No. 23-1492, took place on Thursday, March 23.

Council President Peterson called on <u>Josh Hardwood</u> (he/him), Metro to present to Council.

Council Discussion:

Council President Peterson thanked staff for their work to make these revisions because it is a new tax, and it was hard getting information out to the public. She was glad that they were not penalizing people for trying to do the right thing.

A motion was made by Councilor Lewis, seconded by Councilor Rosenthal, that this Ordinance was adopted. The motion carried by the following vote:

Aye: 6 - Council President Peterson, Councilor Lewis, Councilor Nolan, Councilor Rosenthal, Councilor Hwang, and Councilor Simpson

Excused: 1 - Councilor Gonzalez

6. Chief Operating Officer Communication

Andrew Scott, Deputy Chief Operating Officer, provided an update on the following events or items:

• There were no updates.

7. Councilor Communication

Councilors provided updates on the following meetings and events:

Councilor Rosenthal gave an update on the MERC

- meeting. He mentioned Travel Portland's report showed that travel is increasing, and Portland has more positive references in the media.
- Councilor Nolan gave an update on legislative activities. They mentioned a bill that would negatively impact SHS program. The legislature is studying the issue instead of moving forward with the bill.
 Councilor Nolan also thanked staff for their work.
- Councilor Lewis mentioned that the deadlines for First Chamber bill movement have passed. She believed that their priorities are still alive.

8. Adjourn

There being no further business, Council President Peterson adjourned the Metro Council Meeting at 10:58 p.m.

Respectfully submitted,

Jemeshia Taylor, Legislative Assistant

Jemeshia Taylor

ATTACHMENTS TO THE PUBLIC RECORD FOR THE MEETING OF APRIL 6, 2023

No additional materials distributed.

PLEASE NOTE: Official copies of legislation will be available in electronic format via format via Metro Online Records. For assistance, please contact Becky Shoemaker, Metro Records Officer at ext. 1740.

Consideration of the April 11, 2023 Council Meeting Minutes *Consent Agenda*

Metro Council Meeting Thursday, May 18th, 2023

Metro

600 NE Grand Ave.
Portland, OR 97232-2736
oregonmetro.gov



Minutes

Tuesday, April 11, 2023 10:30 AM

Metro Regional Center, Council chamber,
https://www.youtube.com/watch?v=iDiGM3nfEyE
https://zoom.us/j/615079992, or 877-853-5257 (toll free) (Webinar
Cothicifornee)

1. Call to Order and Roll Call

Council President Peterson called the Work Session to order at 10:30am

Present: Councilor Ashton Simpson, Councilor Duncan Hwang, Councilor Gerritt Rosenthal, Councilor Mary Nolan, Deputy Council President Lewis

Excused: Councilor Juan Carlos Gonzales

2. Public Communication

3. Presentations

3.1

Attachments: Resolution No. 23-5321

Staff Report

Auditor Budget Presentation FY2023-24

Council President Peterson introduced COO Marissa Madrigal, Auditor Brian Evans, CFO Brian Kennedy to present on the topic.

Staff pulled up the FY 2023-24 Proposed Budget Powerpoint to present to Council.

Summary of presentation: This budget plan is meant to highlight key investments in certain areas such as; Regional Housing Analysis (\$425,000), SHS technical Assistance, 2024 Urban growth boundary Review Process Support (\$970,000) and the Final Affordable Housing bond Awards to Partner Jurisdictions (\$23 Million)

Investments in local economy (expo futures phase 2 support \$253,000), Support for TV highway 82nd Avenue and southwest corridor projets (\$3.1M) investments in economic development and brownfield revitalization (\$805,000)

environment Investments: Land acquisition to preserve habitat (\$5M), Habitat Restoration (\$3.8M), Capital improvements increasing sustainability (\$1.7M).

Racial Equity Framework: \$330,000 re-imagine policing & security vision and action plan, \$458,000 to fund a cultural and historic recourse program.

Total budget for the years 2023-24 is \$1,700,300,000.

3 audits have been complete, managed 18 reports to the accountability hotline, administered contract for the annual financial hotline, hired three new employees.

Council Discussion:

Councilor Rosenthal asked to clarify if the money Metro Spends/allocate come under materials and Services.

CFO Brian Kennedy explained that it does relate to Materials and Services.

Councilor Nolan asked about the timeline about renewable energy vehicles in Metro's Fleet

Marissa Madrigal explained she does not have a timeline on that.

Councilor Nolan asked about the process of coordinating with auditors with the counties Metro works with.

Auditor Brian Evans explained that it is something they consider quite a bit & they do it quite often.

Councilor Hwang asked why there is 75% more revenue

coming into the venues.

CFO Brian Kennedy explained that it is due to the pandemic recovery process and that this is not pre pandemic numbers.

Councilor Rosenthal asked about a report that system wide is not being communicated to and if the budget will reflect on better outreach communication.

Marissa Madrigal explained that this budget will support and improve communications within the communities, stakeholders and Metros website and that this will be discussed more in a separate presentation

Deputy Council President Lewis asked how the process aligns with the calendar as there is limited time and what would happen if something came up that would need to have a deeper dive.

CFO Brian Kennedy explained that deadlines to make amendments, requires council to take action for approval however there is still time to make improvements for communications.

End of presentation.

3.1.1 Public Hearing on the Presentation of the FY 2023-24 Proposed Budget and Budget Message

A public hearing was given.

4. Other Business

4.1 Solid Waste Fees update

Attachments: Work Session Staff Report

Council President Peterson introduced COO Marissa Madrigal, Marta McGuire, and CFO Brian Kennedy to present on the topic.

Staff pulled up the Solid Waste Fees Update Powerpoint to present to Council

Summary of Presentation:

This presentation is about reducing waste, protecting the environment, making sure people have access to services and reducing the impact of products being used throughout peoples lives.

The presentation goes over the financial policies, revenue requirements, cost of services, and fee design.

The mixed solid waste fee will cost around \$45M.

Council Discussion:

Councilor Nolan asked for a clarification about the \$16M operating loss. She asked if it is a loss from current revenues.

CFO Brian Kennedy explained that it is based on the proposed budget.

Council President Peterson asked for clarification about the terminology "revenue requirement" & explained if there was a legal requirement.

CFO Brian Kennedy explained that it was also part of the proposed

budget, and her clarification was correct.

Councilor Rosenthal asked what the impact of the inflation compared to the 8% is.

CFO Brian Kennedy explained that he did not have the number ready to answer.

Marissa Madrigal asked that there should be a better clarification with more details for the next presentation.

CFO Brian Kennedyagreed with Marissa Madrigal.

Councilor Simpson asked about the proposed budget & wanted clarification about the missing \$1M that was shown in different slides.

CFO Brian Kennedy explained that the different numbers is due to under spending.

Council President Peterson asked Brian Kennedy to use different language when answering the question Councilor Simpson asked.

CFO Brian Kennedy re-worded his answer.

Deputy Council President Lewis asked why Metro would decide before the end of the month when there can be an amendment and have that reflected in the budget.

CFO Brian Kennedy explained that due to under spending there will be more flexibility in the budget and be able to execute on more programs to take advantage of more opportunities.

Marissa Madrigal explained that it would be best to track

and report back about the under spending.

CFO Brian Kennedy continued to go over the rest of the presentation and budget plans.

Presentation Ended:

Marissa Madrigal recommended the Council Members to ask questions & opened Councilor Communications:

Councilor Hwang asked how the fees are significantly lower than the peer cities near Portland and if Metro has data from cities with higher fees related to illegal dumping and what the elasticity of the fees are.

CFO Brian Kennedy explained it is best if Marta answered the questions about peer cities, however he explained that the fees are inelastic and that there is no real data showing what the breaking point of the prices are.

Marta McGuire explained the structures between all the cities are different and that may be why the fees are different however she answered that she does not have a direct answer.

Councilor Hwang asked what the impact would be to regular consumers.

CFO Brian Kennedy explained there would be roughly a \$10 difference in price per year if the garbage went to the Metro waste field.

Deputy Council President explained that there should be a comparison between Portland's fee costs to Salem or another neighboring city. Marta McGuire explained that there will be a pilot testing on bulk waste to determine the best solution to address the problem of waste dumping.

Councilor Nolan explained that what Metro has been doing is not working in relation to waste dumping & explained she prefers a progressive system and option 5 in the PowerPoint is where Metro needs to be. She also expressed desire for different cost containment.

Council President Peterson gave her approval of the 8% and expressed moving forward and explained the first value is the reduction of the waste stream and asked an understanding of what the impact of that would look like and what would be the requirements to lower waste by 10% or more and what is Metros role in getting to that outcome.

Councilor Hwang expressed his interest in Option 1.

5. Legislative Update

Legislative update will be sent via email from Lisa as there is not enough time during the council work session.

6. Chief Operating Officer Communication

Marissa Madrigal provided an update on the following events or items:

 Updates of the texting/phone call scams via Metro cell phone numbers and the service provider blocked the phishing scam numbers. The Oregon zoo lost Dakota the black bear and the team tried to save the bear however he passed away.

7. Councilor Communication

Councilors provided updates on the following meetings and events:

- Councilor Simpson explained the request from the Latino Network to support construction La plaza Esperanza which will cost \$4M.
- Councilor Hwang wanted to recognize the DEI team that tri-met has joined the construction careers pathway program.

8. Adjourn

There being no further business, Council President Peterson adjourned the Metro Work Session at 1:04pm

Respectfully submitted,

Sermad Mohamad

Sermad Mohamad, Legislative Assistant

Consideration of the April 25, 2023 Council Meeting Minutes

Consent Agenda

Metro Council Meeting Thursday, May 18th, 2023

Metro

600 NE Grand Ave.
Portland, OR 97232-2736
oregonmetro.gov



Minutes

Tuesday, April 25, 2023 10:30 AM

Metro Regional Center, Council Chamber

Council work session

This meeting will be held electronically and in person at the Metro Regional Center Council Chamber. You can join the meeting on your computer or other device by using this link: https://www.youtube.com/live/NerNLeRJc-M?feature=share

10:30

Call to Order and Roll Call

Present: Council President Lynn Peterson, Council Deputy Christine Lewis, Councilor Mary Nolan, Councilor Ashton Simpson, Councilor Gerritt Rosenthal, Councilor Duncan Hwang

Excused: Councilor Juan Carlos Gonzales

Parks and Nature bond large scale community visions program pilot: update and next steps

Attachments: Work Session Worksheet.pdf

Council President Lynn Peterson introduced Jon Blasher & MG Devereux

Staff pulled up the Parks and Nature bond large scale community visions program pilot to present to Council.

Summary of Presentation:

The presentation is meant to give an update to council and receive input and guidance from council.

The presentation gave an update on how the \$30M fund will address jobs, nature uplift, housing & transportation. Furthermore, the presentation aimed for requesting funds on Trust for Public Land/OSU - Forest acquisition \$3.5M. OMSI/CRITFC - Waterfront Education Park - \$10M, Albina Vision Trust - Acquisition/Development \$5M.

Council Discussion:

Councilor Rosenthal asked a question however the audio cut off.

COO Marissa Madrigal explained that she does not have more information about the investment being done on Albina however since there is no public partner identified or property in possession, Metro

would need to do more work with them to fund them.

Council President Lynn Peterson explained she would like Metro to invest within Albina Vison Trust.

Councilor Duncan Hwang asked what kind of outreach was done for potential partners and if there were projects that were not ready and how are they identifying equity within the applicants.

MG Devereux explained they had a lot of conversations with potential partners and explained that there were some barriers that did not align with them. He also explained there was a couple projects that did not fulfill requirements. He also explained that the local shared program got the most developed work within equity and community engagement.

Councilor Ashton Simpson expressed how good of a partner Albina Vison Trust has been for Metro and expressed his support for the project.

Councilor Mary Nolan asked where the location for 'Trust for Public Land Project' is located.

MG Devereux explained it is in the Tualatin Mountains.

Councilor Mary Nolan then asked if there is a proposal that would improve a racial equity impact.

MG Devereux explained that more work needs to be done in order to get a better answer.

Councilor Mary Nolan asked what the 'unknown' meant under the Albina Vison Trust chart.

MG Devereux explained that it has to do with the fact that they don't have a capital asset defined.

Councilor Mary Nolan asked if Metro had interest in being a public partner.

Jon Blasher explained that Metro not being a public partner would allow for more funds and flexibility and there might be a possibility however he also explained that Council expressed that they do not want be a public partner. Council Deputy Christine Lewis explained that they are open to more projects from this part of the region.

Council President Lynn Peterson asked COO Marissa Madrigal to explain the risks associated with being a holder of a property.

COO Marissa Madrigal explained that the general risks are contamination on the site, and on going maintenance, then went on to explain she will come back with more specific answers once a specific property is identified.

Councilor Gerritt Rosenthal asked if there was a potential owner for the OMSI Site.

MG Devereux explained that the city of Portland might be a public partner however they have a public agency that is willing to participate.

President Lynn Peterson asked to take this to the next step and come back with more specific answers.

COO Marissa Madrigal asked President Lynn Peterson to clarify what metro wants to do with the Albina Vison Trust.

President Lynn Peterson explained that they just needed more information.

Councilor Mary Nolan asked what the impact would look like from a delay of 6 months to 1 year on Albina Vison Trust would be.

MG Devereux explained they have not had a conversation about that.

End of Presentation:

Presentations

11:15 Housing Department Budget Presentation

Attachments: Staff Report

Councilor President Lynn Peterson introduced Patricia Rojas (she/her),

Staff pulled up the Housing Department Budget Presentation to present to Council.

Summary of Presentation:

This presentation goes over the FY24 Housing Work Plan which consists of building internal capacity, policy development, oversight function, regional programming, integration of ABS, SHS, TCPB directed activities, Program infrastructure, accountability to public, job fairs and conferences, and technical assistance to service providers.

Council Discussion:

Councilor Mary Nolan asked for a better explanation about the \$191M contingency.

Patricia Rojas explained that this will take up to four years and will not happen quickly.

Councilor Mary Nolan asked about the investments in home ownership programs.

Patricia Rojas explained that certain jurisdictions have prioritized that however she explained staff will provide a better follow up about it.

Councilor Gerritt Rosenthal asked if the primary work is to deal with the housing authority and then followed up with a second question asking if there is a specific lead standard to apply to the housing that Metro subsidized.

Liam Frost explained that the analysis will be part of the work to develop policy and provide recommendations.

Council Deputy Christine Lewis asked what the capacity is for the budget long term is then followed up with a second question, who on the staff can work with the counties and cities.

Liam Frost answered the second question that they are very limited to work with the cities as they work more with the counties to build out the infrastructure.

Patricia Rojas answered the first question and explained it will require

additional general funds and a broader planning need as they do not have that yet.

End of Presentation:

12:15

P'5 Budget Presentation

Attachments: Staff Report

Councilor President Lynn Peterson introduced Robyn Williams

Staff pulled up the P'5 Budget Presentation to present to Council.

Summary of Presentation:

The presentation goes over the budget overview, equity metrics, budget modifications, investments in target areas & then feedback from council. The budget includes rebuilding parts of the theaters, adding more security and building better community equity.

Council Discussion:

Councilor Gerritt Rosenthal asked Ruby White if there is anything in the budget that will stimulate coordination for diverse arts within the system.

Ruby White explained that it is something they will look more into but she also went on to explain that there is room for it & they do work with the community but it will just take more time to start.

Councilor Duncan Hwang asked where P5 see's themselves in the arts ecosystem within the under-representative communities.

Ruby White explained that she see's P5 as a "firestone" and explained she is trying to get more community guidance on how to better help the under-represented people to commute better to the city and experience the theaters.

Councilor Ashton Simpson asked how to get local shows to the underrepresented people.

Ruby White explained that is part of the community art program that will provide help with that. She went on to explain she needs more resources to gain more access to these spaces.

Deputy Council Christine Lewis asked for Robyn Williams to speak more about the P5 foundation budget.

Robyn Williams explained that the money that came from the naming rights of the building will be able to fund the education program for at least 1 to 2 years but they are struggling with fund raising.

Council Deputy Christen Lewis explained that she will have a follow up with Robyn Williams.

End of council Discussion:

1:15 Chief Operating Officer Communication

Will be deferred to Thursday council meeting.

1:20 Councilor Communication

Will be deferred to Thursday council meeting.

Adjourn

There being no further business, Deputy Council President Lewis adjourned the Metro Council Meeting at 1:01pm

Respectfully submitted,

Sermad Mohamad

Consideration of the April 27, 2023 Council Meeting Minutes

Consent Agenda

Metro Council Meeting Thursday, May 18th, 2023

Metro

600 NE Grand Ave.
Portland, OR 97232-2736
oregonmetro.gov



Minutes

Thursday, April 27, 2023 2:00 PM

Metro Regional Center, Council chamber,
https://www.youtube.com/live/EP_5iwl-1UA?feature=share,
https://zoom.us/j/615079992 Webinar ID: 615 079 992

This meeting will be held electronically and in person at the Metro Regional Center Council Chamber. You can join the meeting on your computer or other device by using this link: https://www.youtube.com/live/EP_5iwl-1UA?feature=share

1. Call to Order and Roll Call

Council President Lynn Peterson called the Metro Council Meeting to order 2:00pm

Present: Council President Lynn Peterson, Councilor Christine Lewis, Councilor Mary Nolan, Councilor Gerritt Rosenthal Councilor Duncan Hwang

Excused: Councilor Juan Carlos Gonzalez, Councilor Ashton Simpson

.

Present: 6 - Council President Lynn Peterson, Councilor Christine Lewis,
Councilor Mary Nolan, Councilor Gerritt Rosenthal, Council
President Duncan Hwang, and Council President Ashton
Simpson

Excused: 1 - Councilor Juan Carlos Gonzalez

2. Public Communication

Council President Lynn Peterson opened the meeting to members of the public wanting to testify on a non-agenda items.

There were two members of the public that testified:

 Steve Baker, Wilsonville: Spoke about his companies view about how Metro Solid Waste Fees/funds should used.

Mike Lightner, Sherwood: Mike expressed his concerns about Solid Waste Fees & the need to increase transparency about how the fees/funds are being used. Mike also expressed his thoughts on how Metro should move forward implementing the fees.

3. Consent Agenda

3.1 For the Purpose of Appointing Public Engagement Review Committee (PERC) Members (consent)

Attachments: Resolution No. 23-5326

Staff Report

Attachment 1

Attachment 2

Council President Lynn Peterson called for a motion to approve the Consent Agenda.

First: Councilor Christine Lewis Second: Councilor Mary

Nolan

Passed unanimously

A motion was made by Councilor Lewis, seconded by Councilor Nolan, that this item be approved. The motion passed by the following vote:

Aye: 6 - Council President Peterson, Councilor Lewis, Councilor Nolan, Councilor Rosenthal, Hwang, and Simpson

Excused: 1 - Councilor Gonzalez

3.2 For the Purpose of Appointing Audit Committee Members (consent)

Attachments: Resolution

Exhibit A
Staff report

Council President Lynn Peterson called for a motion to

approve the Consent Agenda.

First: Councilor Christine Lewis Second: Councilor Mary

Nolan

Passed unanimously

3.3 For the Purpose of Appointing Members for the Committee on Racial Equity (CORE) (consent)

Attachments: Resolution No. 23-5328.pdf

Exhibit A to Resolution No 23-5328.pdf

Staff Report.pdf

Council President Lynn Peterson called for a motion to

approve the Consent Agenda.

First: Councilor Christine Lewis Second: Councilor Mary

Nolan

Passed unanimously

A motion was made by Councilor Lewis, seconded by Councilor Nolan, that this item be approved. The motion passed by the following vote:

Aye: 6 - Council President Peterson, Councilor Lewis, Councilor Nolan, Councilor Rosenthal, Hwang, and Simpson

Excused: 1 - Councilor Gonzalez

3.4 For the Purpose of Re-Appointing Eight Members to the Tri-County Planning Body (consent)

Attachments: <u>Staff Report</u>

Exhibit A

Resolution 23-5329

Council President Lynn Peterson called for a motion to approve the Consent Agenda.

First: Councilor Christine Lewis Second: Councilor Mary

Nolan

Passed unanimously

A motion was made by Councilor Lewis, seconded by Councilor Nolan, that this item be approved. The motion passed by the following vote:

Aye: 6 - Council President Peterson, Councilor Lewis, Councilor Nolan, Councilor Rosenthal, Hwang, and Simpson

Excused: 1 - Councilor Gonzalez

4. Resolutions

4.1 Resolution No. 23-5320 For the purpose of adopting solid waste fees at the metro transfer stations and the regional system fee for FY 2023-24

Attachments: Resolution No. 23-5320

Exhibit A to Resolution No. 23-5320

Staff Report

Attachment 1 to Staff Report

Attachment 2 to Staff Report

Attachment 3 to Staff Report

Attachment 4 to Staff Report

Council President Lynn Peterson introduced Chief Financial Officer Brian Kennedy & Financial Planning Director Cinnamon Williams to present on Resolution 23-5320 on the Solid Waste Fees

Staff pulled up the Solid Waste Fees Update Presentation to present to Council.

Presentation Summary:

The presentation went over the Solid Waste Fees & how they are implemented. The presentation also went over the staff recommendations.

Council Discussion:

Councilor Nolan expressed her priorities to sticking to the 8% increase cap for each year and move to a cost of service model

Marissa Madrigal explained option 4b more in depth.

Councilor Nolan asked Brian Kennedy what the total balance in the reserve is

Cinnamon Williams came into the conversation and answered that there is \$39 Million in total.

Councilor Hwang expressed that as costs have gone up, he does not know how private transfer stations will be able to match Metros rates and wants a cost recovery model & expressed that he is willing to go up to 11% increase.

Council Deputy Lewis explained going past 8% would not be her best option but she is open to go past it with more communication about it.

Councilor Rosenthal asked if it costs \$4.5 Million to maintain the services and If it is coming out of the reserves, then he asked in what ways inflation effected the tipping and service fees.

Brian Kennedy explained he does not have a direct answer about the exact cost but answered it is between \$3-5 million. He then explained there are different factors effecting the fee's such as contracts.

Council President Peterson asked Councilor Rosenthal on his thoughts about staying at 8%

Councilor Rosenthal explained he prefers to stay at 8% but is willing to go above.

Marissa Madrigal explained the regional system fee funds are compliance, regulation and policy making.

Council President Peterson expressed that they need to get feedback from stakeholders then explained she would be willing to increase past 8% but not much and she did not want to cut any funding. Councilor Nolan explained she does not want to go past 8% & expressed her objection of going over.

Marissa Madrigal then summarized the council discussion for clarification.

Brian Kennedy explained that the range model would not need to be approved by a third party.

President Council Peterson asked how long they must speak with partners.

Marissa Madrigal explained she will alert her peers after the meeting.

Brian Kennedy explained that getting a fair package would require staff reductions.

President Peterson explained they need at least 2 weeks to have the appropriate conversations and hold another conversation about this in 2-3 weeks.

Marissa Madrigal explained she is trying to figure out the challenge of pushing the conversation to 3 weeks.

Council President Peterson explained it would be best to hold this until the next meeting.

Marissa Madrigal explained that if they can communicate the range to the cities, they can put a place holder at 8-11%

Councilor Rosenthal explained it is a low multiplier on a city and it is a small impact. Brian Kennedy explained Metro's fees around the garbage service and a small impact would occur.

Councilor Rosenthal asked what would happen if Metro took money from the reserve to cover costs if it would impact the rate adjustment and hard it is to estimate.

Brian Kennedy explained that the recommendation would be not to do that as it is not the best decision.

Council President explained they need more conversation.

Councilor Nolan expressed that staff needs to be more creative to get more funding from the program

End of discussion.

This item was tabled.

5. Presentations

5.1 Parks and Nature Department Budget Presentation

Attachments: Staff Report

Council President Lynn Peterson introduced Jon Blasher to present on Parks & Nature Budget

Staff pulled up the Parks & Department FY 2023-24 Proposed Budget Presentation to present to Council.

Presentation Summary:

The presentation focused on Budget overview, equity metrics, budget modifications, investment in target areas.

Council Discussion:

Council Deputy Lewis asked where the staff is with capacity.

Jon Blasher explained they have limited capacity.

Councilor Hwang asked how the department is able to support roles such as archeologist & why a full time employee and not a partnership with a company.

Jon Blasher explained they have been in contact with the city of Salem about what having a partner would look like but explained they have multiple contracts with archeologists to have someone on site however they will look at opportunities to look at other options.

Councilor Rosenthal asked if Metro has the capacity to have schematic mapping of tree canopy desserts.

Jon Blaser explained he will have to come back to that answer.

Councilor Rosenthal asked how much money is left in the bond that has not been committed.

Jon Blasher answered \$62 million and \$104,000 being moved through.

Council President Peterson asked a question related to the acceleration of the bond measure for what measures have been placed to move it forward

Jon Blasher explained they have been looking at opportunities to go forward and they have been doing more outreach.

End of Council Discussion.

6. Chief Operating Officer Communication

Marissa Madrigal provided an update on the following events or items:

 Data recourse center Julie & Christine were the keynote speakers in Palm Springs, California and shared the GIS story.

7. Councilor Communication

Councilors provided updates on the following meetings and events:

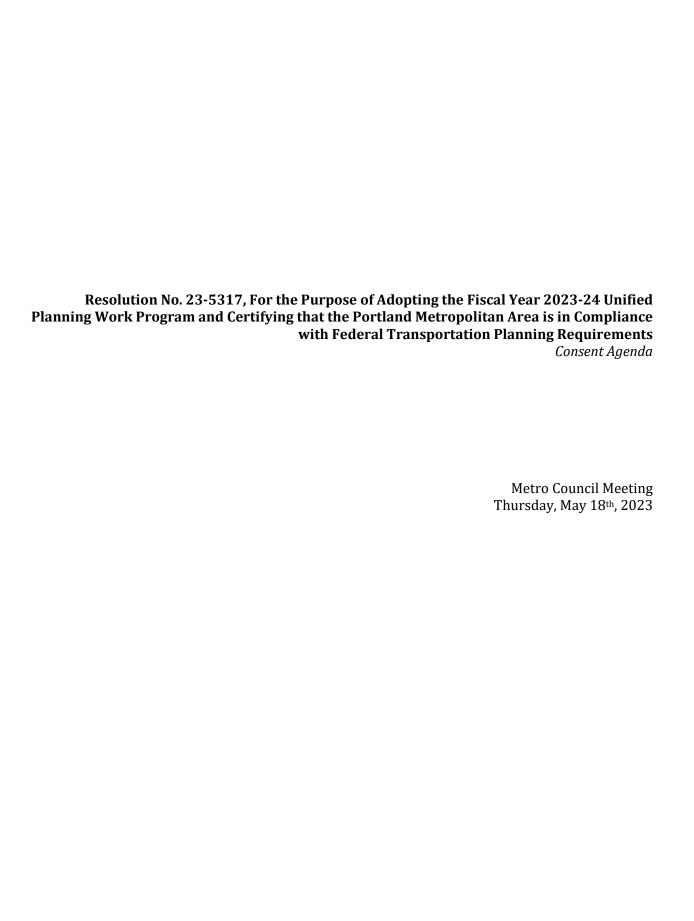
- Councilor Hwang gave an update on the Mpac
 Meeting and explained he had great conversations with partners.
- Councilor Lewis gave an update on the supportive housing committee.
- Councilor Rosenthal gave an update on the Natural areas over-site committee & gave an update on the road show he has been doing with his policy advisor Eduardo & the up coming cities they will visit.
- · Council President Peterson gave an update on her trip to Washington DC.

.

8. Adjourn

There being no further business, Council President Lynn Peterson adjourned the Metro Council Meeting at 3:53 p.m. Respectfully submitted,

Sermad Mohamad, Legislative Assistant



BEFORE THE METRO COUNCIL

FOR THE PURPOSE OF ADOPTING THE)	RESOLUTION NO. 23-5317
FISCAL YEAR 2023-24 UNIFIED PLANNING)	Introduced by Chief Operating Officer
WORK PROGRAM AND CERTIFYING THAT)	Marissa Madrigal with the concurrence
THE PORTLAND METROPOLITAN AREA IS IN)	of Council President Lynn Peterson
COMPLIANCE WITH FEDERAL)	
TRANSPORTATION PLANNING REQUIREMENTS)	

WHEREAS, the Unified Planning Work Program (UPWP) update as shown in Exhibit A describes all federally-funded transportation planning activities for the Portland-Vancouver metropolitan area for the Fiscal Year (FY) 2023-24; and

WHEREAS, the UPWP is developed in consultation with federal and state agencies, local governments, and transit operators; and

WHEREAS, the FY 2023-24 UPWP indicates federal funding sources for transportation planning activities carried out by Metro, Southwest Washington Regional Transportation Council, Clackamas County and its cities, Multnomah County and its cities, Washington County and its cities, TriMet, South Metro Area Regional Transit, the Port of Portland, and the Oregon Department of Transportation; and

WHEREAS, Metro Council approval of the FY 2023-24 UPWP is required to receive federal transportation planning funds; and

WHEREAS, the FY 2023-24 UPWP is consistent with the continuing, cooperative, and comprehensive planning process and has been reviewed through formal consultation with state and federal partners; and

WHEREAS, the FY 2023-24 UPWP is consistent with the proposed Metro Budget submitted to the Metro Council; and

WHEREAS, on April 7, 2023, TPAC recommended approval of the FY 2023-24 UPWP and forwarded their recommended action to JPACT; and

WHEREAS, on May 18, 2023, JPACT recommended approval of the FY 2023-24 UPWP; and

WHEREAS, the federal self-certification findings in Exhibit B demonstrate Metro's compliance with federal planning regulations as required to receive federal transportation planning funds; now therefore

BE IT RESOLVED that:

- 1. The Metro Council adopts JPACT's May 18, 2023 recommendation to adopt the FY 2023-24 UPWP.
- 2. The Metro Council finds that the FY 2023-24 UPWP is consistent with the continuing, cooperative, and comprehensive planning process.
- 3. The Metro Council authorizes Metro's Chief Operating Officer to apply for, accept, and execute grants and agreements specified in the UPWP and to submit the final UPWP and self-

certification findings to the Oregon Department of Transportation (ODOT), Federal Highway Administration (FHWA) and Federal Transit Administration (FTA).

ADOPTED by the Metro Council this 18th	day of May 2023.
	Lynn Peterson, Council President
	Juan Carlos Gonzalez, Chair of JPACT
Approved as to Form:	
Carrie MacLaren, Metro Attorney	_



DISCUSSION DRAFT

2023-2024 Unified Planning Work Program

Transportation planning in the Portland/Vancouvermetropolitan area

Metro respects civil rights

Metro fully complies with Title VI of the Civil Rights Act of 1964 that requires that no person be excluded from the participation in, be denied the benefits of, or be otherwise subjected to discrimination on the basis of race, color or national origin under any program or activity for which Metro receives federal financial assistance.

Metro fully complies with Title II of the Americans with Disabilities Act and Section 504 of the Rehabilitation Act that requires that no otherwise qualified individual with a disability be excluded from the participation in, be denied the benefits of, or be subjected to discrimination solely by reason of their disability under any program or activity for which Metro receives federal financial assistance.

If any person believes they have been discriminated against regarding the receipt of benefits or services because of race, color, national origin, sex, age or disability, they have the right to file a complaint with Metro. For information on Metro's civil rights program, or to obtain a discrimination complaint form, visit oregonmetro.gov/civilrights or call 503-797-1536.

Metro provides services or accommodations upon request to persons with disabilities and people who need an interpreter at public meetings. If you need a sign language interpreter, communication aid or language assistance, call 503-797-1700 or TDD/TTY 503-797-1804 (8 a.m. to 5 p.m. weekdays) 5 business days before the meeting. All Metro meetings are wheelchair accessible. For up-to-date public transportation information, visit TriMet's website at trimet.org.

Metro is the federally mandated metropolitan planning organization designated by the governor to develop an overall transportation plan and to allocate federal funds for the region.

The Joint Policy Advisory Committee on Transportation (JPACT) is a 17-member committee that provides a forum for elected officials and representatives of agencies involved in transportation to evaluate transportation needs in the region and to make recommendations to the Metro Council. The established decision-making process strives for a well-balanced regional transportation system and involves local elected officials directly in decisions that help the Metro Council develop regional transportation policies, including allocating transportation funds. JPACT serves as the MPO board for the region in a unique partnership that requires joint action with the Metro Council on all MPO decisions.

Unified Planning Work Program website: oregonmetro.gov/unified-planning-work-program

The preparation of this strategy was financed in part by the U.S. Department of Transportation, Federal Highway Administration and Federal Transit Administration. The opinions, findings and conclusions expressed in this strategy are not necessarily those of the U.S. Department of Transportation, Federal Highway Administration and Federal Transit Administration.

TABLE OF CONTENTS

Portland Metropolitan Area Unified Work Planning Work Program (UPWP) Overview	3
Amending the UPWP	7
Federal Requirements for Transportation Planning	8
Metro Overview	14
Metropolitan Planning Area Boundaries Map	15
Regional Policy Framework	16
Metro Governance and Committees	
Planning Priorities in the Greater Portland Region	20
Glossary of Resource Funding Types	
METRO-LED REGIONWIDE PLANNING	
Transportation Planning	25
Climate Smart Implementation	
Regional Transportation Plan Update (2023)	
Metropolitan Transportation Improvement Program (MTIP)	
Air Quality Program	
Regional Transit Program	
Regional Freight Program	
Complete Streets Program	
Regional Travel Options (RTO) Program	
Safe Routes to School Program	
Transportation System Management & Operations (TSMO) – Regional Mobility Program	
Transportation System Management & Operations (TSMO) Program Plus	
Better Bus Program	
Connecting First and Last Mile - Accessing Mobility through Transit Study	
Safe Streets & Roads for All (SS4A)	
Economic Value Atlas (EVA) Implementation	
Regional Emergency Transportation Routes	
Regional Emergency Transportation Routes	, JC
METRO-LED CORRIDOR / AREA PLANNING	
Investment Areas (Corridor Refinement and Project Development)	63
Southwest Corridor Transit Project	65
Columbia Connects	67
TV Highway Transit and Development Project	69
82 nd Avenue Transit Project	71
METRO ADMINISTRATION & SUPPORT	
MPO Management and Services	75
Civil Rights and Environmental Justice	
Data Management and Visualization	
Land Use and Socio-Economic Modeling Program	
Travel Model Program	
Oregon Household Travel and Activity Survey Program	
Technical Assistance Program	

STATE-LED TRANSPORTATION PLANNING OF REGIONAL SIGNIFICANCE

ODOT Development Review91		
ODOT Transportation and Growth Management92		
ODOT Region 1 Active Transportation Strategy93		
ODOT Region 1 Systems Analysis and Technical Assistance		
ODOT Region 1 Planning for Operations95		
ODOT I-5 Boone Bridge Seismic Enhancement and Interchange Improvement Project 96		
Clackamas Connections Integrated Corridor Management		
Westside Multimodal Improvements Study		
LOCALLY-LED TRANSPORTATION PLANNING OF REGIONAL SIGNIFICANCE		
Clackamas County Sunrise Gateway Corridor Community Visioning Project103		
TriMet Comprehensive Service Planning105		
TriMet Eastside Park & Ride Transit Oriented Development (TOD) Planning106		
City of Portland Transit and Equitable Development Assessment108		
Hillsboro Oak and Baseline Adams Avenue – SE 10 th Avenue		
Council Creek Regional Trail111 Interstate 5 Rose Quarter Reconnecting Communities Grant113		
interstate 5 Nose Quarter Neconnecting communities Grant		
TABLES		
Table 1. Role of Metro's Federal, State and Regional Planning Documents6		
Table 2 Status of Metro's Federally Required Planning Documents13		
APPENDICES		
Fiscal Year 2023-24 Unified Planning Work Program Funding Summary 117		
2023 Metro Transportation Management Area (TMA) Certification Review Table119		
To be added		
2023-24 Unified Planning Work Program Resolution Adopted by Metro Council		
Southwest Regional Transportation Council Unified Planning Work Program		



Unified Planning Work Program (UPWP) overview

PORTLAND METROPOLITAN AREA UNIFIED PLANNING WORK PROGRAM (UPWP) OVERVIEW

Introduction

The Unified Planning Work Program (UPWP) is developed annually, and documents metropolitan transportation planning activities performed with federal transportation funds and other planning activities that are regionally significant. The UPWP is developed by Metropolitan Planning Organizations (MPOs) in cooperation with Federal and State agencies, local governments and transit operators.

This UPWP documents the metropolitan planning requirements, planning priorities facing the Portland metropolitan area and transportation planning activities and related tasks to be accomplished during Fiscal Year 2023-2024 (from July 1, 2023 to June 30, 2024).

Metro is the metropolitan planning organization (MPO) designated by Congress and the State of Oregon, for the Oregon portion of the Portland/Vancouver urbanized area, covering 24 cities and three counties. It is Metro's responsibility to meet federal laws and regulations, the Oregon Transportation Planning Rule (which implements Statewide Planning Goal 12), and the Metro Charter for this MPO area. In combination, these requirements call for development of a multi- modal transportation system plan that is integrated with the region's land use plans, and meets Federal and state planning requirements.

The UPWP is developed by Metro, as the MPO for the Portland metropolitan area. It is a federally required document that serves as a tool for coordinating federally - funded transportation planning activities to be conducted over the course of each fiscal year, beginning on July 1. Included in the UPWP are detailed descriptions of the transportation planning projects and programs, listings of draft activities for each project, and a summary of the amount and source of state and federal funds to be used for planning activities. Estimated costs for project staff include budget salary and benefits as well as overhead costs for project administrative and technical support.

Transportation planning and project development activities

Metro, as the greater Portland area MPO, administers funds to both plan and develop projects for the region's transportation system. Transportation planning activities are coordinated and administered through the Unified Planning Work Program (UPWP). Project development is coordinated and administered through the Metropolitan Transportation Improvement Program (MTIP).

Following is a description and guidance of what activities will be defined as transportation planning activities to be included in the UPWP and activities that will be defined as

transportation project development activities and included in the MTIP.¹ The descriptions are consistent with the Oregon planning process and definitions.

Agencies using federal transportation funds or working on regionally significant planning and/or project development activities, should coordinate with Metro on their description of work activities and budgets for how to include a description of those activities in the appropriate UPWP or TIP process and documents.

Transportation planning activities to be administered or tracked through the UPWP process

Work activities that are intended to define or develop the need, function, mode and/or general location of one or more regional or state transportation facilities is planning work and administered through the UPWP process. A state agency may declare an activity as planning if that activity does not include tasks defined as project development.

Examples of UPWP type of planning activities include: transportation systems planning, corridor or area planning, Alternatives Analysis, Type, Size and Location (TSL) studies, and facilities planning.

UPWP Definitions

"System Planning" occurs at the regional, community or corridor scale and involves a comprehensive analysis of the transportation system to identify long-term needs and proposed project solutions that are formally adopted in a transportation system plan, corridor plan, or facility plan.

"Project Planning" occurs when a transportation project from an adopted plan (e.g. system, corridor, etc.) is further developed for environmental clearance and design. Often referred to as scoping, project planning can include:

- Problem identification
- Project purpose and need
- Geometric concepts (such as more detailed alignment alternatives)
- Environmental clearance analysis
- Agency coordination
- Local public engagement strategy

"Transportation Needs" means estimates of the movement of people and goods consistent with acknowledged comprehensive plan and the requirements of the state transportation planning rule. Needs are typically based on projections of future travel demand resulting from a

¹ If federal transportation funds are used for a transportation planning activity, in addition to its UPWP project entry, those funds will have an entry in the MTIP for the purpose of tracking the obligation of those funds only. The coordination and administration of the planning work will be completed within the UPWP process.

continuation of current trends as modified by policy objectives, including those expressed in Oregon Planning Goal 12 and the State Transportation Planning rule, especially those for avoiding principal reliance on any one mode of transportation.

"Transportation Needs, Local" means needs for movement of people and goods within communities and portions of counties and the need to provide access to local destinations.

"Transportation Needs, Regional" means needs for movement of people and goods between and through communities and accessibility to regional destinations within a metropolitan area, county or associated group of counties.

"Transportation Needs, State" means needs for movement of people and goods between and through regions of the state and between the state and other states.

"Function" means the travel function (e.g. principle arterial or regional bikeway) of a particular facility for each mode of transportation as defined in a Transportation System Plan by its functional classification.

"Mode" means a specific form of travel, defined in the Regional Transportation Plan (RTP) as motor vehicle, freight, public transit, bicycle and pedestrian modes.

"General location" is a generalized alignment for a needed transportation project that includes specific termini and an approximate route between the termini.

Transportation project development and/or preliminary engineering activities to be administered or tracked through the Transportation Improvement Program process

Transportation project development work occurs on a specific project or a small bundle of aligned and/or similar projects. Transportation project development activities implement a project that emerges from a local transportation system plan (TSP), corridor plan, or facility plan by determining the precise location, alignment, and preliminary design of improvements based on site-specific engineering and environmental studies. Project development addresses how a transportation facility or improvement authorized in a TSP, corridor plan, or facility plan is designed and constructed. This may require a land use decision under Oregon's statewide planning program. See Table 1 for a description of how Metro's various Federal, State, Regional and local planning documents interrelate.

MPO staff will work with agency staff when determining whether work activities to define the location of a facility is more about determining a general location (planning activity) or precise location (project development activity).

For large transit or throughway projects, this work typically begins when the project is ready to enter its Final Environmental Impact Statement and Engineering phase.

Table 1. Role of Metro's Federal, State and Regional Planning Documents

Regional Transportation Plan (RTP)	Serves as both our Metropolitan Transportation Plan for federal purposes and our Regional Transportation System Plan (TSP) for Oregon statewide planning purposes. Establishes regional policy, performance measures and targets and a rolling 20-year system of transportation investments for the region. Updated every five years. Local cities and counties are also required by the State to complete their own TSP which, must be consistent with the RTP. The local TSPs and the RTP have an iterative relationship – both influence and inform each other.
Regional Transportation Functional Plan (RTFP)	Establishes transportation planning requirements for cities and counties in the Metro region that build upon state and federal requirements. Updated periodically, usually in tandem with an RTP update.
Metropolitan Transportation Improvement Program (MTIP)	Four-year program of regionally significant transportation investments in the Metro region. Updated every three years and amended monthly.
Unified Planning Work Program (UPWP)	Annual program of federally funded transportation planning activities in the Metro region (including ODOT planning projects). Includes Metro's annual self-certification with federal planning requirements.

Organization of UPWP

The UPWP is organized into three sections: the UPWP Overview, a listing of planning activities by category, and other planning related information including the UPWP for the Southwest Washington Regional Transportation Council.

Planning activities for the Portland metropolitan area are listed in the UPWP by categories to reflect:

- Metro led regionwide planning
- Metro led Corridor/area planning
- Metro Administrative and support

- State led transportation planning of regional significance, and
- Locally led planning of regional significance

Development of UPWP

When developing the annual UPWP, Metro follows protocols established by ODOT in cooperation with the United States Department of Transportation in 2016. These protocols govern the general timeline for initiating the UPWP process, consultation with state and federal agencies and adoption by the Joint Policy Advisory Committee on Transportation (JPACT) and the Metro Council.

The UPWP is developed by Metro with input from local governments, Tri-County Metropolitan Transportation District (TriMet), South Metro Area Rapid Transit (SMART), Oregon Department of Transportation (ODOT), Federal Highway Administration (FHWA) and Federal Transit Administration (FTA). Additionally, Metro must undergo a process known as self-certification to demonstrate that the Portland metropolitan region's planning process is being conducted in accordance with all applicable federal transportation planning requirements. Self-certification is conducted in conjunction with the adoption of the MTIP.

This UPWP includes the transportation planning activities of Metro and other area governments using Federal funds for transportation planning activities for the fiscal year of July 1, 2023 through June 30, 2024. During the consultation, public review and adoption process for the 2023-2024 UPWP, draft versions of the document were made available to the public through Metro's website and distributed to Metro's advisory committees and the Metro Council.

Amending the UPWP

The UPWP is a living document and must be amended periodically to reflect significant changes in project scope or budget of planning activities (as defined in the previous section of the UPWP) to ensure continued, effective coordination among our federally funded planning activities. This section describes the management process for amending the UPWP, identifying project changes that require an amendment to the UPWP, and which of these amendments can be accomplished as administrative actions by staff versus legislative action by JPACT and the Metro Council.

Legislative amendments (including a staff report and resolution) to the UPWP are required when any of the following occur:

- A new planning study or project is identified and is scheduled to begin within the current fiscal year
- There is a \$500,000 or more increase in the total cost of an existing UPWP project. This does not cover carryover funds for a project/program extending multiple fiscal years that is determined upon fiscal year closeout.

Legislative amendments must be submitted by the end of the 2nd quarter of the fiscal year for the current UPWP.

Administrative amendments to the UPWP can occur for the following:

- Changes to total UPWP project costs that do not exceed the thresholds for legislative amendments above.
- Revisions to a UPWP narrative's scope of work
- Addition of carryover funds from previous fiscal year once closeout has been completed to projects or programs that extend into multiple fiscal years.

Administrative amendments can be submitted at any time during the fiscal year for the current UPWP.

Federal Requirements for Transportation Planning

The \$1.2 trillion Infrastructure Investment and Jobs Act (IIJA), approved in 2021, includes \$550 billion for new programs and \$650 billion for the continuation of core programs, which have been previously authorized under the Fixing America's Surface Transportation (FAST) Act and other authorizations. This approval represents a significant amount of new funding and programs and largely protects the priorities of the Biden administration through and beyond his initial term of office (the transportation funding incorporated in this bill extends through federal FY 2026). While the bill covers a 10-year period, much of the funding is spread over five years.

Regulations implementing IIJA require state Departments of Transportations and Metropolitan Planning Organizations to establish performance measures and set performance targets for each of the seven national goal areas to provide a means to ensure efficient investment of federal transportation funds, increase accountability and transparency, and improve investment decision-making. The national goal areas are:

- Safety
- Infrastructure condition
- Congestion reduction
- System reliability
- Freight movement and economic vitality
- Environmental sustainability
- Reduce project delivery delays

IIJA greatly expands the amount of federal funding that will be allocated to states and metropolitan areas, and this increase in funding is accompanied by new federal guidance on outcomes that will eventually be promulgated in federal regulations. These new regulations are expected to address climate change, resiliency, safety, and other concerns broadly identified in the legislation. The new regulations are expected in the next 2-3 years and will be incorporated into Metro's planning processes as part of future updates to the RTP and MTIP.

A. Planning Emphasis Areas (PEAs)

The USDOT encourages MPOs to incorporate planning emphasis areas (PEAs) into the metropolitan transportation planning process.

https://www.transit.dot.gov/regulations-and-programs/transportation-planning/2021-planning-emphasis-areas. The following is an excerpt from the new PEAs:

Tackling the Climate Crisis – Transition to a Clean Energy, Resilient Future: Ensure that transportation plans and infrastructure investments help achieve the national greenhouse gas reduction goals of 50-52 percent below 2005 levels by 2030, and net-zero emissions by 2050, and increase resilience to extreme weather events and other disasters resulting from the increasing effects of climate change. Use the transportation planning process to accelerate the transition toward electric and other alternative fueled vehicles, plan for a sustainable infrastructure system that works for all users, and undertake actions to prepare for and adapt to the impacts of climate change.

Equity and Justice in Transportation Planning: Advance racial equity and support for underserved and disadvantaged communities. This will help ensure public involvement in the planning process and that plans and strategies reflect various perspectives, concerns, and priorities from impacted areas. Encourage the use of strategies that: (1) improve infrastructure for non-motorized travel, public transportation access, and increased public transportation service in underserved communities; (2) plan for the safety of all road users, particularly those on arterials, through infrastructure improvements and advanced speed management; (3) reduce single-occupancy vehicle travel and associated air pollution in communities near high-volume corridors; (4) offer reduced public transportation fares as appropriate; (5) target demand-response service towards communities with higher concentrations of older adults and those with poor access to essential services; and (6) consider equitable and sustainable practices while developing transit-oriented development including affordable housing strategies and consideration of environmental justice populations.

Executive Order 13985 (Advancing Racial Equity and Support for Underserved Communities) defines the term "equity" as the consistent and systematic fair, just, and impartial treatment of all individuals, including individuals who belong to underserved communities that have been denied such treatment, such as Black, Latino, and Indigenous and Native American persons, Asian Americans and Pacific Islanders and other persons of color; members of religious minorities; lesbian, gay, bisexual, transgender, and queer (LGBTQ+) persons; persons with disabilities; persons who live in rural areas; and persons otherwise adversely affected by persistent poverty or inequality. The term "underserved communities" refers to populations sharing a particular characteristic, as well as geographic communities, that have been systematically denied a full opportunity to participate in aspects of economic, social, and civic life, as exemplified by the list in the preceding definition of "equity." In addition, Executive Order 14008 and M-21-28 provides a whole-of-government approach to advancing environmental justice by stating that 40 percent of Federal investments flow to disadvantaged communities.

Complete Streets: Review current policies, rules, and procedures to determine their impact on safety for all road users. This effort should work to include provisions for safety in future transportation infrastructure, particularly those outside automobiles. A complete street is safe, and feels safe, for everyone using the street. FHWA and FTA seek to help Federal aid recipients

plan, develop, and operate streets and networks that prioritize safety, comfort, and access to destinations for people who use the street network, including pedestrians, bicyclists, transit riders, micro-mobility users, freight delivery services, and motorists.

The goal is to provide an equitable and safe transportation network for travelers of all ages and abilities, including those from marginalized communities facing historic disinvestment. This vision is not achieved through a one-size-fits-all solution — each complete street is unique and developed to best serve its community context and its primary role in the network. Per the National Highway Traffic Safety Administration's 2019 data, 62 percent of the motor vehicle crashes that resulted in pedestrian fatalities took place on arterials. Arterials tend to be designed for vehicle movement rather than mobility for non-motorized users and often lack convenient and safe crossing opportunities. They can function as barriers to a safe travel network for road users outside of vehicles.

To be considered complete, these roads should include safe pedestrian facilities, safe transit stops (if present), and safe crossing opportunities on an interval necessary for accessing destinations. A safe and complete network for bicycles can also be achieved through a safe and comfortable bicycle facility located on the roadway, adjacent to the road, or on a nearby parallel corridor. Prioritize safety improvements and speed management on arterials that are essential to creating complete travel networks for those without access to single-occupancy vehicles.

Public Involvement: Early, effective, and continuous public involvement brings diverse viewpoints into the decision-making process. Increase meaningful public involvement in transportation planning by integrating Virtual Public Involvement (VPI) tools into the overall public involvement approach while ensuring continued public participation by individuals without access to computers and mobile devices. The use of VPI broadens the reach of information to the public and makes participation more convenient and affordable to greater numbers of people. Virtual tools provide increased transparency and access to transportation planning activities and decision-making processes. Many virtual tools also provide information in visual and interactive formats that enhance public and stakeholder understanding of proposed plans, programs, and projects. Increasing participation earlier in the process can reduce project delays and lower staff time and costs.

Strategic Highway Network (STRAHNET)/U.S. Department of Defense (DOD) Coordination:

Coordinate with representatives from DOD in the transportation planning and project programming process on infrastructure and connectivity needs for STRAHNET routes and other public roads that connect to DOD facilities. According to the Declaration of Policy in 23 U.S.C. 101(b)(1), it is in the national interest to accelerate construction of the Federal-aid highway system, including the Dwight D. Eisenhower National System of Interstate and Defense Highways, because many of the highways (or portions of the highways) are inadequate to meet the needs of national and civil defense. The DOD's facilities include military bases, ports, and depots.

The road networks that provide access and connections to these facilities are essential to national security. The <u>64,200-mile STRAHNET system</u> consists of public highways that provide access, continuity, and emergency transportation of personnel and equipment in times of peace and war. It includes the entire 48,482 miles of the Dwight D. Eisenhower National System of Interstate and Defense Highways and 14,000 miles of other non-Interstate public highways on the National Highway System. The STRAHNET also contains approximately 1,800 miles of connector routes linking more than 200 military installations and ports to the primary highway system. The DOD's facilities are also often major employers in a region, generating substantial volumes of commuter and freight traffic on the transportation network and around entry points to the military facilities.

Federal Land Management Agency (FLMA) Coordination: Coordinate with FLMAs in the transportation planning and project programming process on infrastructure and connectivity needs related to access routes and other public roads and transportation services that connect to Federal lands. Focus on integration of transportation planning activities and develop crosscutting State and MPO long range transportation plans, programs, and corridor studies, as well as the Office of Federal Lands 5 Highway's developed transportation plans and programs. Explore opportunities to leverage transportation funding to support access and transportation needs of FLMAs before transportation projects are programmed in the Transportation Improvement Program (TIP) and Statewide Transportation Improvement Program (STIP).

Planning and Environment Linkages (PEL): Implement PEL as part of the transportation planning and environmental review processes. The use of PEL is a collaborative and integrated approach to transportation decision-making that considers environmental, community, and economic goals early in the transportation planning process, and uses the information, analysis, and products developed during planning to inform the environmental review process. PEL leads to interagency relationship building among planning, resource, and regulatory agencies in the early stages of planning to inform and improve project delivery timeframes, including minimizing duplication and creating one cohesive flow of information. This results in transportation programs and projects that serve the community's transportation needs more effectively while avoiding and minimizing the impacts on human and natural resources. More information on PEL is available here.

Data in Transportation Planning: To address the emerging topic areas of data sharing, needs, and analytics, incorporate data sharing and consideration into the transportation planning process, because data assets have value across multiple programs. Data sharing principles and data management can be used for a variety of issues, such as freight, bike and pedestrian planning, equity analyses, managing curb space, performance management, travel time reliability, connected and autonomous vehicles, mobility services, and safety. Developing and advancing data sharing principles allows for efficient use of resources and improved policy and decision-making."

B. Public Involvement

Federal regulations place significant emphasis on broadening participation in transportation planning to include key stakeholders who have not traditionally been involved in the planning process, including the business community, members of the public, community groups, and other governmental agencies. Effective public involvement will result in meaningful opportunities for public participation in the planning process.

C. Regional Transportation Plan

The long-range transportation plan must include the following:

- Identification of transportation facilities (including major roadways, transit, bike, pedestrian and intermodal facilities and intermodal connectors) that function as an integrated metropolitan transportation system.
- A discussion of types of potential environmental mitigation activities and potential areas to carry out these activities.
- A financial plan that demonstrates how the adopted transportation plan can be implemented.
- Operational and management strategies to improve the performance of existing transportation facilities to manage vehicular congestion and maximize the safety and mobility of people and goods.
- Capital investment and other strategies to preserve the existing and projectedfuture metropolitan transportation infrastructure and provide for multimodal capacity increases based on regional priorities and needs.
- Proposed transportation and transit enhancement activities.
- Recognition of the Coordinated Transportation Plan for Seniors and People with Disabilities
- Addressing required federal planning factors: improving safety, supporting economic
 vitality, increasing security, increasing accessibility and mobility, protecting the
 environment and promoting consistency between transportation investments and state
 and local growth plans, enhancing connectivity for people and goods movement,
 promoting efficient system management and operations, emphasizing preservation of
 existing transportation infrastructure, improving resiliency and reliability and enhancing
 travel and tourism.
- A performance-based planning process, including performance measures and targets.

D. Metropolitan Transportation Improvement Program (MTIP)

The short-range metropolitan TIP must include the following:

- A priority list of proposed federally supported projects and strategies to be carried out within the MTIP period.
- A financial plan that demonstrates how the MTIP can be implemented.
- Descriptions of each project in the MTIP.
- A performance-based planning process, including performance measures and targets.

E. Transportation Management Area (TMA)

Metropolitan areas designated TMAs (urbanized areas with a population of over 200,000) such as Metro must also address the following requirements:

- Transportation plans must be based on a continuing and comprehensive transportation planning process carried out by the MPO in cooperation with the State and public transportation operators.
- A Congestion Management Process (CMP) must be developed and implemented that
 provides for effective management and operation, based on a cooperatively developed
 and implemented metropolitan-wide strategy of new and existing transportation
 facilities, through use of travel demand reduction and operational management
 strategies.
- A federal certification of the metropolitan planning process must be conducted at least every 4 years. At least every 4 years, the MPO must also self-certify concurrent with submittal of an adopted TIP.

F. Air Quality Conformity Process

As of October 2017, the region has successfully completed its second 10-year maintenance plan and has not been re-designated as non-attainment for any other criteria pollutants. As a result, the region is no longer subject to demonstrating transportation plans, programs, and projects are in conformance, but will continue to be subject to meeting federal air quality standard and provisions within the State Implementation Plan.

Table 2. Status of Metro's federally required planning documents

Plan Name	Last Update	Next Update
Unified Planning Work Program (UPWP)	Adopted in May 2023	Scheduled for adoption in May 2024
Regional Transportation Plan (RTP)	Adopted in December 2018	Scheduled for adoption in November 2023
Metropolitan Transportation Improvement Program (MTIP)	Adopted in July 2020	Scheduled for adoption in July, 2023

Annual Listing of	Completed at the end of	Scheduled for December 31, 2023
Obligated Projects	each calendar year	
Report		
Title VI/ Environmental	Updated in December 2022	Scheduled for August 2025
Justice Plan		
Public Participation Plan	Updated in June 2023	TBD
ADA Self-Evaluation	Updated in December 2022	TBD
& Facilities Update		
Plan		

Metro Overview

Metro was established in 1979 as the MPO for the Portland metropolitan area. Under the requirements of FAST Act, Metro serves as the regional forum for cooperative transportation decision-making as the federally designated Metropolitan Planning Organization (MPO) for Oregon portion of the Portland-Vancouver urbanized area.

Federal and state law requires several metropolitan planning boundaries be defined in the region for different purposes, see map on the following page. The multiple boundaries for which Metro has a transportation and growth management planning role are:

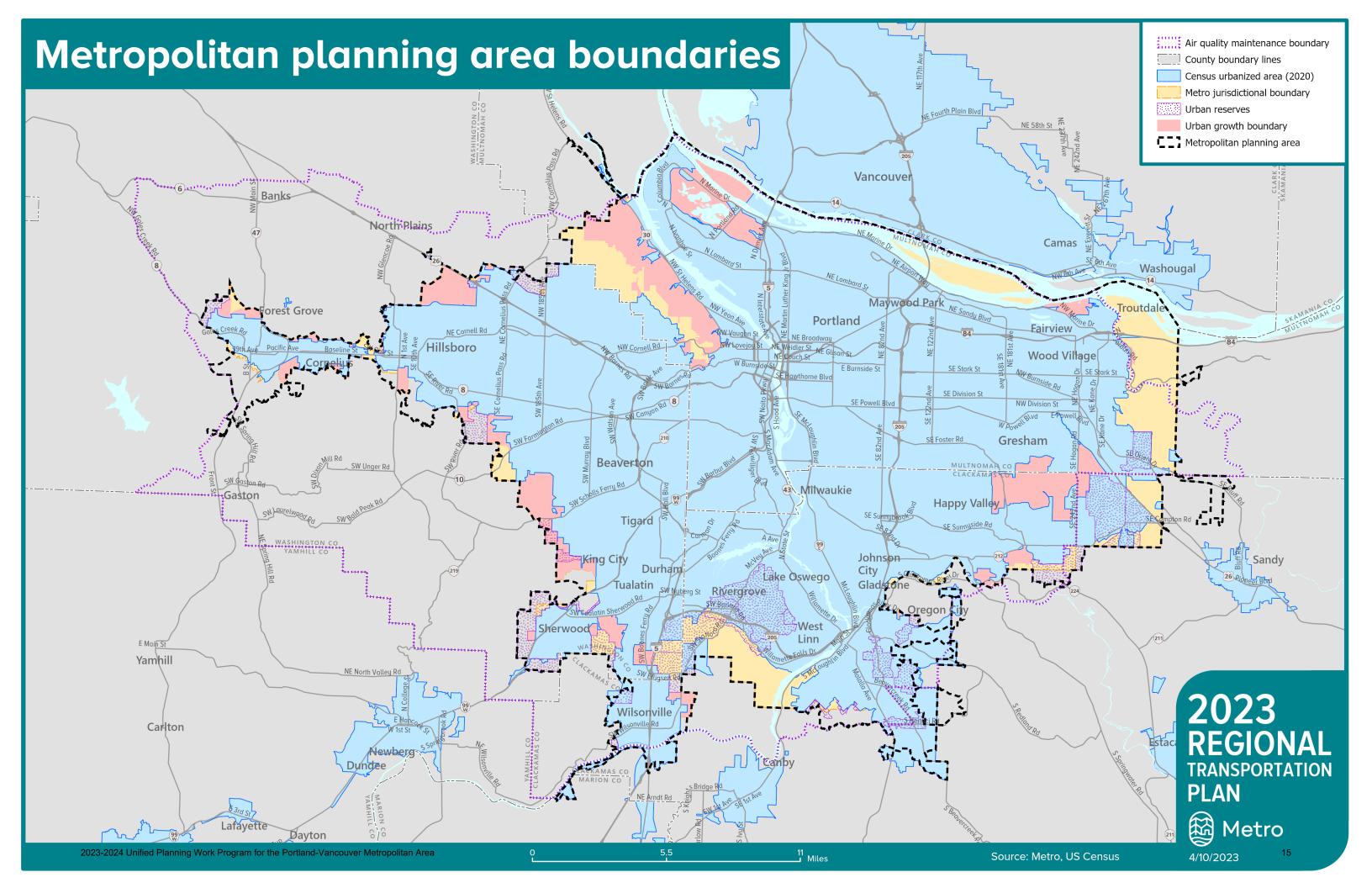
Metro Jurisdictional Boundary
Urban Growth Boundary (UGB)
Urbanized Area Boundary (UAB)
Metropolitan Planning Area Boundary (MPA)

Air Quality Maintenance Area Boundary (AQMA)

First, Metro's jurisdictional boundary encompasses the urban portions of Multnomah, Washington and Clackamas counties. This boundary represents the Metro district as established by the voters in the region.

Second, under Oregon law, each city or metropolitan area in the state has an urban growth boundary that separates urban land from rural land. Metro is responsible for managing the Portland metropolitan region urban growth boundary that encompasses 23 cities and portions of the 3 counties that make up our region.

Third, the Urbanized Area Boundary (UAB) is defined by the U.S Census Bureau and is distinct from the Metro UGB. This boundary is shown in the map below and described in the legend as "Census Urbanized Area (2020)."



Fourth, MPO's are required to establish a Metropolitan Planning Area (MPA) Boundary, which marks the geographic area to be covered by MPO transportation planning activities, including development of the UPWP, updates to the Regional Transportation Plan (RTP), Metropolitan Transportation Improvement Program (MTIP), and allocation of federal transportation funding through the Regional Flexible Fund Allocation (RFFA) process. At a minimum, the MPA boundary must include the urbanized area, areas expected to be urbanized within the next twenty years and areas within the Air Quality Maintenance Area Boundary (AQMA).

A fifth boundary is the federally designated AQMA, which includes former non- attainment areas in the metropolitan region that are subject to federal air quality regulations. As a former carbon monoxide and ozone non-attainment region, the Portland metropolitan region had been subject to a number of transportation conformity requirements. As of October 2017, the region has completed and is no longer required to perform transportation conformity requirements for carbon monoxide. Transportation conformity requirements related to ozone were lifted in the late 2000's due to the revocation of the 1-hour ozone standard, which was the standard the region had been in non-attainment. However, Metro continues to comply with the State Implementation Plan for air quality, including Transportation Conformity Measures.

Regional Policy Framework

The 2018 RTP plays an important role in implementing the 2040 Growth Concept, the region's adopted blueprint for growth. To carry out this function, the RTP is guided by six desired regional outcomes adopted by the Metro Council, which in turn are implemented through the goals and objectives that make up the policy framework of the plan. These are the six desired outcomes:

- Equity
- Vibrant Communities
- Economic Prosperity
- Safe and Reliable Transportation
- Clean Air and Water
- Climate Leadership

While these broad outcomes establish a long-term direction for the plan, the near-term investment strategy contained in the 2018 Regional Transportation Plan focuses on key priorities within this broader vision for the purpose of identifying transportation needs, including projects and the planning activities contained in the UPWP. These investment priorities include a specific focus on:

- Equity
- Safety
- Managing Congestion
- Climate

The planning activities described in this UPWP were prioritized and guided by these focus areas as a way to make progress toward the desired outcomes, and each project narrative includes a discussion of one or more of these planning priorities. Regional planning projects included in the UPWP are also described in detail within the 2018 RTP, itself, in terms of their connection to the broader outcomes envisioned in the plan. These descriptions are included in Chapter 8 of the 2018 RTP, which serves as the starting point for Metro's annual work plan for transportation planning.

Metro Governance and Committees

Metro is governed by an elected regional Council, in accordance with a voter-approved charter. The Metro Council is comprised of representatives from six districts and a Council President elected region-wide. The Chief Operating Officer is appointed by the Metro Council and leads the day-to-day operations of Metro. Metro uses a decision-making structure that provides state, regional and local governments the opportunity to participate in the transportation and land use decisions of the organization. Two key committees are the Joint Policy Advisory Committee on Transportation (JPACT) and the Metro Policy Advisory Committee (MPAC). These committees are comprised of elected and appointed officials and receive technical advice from the Transportation Policy Alternatives Committee (TPAC) and the Metro Technical Advisory Committee (MTAC).

Joint Policy Advisory Committee on Transportation (JPACT)

JPACT is a 17-member policy committee that serves as the MPO Board for the region. JPACT is chaired by a Metro Councilor and includes two additional Metro Councilors, seven locally elected officials representing cities and counties, and appointed officials from the Oregon Department of Transportation (ODOT), TriMet, the Port of Portland, and the Department of Environmental Quality (DEQ). The State of Washington is also represented with three seats that are traditionally filled by two locally elected officials and an appointed official from the Washington Department of Transportation, (WSDOT). All MPO transportation-related actions are approved by JPACT and recommended to the Metro Council. The Metro Council will adopt the recommended action or refer it back to JPACT with a recommendation for amendment.

Final approval of each action requires the concurrence of both JPACT and the Metro Council. JPACT is primarily involved in periodic updates to the Regional Transportation Plan (RTP), Metropolitan Transportation Improvement Program (MTIP), and review of ongoing studies and financial issues affecting transportation planning in the region.

Metro Policy Advisory Committee (MPAC)

MPAC was established by Metro Charter to provide a vehicle for local government involvement in Metro's growth management planning activities. It includes eleven locally-elected officials, three appointed officials representing special districts, TriMet, a representative of school districts, three citizens, two Metro Councilors (with non-voting status), two officials from Clark County, Washington and an appointed official from the State of Oregon (with non-voting status). Under Metro Charter, this committee has responsibility for recommending to the Metro Council adoption of, or amendment to, any element of the Charter-required Regional Framework Plan.

The Regional Framework Plan was first adopted in December 1997 and addresses the following topics:

- Transportation
- Land Use (including the Metro Urban Growth Boundary (UGB)
- Open Space and Parks
- Water Supply and Watershed Management
- Natural Hazards
- Coordination with Clark County, Washington
- Management and Implementation

In accordance with these requirements, the transportation plan is developed to meet not only the FAST Act, but also the Oregon Transportation Planning Rule and Metro Charter requirements, with input from both MPAC and JPACT. This ensures proper integration of transportation with land use and environmental concerns.

Transportation Policy Alternatives Committee (TPAC)

TPAC is comprised of technical staff from the same jurisdictions as JPACT, plus a representative from the Southwest Washington Regional Transportation Council, and six community members. In addition, the Federal Highway Administration and C-TRAN have each appointed an associate non-voting member to the committee. TPAC makes recommendations to JPACT.

Metro Technical Advisory Committee (MTAC)

MTAC is comprised of technical staff from the same jurisdictions as MPAC plus community and business members representing different interests, including public utilities, school districts, economic development, parks providers, housing affordability, environmental protection, urban design and development. MTAC makes recommendations to MPAC on land use related matters.

Metro Public Engagement Review Committee (PERC), Committee on Racial Equity (CORE), and Housing Oversight Committee

The <u>Metro Public Engagement Review Committee (PERC)</u> advises the Metro Council on engagement priorities and ways to engage community members in regional planning activities consistent with adopted public engagement policies, guidelines and best practices. The <u>Committee on Racial Equity</u> (CORE) provides community oversight and advises the Metro Council on implementation of Metro's <u>Strategic Plan for Advancing Racial Equity</u>, <u>Diversity and Inclusion</u>.

Adopted by the Metro Council in June 2016 with the support of MPAC, the strategic plan leads with race, committing to concentrate on eliminating the disparities that people of color experience, especially in those areas related to Metro's policies, programs, services and destinations.

On November 6, 2018, voters in greater Portland approved the nation's first regional housing bond. The bond will create affordable homes for 12,000 people across our region, including

seniors, veterans, people with disabilities, and working families. Housing affordability is a key component of Metro's 2040 growth concept.

The regional affordable housing bond framework included these core values:

- Lead with racial equity to ensure access to affordable housing opportunities for historically marginalized communities.
- Prioritize people least well-served by the market.
- Create opportunity throughout the region by increasing access to transportation, jobs, schools, and parks, and prevent displacement in changing neighborhoods.
- Ensure long-term benefits and good use of public dollars with fiscally sound investments and transparent community oversight.

Metro Council adopted a <u>framework</u> to guide implementation and appointed an <u>Oversight</u> <u>Committee</u> to provide independent and transparent oversight of the housing bond implementation.

Planning Priorities in the Greater Portland Region

FAST Act, the Clean Air Act Amendments of 1990 (CAAA), the Oregon Metropolitan Greenhouse Gas Reduction Targets Rule, the Oregon Transportation Planning Rule, the Oregon Transportation Plan and modal/topic plans, the Metro Charter, the Regional 2040 Growth Concept and Regional Framework Plan together have created a comprehensive policy direction for the region to update land use and transportation plans on an integrated basis and to define, adopt, and implement a multi-modal transportation system. Metro has a unique role in state land use planning and transportation. In 1995, the greater Portland region adopted the 2040 Growth Concept, the long-range strategy for managing growth that integrates land use and transportation system planning to preserve the region's economic health and livability in an equitable, environmentally sound and fiscally responsible manner. A primary mission of the RTP is implementing the 2040 Growth Concept and supporting local aspirations forgrowth.

These Federal, state and regional policy directives also emphasize development of a multi-modal transportation system. Major efforts in this area include:

- Update of the Regional Transportation Plan (RTP)
- Update to the Metropolitan Transportation Improvement Program (MTIP)
- Implementation of projects selected through the STIP/MTIP updates
- Completing multi-modal refinement studies in the Southwest Corridor Plan

Among the policy directives in the RTP and state and federal requirements are the region's six desired outcomes:

- Equity The benefits and burdens of growth and change are distributed equally
- Vibrant communities People live, work and play in vibrant communities where their everyday needs are easily accessible

- Economic prosperity Current and future residents benefit from the region's sustained economic competitiveness and prosperity
- Safe and reliable transportation People have safe and reliable transportation choices that enhance the quality of their life
- Clean air and water Current and future generations enjoy clean air, clean water and healthy ecosystems
- Climate leadership The region is a leader in minimizing contributions to global warming

Metro's regional priorities not only meet the most critical planning needs identified within our region, but also closely match federal planning priorities, as well:

- The 2018 RTP update refined our outcomes-based policy framework that not only allows our decision makers that base regulatory and investment decisions on desired outcomes, but will also allow us to meet new federal requirements for performance base planning.
- The 2018 Regional Freight Strategy addresses rapidly changing port conditions in our region, including a gap in container cargo service, while also addressing FAST Act goals for implementing a national freight system.
- The 2018 Regional Safety Strategy responds to strong public demand for immediate action to improve multimodal safety on our major streets while also helping establish measures to help track safety to meet state and federal performance monitoring.
- The 2018 Regional Transit Strategy not only expands on our vision for a strong transit system to help shape growth in our region, but will also help ensure that we continue to meet state and federal clean air requirements through the transition to a Zero Emissions transit fleet and goals for ridership growth.
- The 2018 Emerging Technology Strategy identifies steps that Metro and its partners can take to harness new developments in transportation technology; and the increasing amount of data available to both travelers and planners - to support the regions goals.

A Climate Smart Strategy was adopted in December 2014, as required by the Oregon Metropolitan Greenhouse Gas Reduction Targets Rule, and is currently being implemented through the 2018 RTP. The Congestion Management Process (CMP) was adopted as part of 2018 RTP in December 2018. Many of the elements of the CMP are included as part of the Transportation System Management and Operations (TSMO) program, consisting of both the Regional Mobility and Regional Travel Options work programs. Metro staff revised the Regional Mobility Atlas as part of the 2018 RTP update.

Metro's annual development of the UPWP and self-certification of compliance with federal transportation planning regulations are part of the core MPO function. The core MPO functions are contained within the MPO Management and Services section of the work program. Other MPO activities that fall under this work program are air quality compliance, quarterly reports for FHWA, FTA and other funding agencies, management of Metro's advisory committees, management of grants, contracts and agreements and development of the Metro budget.

Quadrennial certification review took place in December 2020 and is covered under this work program.

Glossary of Resource Funding Types

- **PL** Federal FHWA transportation planning funds allocated to Metropolitan Planning Organizations (MPOs)
- **STBG** Federal Surface Transportation Program transportation funds allocated to urban areas with populations larger than 200,000. Part of Metro's regional flexible fund allocation (RFFA) to Metro Planning, or to specific projects as noted
- **5303** Federal FTA transportation planning funds allocated to MPOs and transit agencies
- FTA / FHWA / ODOT Regional Travel Option grants from FTA, FHWA and ODOT
 Metro Direct Contribution Direct Metro support from Metro general fund or other sources.
- **Metro Required Match** Local required match support from Metro general fund or other sources.
- **Local Partner Support** Funding support from local agencies including ODOT and TriMet



Metro-Led Regionwide Planning

Transportation Planning

Staff Contact: Tom Kloster (tom.kloster@oregonmetro.gov)

Description

As the designated Metropolitan Planning Organization (MPO) for the Portland metropolitan region, Metro is responsible for meeting all federal planning mandates for MPOs. These include major mandates described elsewhere in this Unified Planning Work Program (UPWP), such as the Regional Transportation Plan (RTP) and Metropolitan Transportation Improvement Plan (MTIP) that follow this section. In addition to these major mandates, Metro also provides a series of ongoing transportation planning services that support other transportation planning in the region, including:

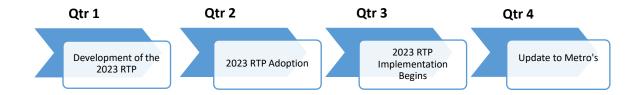
- Periodic amendments to the RTP and UPWP
- Periodic updates to the regional growth forecast
- Periodic updates to the regional revenue forecasts
- · Policy support for regional corridor and investment area planning
- Ongoing transportation model updates and enhancements
- Policy support for regional Mobility and CMP programs
- Compliance with federal performance measures

Metro also brings supplementary federal funds and regional funds to this program to provide general planning support to the following regional and state-oriented transportation planning efforts:

- Policy and technical planning support for the Metro Council
- Administration of Metro's regional framework and functional plans
- Ongoing compliance with statewide planning goals and greenhouse gas emission targets
- Policy and technical support for periodic urban growth report support
- Coordination with local government Transportation System Planning
- Collaboration in statewide transportation policy, planning and rulemaking
- Collaboration with Oregon's MPOs through the Oregon MPO Consortium (OMPOC)

In addition to supporting local governments on transportation planning efforts, Metro's transportation planning program involved ongoing, close coordination with the Oregon Department of Transportation (ODOT), SMART, and TriMet who are Metro's major partners in regional transportation planning.

In 2023-24, a major effort within this program includes implementation of the recently adopted statewide Climate Friendly and Equitable Communities (CFEC) rulemaking on transportation and greenhouse gas reduction. A second major effort includes implementation of the 2023 Regional Transportation Plan (RTP), scheduled for adoption in fall 2023. Staff will update the Regional Transportation Functional Plan to implement CFEC and the RTP. Ongoing transportation policy support for major planning projects at Metro and our cities and counties will also continue in 2023-24.



Requirements:		Resources:	
Personnel Services	\$ 553,810	PL	\$ 426,832
Materials & Services	\$ 30,150	PL Match (ODOT)	\$ 48,853
Indirect Costs	\$ 226,508	5303	\$ 176,838
		5303 Match (Metro)	\$ 20,240
		STBG	\$ 123,563
		STBG Match (Metro)	\$ 14,142
TOTAL	810,468	TOTAL	\$ 810,468

Climate Smart Implementation

Staff Contact: Kim Ellis, kim.ellis@oregonmetro.gov

Description

The Climate Smart Strategy Implementation program is an ongoing activity to support regional climate mitigation and local and regional implementation of the region's Climate Smart Strategy (first adopted in 2014) to meet state-mandated carbon pollution reduction targets. This includes monitoring and reporting on the region's progress in achieving the policies and actions adopted in the strategy through scheduled updates to the Regional Transportation Plan (RTP), and ensuring implementation activities and updates to the strategy meet the Oregon Metropolitan Greenhouse Gas Emissions Reduction Target Rule and the Oregon Transportation Planning Rule. The program also includes technical and policy support to ensure MPO activities, including implementation of the RTP and the Metropolitan Transportation Improvement Program (MTIP), support regional and state greenhouse gas emissions reduction goals and implementation of climate-friendly and equitable communities rules and the Statewide Transportation Strategy for Reducing Greenhouse Gas Emissions from Transportation. This program supports RTP policy goals: climate action and resilience, equitable transportation, safe system, mobility options, and thriving economy.

Typical program activities include maintaining a public webpage; providing technical support; and working with state, regional and local partners and Metro's regional policy and technical advisory committees to support local and regional implementation and monitoring activities. Metro staff will complete an update the region's Climate Smart Strategy as part of the update of the RTP in Fall 2023. The program will then transition to focus on supporting local and regional implementation of the updated strategy and climate-friendly and equitable communities rules.

New this year, Metro will be using the Climate Smart Strategy as a policy framework to implement the new federal Climate Reduction Program funding that was allocated to TMAs in Oregon in the Bistate Infrastructure Law (BIL). Metro will do this work in close coordination with ODOT and alignment with the statewide Sustainable Transportation Strategy (STS). Metro facilitated a regional process in the Spring of 2023 with the intent of programming the funds at the end of 2023.

Key FY 22-23 deliverables and milestones included:

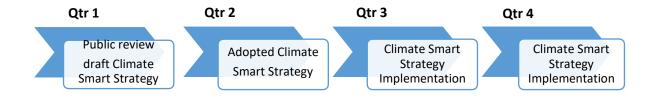
- Provided technical and policy support for implementation and monitoring at the regional and state level, including coordinating the implementation of Climate-Friendly and Equitable Communities rulemaking by the Land Conservation and Development Commission.
- Updated the Climate Smart Strategy as part of the 2023 Regional Transportation Planupdate;
- Planning work and coordination with Metro's modeling team and state agencies to advance the region's climate modeling and analysis tools for the 2023 RTP.
- Allocate Metro's share of the federal Climate Reduction Program (CRP) funding, using Climate Smart Strategy as a policy framework
- Provided communications and legislative support to the Metro Council and agency leadership on issues specific to climate change.

Consultant services will support climate communications and completing an update to the Climate Smart Strategy. Other UPWP projects that will inform updating and implementation of the Climate Smart Strategy include: Regional Transportation Plan Update (2023), Regional Transit Program and

High Capacity Transit Strategy update, Complete Streets Program, Regional Travel Options and Safe Routes to School Program, Transportation System Management and Operations (TSMO) Program, Better Bus Program, Regional Emergency Transportation Routes, TriMet Comprehensive Fleet and Service Planning, local and regional TOD and Station Area Planning, ODOT Region 1 Active Transportation Strategy, and the ODOT Region 1 Urban Arterials Assessment Strategy.

More information can be found at <u>oregonmetro.gov/climatesmart</u> and the Regional Transportation Plan at <u>oregonmetro.gov/rtp</u>.

Key Project Deliverables / Milestones



FY 2023-24 Cost and Fu	ndin	g Sources		
Requirements:			Resources:	
Personnel Services	\$	36,338	STBG	\$ 45,942
Materials & Services ¹	\$	313,000	STBG Match (Metro)	\$ 5,258
Indirect Costs	\$	14,862	Metro Direct Contribution	\$ 313,000
TOTAL	\$	364,200	TOTAL	\$ 364,200

¹The budgeted amount for Materials & Services includes potential costs for consultant activities.

Regional Transportation Plan Update (2023)

Staff Contact: Kim Ellis, kim.ellis@oregonmetro.gov

Description

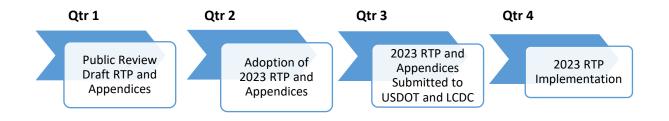
The Regional Transportation Plan (RTP) is a blueprint to guide local and regional planning and investments for all forms of travel – driving, using transit, bicycle and walking – and the movement of goods and services throughout the Portland metropolitan region. The plan is updated every five years to ensure continued compliance with federal and state requirements and to address growth and changes in land use, demographics, financial, travel, technology and economic trends. The plan identifies current and future transportation needs and priority investments to meet those needs. The plan also identifies what funds the region expects to have available during the planning horizon to build priority investments as well as maintain and operate the transportation system. Because of its comprehensive scope, most region transportation planning projects inform the RTP in some way, and therefore most projects described in this UPWP will inform the 2023 RTP update.

In addition to meeting federal requirements, the plan serves as the regional transportation system plan (TSP), consistent with Statewide Planning Goals, the <u>Oregon Transportation Planning Rule</u> (TPR), the <u>Metropolitan Greenhouse Gas Reduction Targets Rule</u> and the <u>Oregon Transportation Plan</u> and its modal and topical plans. The plan also addresses a broad range of regional planning objectives, including implementing the <u>2040 Growth Concept</u> – the region's adopted land use plan – and the <u>Climate Smart Strategy</u> – the region's adopted strategy for reducing greenhouse gas emissions from cars and small trucks.

The last update to the plan was adopted in December 2018. The 2023 RTP update will continue to use an outcomes-driven, performance-based planning approach and apply a racial equity framework to advance RTP goals for equity, safety, climate, mobility and a thriving economy. The update also provides an opportunity to incorporate information and recommendations from relevant local, regional and state planning efforts and policy updates completed since 2018. The 2023 RTP update will be completed by December 6, 2023, when the current plan expires.

Key FY 22-23 activities include stakeholder and public engagement, policy updates, a needs assessment, a constrained revenue forecast, a call for projects and a system analysis. FY 23-24 activities include conducting a public comment period, finalizing an Implementation chapter and adopting the final 2023 RTP.

Consultant services will support communications and engagement activities identified in the adopted engagement plan and policy and technical analysis to support updating key policies identified in the adopted work plan, conducting the transportation needs analysis, and development of the revenue forecast. More information and the adopted work plan and engagement plan can be found at www.oregonmetro.gov/rtp



Requirements:		Resources:	
Personnel Services	\$ 1,040,702	PL	\$ 570,951
Materials & Services ^{1 2}	\$ 117,300	PL Match (ODOT)	\$ 65,348
Indirect Costs	\$ 425,647	5303	\$ 308,621
		5303 Match (Metro)	\$ 35,323
		STBG	\$ 446,951
		STBG Match (Metro)	\$ 51,156
		Metro Direct	\$ 105,300
		Contribution	
TOTAL	\$ 1,583,649	TOTAL	\$ 1,583,649

¹ The budgeted amount for Materials & Services includes potential costs for consultant activities.

² As part of Metro's commitment to break down barriers that exclude Black, Indigenous, People of Color and other marginalized people from meaningful participation in our decision-making processes, this activity may include financial support (e.g. stipends) to defray costs of community member participation. These stipends are for community members who are not public sector employees and who are not otherwise receiving federal funding for their time.

Metropolitan Transportation Improvement Program (MTIP)

Staff Contact: Ted Leybold, Ted.Leybold@oregonmetro.gov

Description

The Metropolitan Transportation Improvement Program (MTIP) represents the first four-year program of projects from the approved long range RTP identified to receive funding for implementation. It ensures that program of projects meet federal program requirements and informs the region on the expected performance of the package of projects relative to adopted performance goals.

The following types of projects are included in the MTIP:

- Transportation projects awarded federal funding.
- Projects located in the State Highway System and awarded ODOT administered funding.
- Transportation projects that are state or locally funded but require any form of federal approvals to be implemented.
- Transportation projects that help the region meet its requirements to reduce vehicle emissions (documented as Transportation Control Measures in the State Implementation Plan for Air Quality).
- Transportation projects that are state or locally funded, but regionally significant (for informational and system performance analysis purposes).

A significant element of the MTIP is the programming of funds to transportation projects and program activities. Programming is the practice of budgeting available transportation revenues to the costs of transportation projects or programs by project phase (e.g. preliminary engineering, right-of-way acquisition, construction) in the fiscal year the project or program is anticipated to spend funds on those phases. The revenue forecasts, cost-estimates and project schedules needed for programming ensures the USDOT that federal funding sources will not be over-promised and can be spent in a timely manner. Programming also ensures that the package of projects identified for spending is realistic and that the performance analysis can reasonably rely on these new investments being implemented. To enhance the accuracy of programming of projects in the MTIP, Metro includes a fifth and sixth programming year, though the fifth and sixth years are informational only and programming in those years are not considered approved for purposes of contractually obligating funds to projects.

Through its major update, the MTIP verifies the region's compliance with federal requirements, demonstrates fiscal constraint over the MTIP's first four-year period and informs the region on progress in implementation of the RTP investment priorities and performance targets. Between major MTIP updates, the MPO manages and amends the MTIP projects as needed to ensure project funding can be obligated based on the project's implementation schedule.

The MTIP program also administers the allocation of the urban Surface Transportation Block Grant (STBG)/Transportation Alternatives (TA) federal funding program and the Congestion Mitigation Air Quality (CMAQ) federal funding program. These federal funding programs are awarded to local projects and transportation programs through the Metro Regional Flexible Fund Allocation (RFFA) process. MTIP program staff work with local agencies to coordinate the implementation of projects

selected to receive these funds. The process to select projects and programs for funding followed federal guidelines, including consideration of the Congestion Management Process. Projects were evaluated and rated relative to their performance in implementing the RTP investment priority outcomes of Safety, Equity, Climate, and Congestion Relief to inform their prioritization for funding.

In the 2023-24 State Fiscal Year, the MTIP is expected to implement the following work program elements:

Adoption of the 2024-27 MTIP. Metro is actively working with federal transportation funding administrative agencies (ODOT, TriMet and SMART) and the region's transportation stakeholders on the cooperative development of the next TIP. The 2024-27 MTIP is scheduled for adoption in the first quarter of FY 2023-24.

Implementation of transportation projects and programs from the regional flexible fund allocation. The transportation projects and programs awarded regional flexible funds in the 2022-23 fiscal year will be supported for implementation this fiscal year. Metro staff will work with ODOT Region 1 staff and lead local agency staff to ensure the selected projects complete the steps necessary to obligate their funds and proceed to implementation.

Publish the Federal Fiscal Year (FFY) 2023 Obligation report. All project obligations for federal fiscal year 2022 will be confirmed and documented in the annual obligation report. The obligation report is expected to be published in the second quarter of the fiscal year.

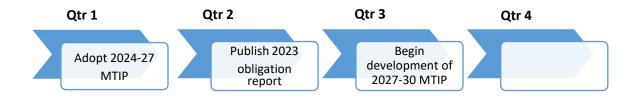
Report on FFY 2023 Funding Obligation Targets, Adjust Programming. Metro is monitoring and actively managing an obligation target for MPO allocated funds (STBG/TAP and CMAQ) each fiscal year. This is a cooperative effort with the Oregon DOT and the other Oregon TMA MPOs. If the region meets its obligation targets for the year, it will be eligible for additional funding from the Oregon portion of federal redistribution of transportation funds. If the region does not meet obligation targets for the year, it is subject to funds being re-allocated to other projects. MTIP staff will report on the region's performance in obligating funds in FFY 2023 relative to the schedule of project funds scheduled to obligate and work with ODOT to adjust revenue projections and project programming.

Implement a new data management system. As a part of a broad transportation project tracking system, MTIP staff are working in cooperation with other MPOs in the state, ODOT and transit agencies to develop and implement a new data management system to improve MTIP administrative capabilities. Metro expects to be actively utilizing the MTIP module of the new database, populating it with project and programming data and utilizing its reporting capabilities. Metro also expects to be considering development of additional modules of the database, such as a long-range planning project module during this fiscal year. Once the new database is functionally operational, Metro staff will consider retiring and archiving the existing transportation project database known as TransTracker.

Begin implementation of 2027-30 MTIP. Work on development of the 2027-30 MTIP will begin in the 3rd quarter of the 2023-24 UPWP. The first task will be scoping and budgeting of the work to be completed and begin the financial forecast.

There are several MTIP work program elements that are on-going throughout the year without scheduled milestones. These include:

- Amendments to project programming for changes to the scope, schedule or cost of projects selected for funding or for updated revenue projections
- Administration of projects selected to be delivered under a fund-exchange of federal RFFA funding to local funding
- Coordination with ODOT, transit agencies, and local lead agencies for project delivery of MTIP projects.
- Coordination with financial agreements and UPWP budget for purposes of MTIP programming.



FY 2023-24	Cost and	Funding	Sources
------------	----------	---------	---------

Requirements: Personnel Services	\$ 869	5,661	Resources: PL	\$ 1,105,802
Materials & Services ¹ Indirect Costs	\$ 113 \$ 354		PL Match (ODOT) Metro Direct Contribution	126,564 100,000
TOTAL	\$ 1,3	32,366	TOTAL	\$ 1,332,366

¹The budgeted amount for Materials & Services includes potential costs for consultant activities.

Air Quality Program

Staff Contact: Grace Cho, grace.cho@oregonmetro.gov

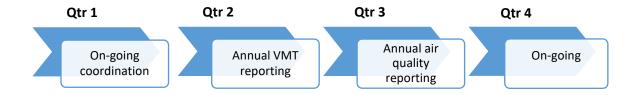
Description

Metro's Air Quality Monitoring program ensures activities undertaken as part of the Metropolitan Planning Organization (MPO), such as the Regional Transportation Plan (RTP) and the Metropolitan Transportation Improvement Program (MTIP), carry out the commitments and rules set forth as part of Portland Area State Implementation Plan (SIP) and state and federal regulations pertaining to air quality and air pollution. The implementation of the SIP is overseen by the Oregon Department of Environmental Quality (DEQ) and the Environmental Quality Commission (EQC). In addition to carrying out provisions of the SIP, the program coordinates with other air quality initiatives in the Portland metropolitan area. The most recent approved SIP for the Portland area is the active SIP for the region.

This is an ongoing program. Typical program activities include:

- Track the region's air pollution levels, in coordination with DEQ, with an emphasis on regulated criteria pollutants (carbon monoxide, ground level ozone (as represented by nitrogen dioxide and volatile organic compounds), nitrogen dioxide, fine particulate matter (PM2.5), coarse particulate matter (PM10), sulfur dioxide, and lead), and particularly ozone
- Monitor vehicle miles traveled (VMT) per capita and if key thresholds are triggered (as outlined in the SIP) then undertake the contingency provisions outlined in the SIP
- Facilitate interagency consultation with federal, state, regional, and local partners
- Continue to implement the Transportation Control Measures as outlined, unless a specific date or completion point has been identified in the SIP
- Continue to participate in U.S. Environmental Protection Agency (EPA) transportation conformity and air quality meetings; continue to participate in the statewide transportation conformity annual meetings
- Collaborate with DEQ as issues emerge related to federal air quality standards, mobile source pollution, and transportation
- Collaborate and coordinate with regional partners on other air quality, air pollution reduction related efforts, including the implementation of legislative mandates or voluntary initiatives

As part of Metro's on-going responsibilities to the State Implementation Plan (SIP), Metro continues to work closely with DEQ on monitoring the national ambient air quality standard (NAAQS) update, the region's ozone pollution levels as well as other criteria pollutant levels, and report on vehicle miles traveled. Air quality monitoring and implementation activities are consistent with 2018 RTP policy direction pertaining to reducing vehicle miles traveled to address congestion and climate change.



Requirements:		Resources:	
Personnel Services	\$ 17,770	STBG \$ 22,467	
Indirect Costs	\$ 7,268	STBG Match (Metro) \$ 2,571	
TOTA	25 038	TOTAL \$ 25.038	

Regional Transit Program

Staff Contact: Ally Holmqvist, ally.holmqvist@oregonmetro.gov

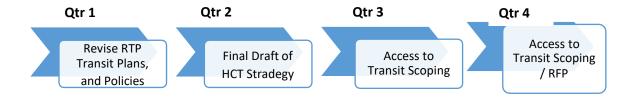
Description

Metro's Regional Transit Program conducts long-range transit planning for the Portland Metro region. Providing high quality transit is a defining element of the 2040 Growth Concept, the long-range blueprint for shaping growth in our region. Expanding accessibility, frequency and reliability of transit in our region is also key to achieving transportation equity, maintaining compliance with state and federal air quality standards and meeting greenhouse gas (GHG) reduction targets set by the State of Oregon. In 2018 Metro adopted a comprehensive Regional Transit Strategy to help guide investment decisions to ensure that we deliver the transit service needed to achieve these outcomes. The Regional Transit Strategy provides the roadmap for making transit investments over time in collaboration with our transit providers and local government partners in the region. Components of the Regional Transit Strategy will be updated as part of the 2023 RTP.

In addition, Metro will be completing the regional High Capacity Transit (HCT) Strategy as part of the update to the 2023 Regional Transportation Plan. This update will articulate the vision and future of light rail, bus rapid transit, streetcar and other forms of enhanced transit in the Portland region. Metro is currently planning two bus rapid transit corridors in partnership with TriMet. The update to the High Capacity Transit plan is essential to plan for the future of bus rapid transit in our region. This program will also partner with transit agencies to implement the High Capacity Transit Strategy.

Metro's Regional Transit Program work includes ongoing coordination with transit providers, cities and counties to ensure implementation of the Regional Transit Strategy through plans and capital projects, periodic support for major transit planning activities in the region and coordination with state transit planning officials. During FY 2022-23, the program supported several different transit service and planning efforts, including the TriMet's Forward Together Service Concept and Climate Action Plan, Gorge Regional Transit Strategy: Phase II, ODOT's Public Transportation Strategy for Congestion Pricing in the Portland Metropolitan Area Study, Washington Countywide Transit Study, and Cascadia Corridor High Speed Ground Transportation Program. During FY 2023-24, the program will continue to support the Washington Countywide Transit Study, ODOT's Public Transportation Strategy for Congestion Pricing in the Portland Metropolitan Area Study, and Cascadia Corridor High Speed Ground Transportation Program, as well as TriMet's Forward Together Phase II plan and bus electrification planning efforts.

In addition to updating the Regional Transit Strategy and the High Capacity Transit Strategy, Metro will begin scoping for another transit plan to kick-off in early 2024. This plan will focus on the suburban areas of the region – identifying transit gaps - and exploring innovative strategies like micro-transit to improve transit access and reduce service fragmentation. The future study will be completed in close coordination with public transit service providers, and with input from transit users, and will utilize help from a consultant.



Requirements:		Resources:		
Personnel Services	\$ 191,919	STBG	\$	242,642
Indirect Costs	\$ 78,495	STBG Match (Metro)	\$	27,772
TOTA	270 41/	I TOTA	ı ¢	270 414

Regional Freight Program

Staff Contact: Tim Collins, tim.collins@oregonmetro.gov

Program Description

The Regional Freight Program manages updates to and implementation of multimodal freight elements in the Regional Transportation Plan (RTP) and supporting Regional Freight Strategy. The program provides guidance to jurisdictions in planning for freight movement on the regional transportation system. The program supports coordination with local, regional, state, and federal plans to ensure consistency in approach to freight-related needs and issues across the region. Ongoing freight data collection, analysis, education, and stakeholder coordination are also key elements of Metro's freight planning program.

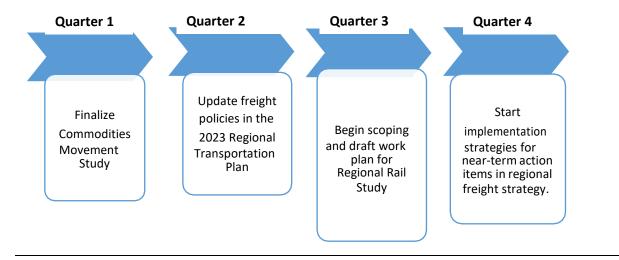
The primary work product of the Regional Freight Program in 2022 and going into 2023 is the development of the Commodities Movement Study based on Metro's new freight commodity model. The freight planning work focuses on commodity types and analyzes the type of commodities moving through our region, and where they are moving. Metro is also analyzing the "Amazon effect" to see how the growth in home delivery is impacting freight movement and the larger transportation system. This study will provide a lot more detailed information to businesses and the freight community to better plan freight routes.

Metro's freight planning program also coordinates with the updates for the Oregon Freight Plan. Metro's coordination activities include ongoing participation in the Oregon Freight Advisory Committee (OFAC), and Portland Freight Committee (PFC). The program ensures that prioritized freight projects are competitively considered within federal, state, and regional funding programs. The program is closely coordinated with other region-wide planning activities. The Regional Freight Strategy has policies and action items that are related to regional safety, clean air and climate change, and congestion, which address the policy guidance in the 2018 RTP and will be updated as part of the 2023 RTP.

Work completed in FY 2022-23:

- Developed a draft work plan that outlines which near-term action items within the regional freight action plan (chapter 8 Regional Freight Strategy) will be addressed in FY2023-24.
- Completed ongoing work to adjust the Regional Freight Model to be better calibrated, and used the freight model to show information on the movement of commodities for completing Task 4 of the Regional Freight Delay and Commodities Movement Study.
- Worked with the consultant team to complete Tasks 2, 3, 4, 5 and 6 of the Regional Freight Delay and Commodities Movement Study.

Throughout the 2023-24 FY, the Commodities Movement Study will be completed and near-term action items within the regional freight action plan will be addressed. The following project deliverables and milestone are either ongoing or will be addressed as time becomes available:



FY 2023-24 Cost and Funding Sources

Requirements: Personnel Services Materials & Services Indirect Costs	\$ 195,462 \$ 40,000 \$ 79,944	Resources: 5303 5303 Match (Metro) STBG	\$ \$ \$	69,721 7,980 177,401
		STBG Match (Metro) STBG (ODOT Grant) STBG (ODOT Grant) Match (Metro)	\$ \$ \$	20,304 40,000 0 ¹
TOTAL	\$ 315,406	TOTAL	\$	315,406

¹ Match amount provided in a previous fiscal year.

Complete Streets Program

Staff Contact: Lake McTighe, lake.mctighe@oregonmetro.gov

Description

Metro's Complete Streets program includes activities related to transportation safety, street design, and active transportation. Program activities include sharing best practices and resources, providing technical assistance, developing policies and plans, and monitoring progress towards goals and targets.

The Infrastructure Investment and Jobs Act (IIJA) requires that MPOs must use 2.5 percent of their overall funding to develop and adopt complete streets policies, active transportation plans, transit access plans, transit-oriented development plans, or regional intercity rail plans. Metro complies with this requirement by funding a robust complete streets program. Metro will continue to coordinate and engage local, community, state and federal partners to implement the following program activities and deliverables in FY 2023-2024:

Street design related activities: providing internal and external street and trail design technical assistance on transportation projects and plans (including those funded by Regional Flexible Funds) using the regional Designing Livable Streets and Trails Guide; updating complete streets and green infrastructure policies for the 2023 RTP (including design classification maps); completing the 2023 RTP environmental assessment.

Transportation safety related activities: developing an annual safety fact sheet; developing and submitting the annual federal safety performance report; implementing and administering a federal SS4A grant to update safety data and analysis, identify pedestrian crossing locations for safety improvements, and support county and city partners developing local Transportation Safety Action Plans; providing a safety/complete streets workshop; participating in state, local and national safety initiatives; assessing safety outcomes for the 2023 RTP; providing safety updates to TPAC and JPACT and other interested parties; accessing and analyzing FARS fatal crash and race/ethnicity data; participating in FHWA Vision Zero Community Pairing program; hosting an FHWA safe system approach webinar; updating safety policies (including high injury corridors) as needed in the 2023 RTP; implementing regional policy direction on safe and healthy urban arterials for the 2023 RTP.

Active transportation related activities: providing technical assistance related pedestrian, bicycle, access to transit and other non-motorized mobility options, including serving on technical advisory committees for active transportation project development, refining bicycle and pedestrian related policies in the 2023 RTP update based on input received in the public comment period, and continuing to share the results of Metro's Active Transportation Return on Investment study.

Qtr 1	Qtr 2	Qtr 3	Qtr 4
Draft Complete Street policies in RTP Collect data for Safety Report	Finalize Complete Streets policies in RTP, support projects Draft Safety Report	Final Annual Safety Report, including safety perfromance measures	Complete streets/ safety workshop

Requirements:		Resources:	
Personnel Services	\$ 54,906	PL	\$ 79,863 ¹
Materials & Services	\$ 2,500		
Indirect Costs	\$ 22,457		
TOTAL	\$ 79,863	TOTAL	\$ 79,863

¹ The IIJA/BIL § 11206 (Increasing Safe and Accessible Transportation Options) requires MPOs to expend not less than 2.5 percent of PL funds on specified planning activities to increase safe and accessible options for multiple travel modes for people of all ages and abilities. The Complete Streets Program meets these requirements, and exceeds 2.5 percent of SFY24 PL funding (\$65,967).

Regional Travel Options (RTO) Program

Staff Contact: Dan Kaempff; daniel.kaempff@oregonmetro.gov

Description

The Regional Travel Options Program implements RTP policies and the Regional Travel Options Strategy to reduce drive-alone auto trips and personal vehicle miles of travel and to increase use of travel options. The program improves mobility and reduces greenhouse gas emissions and air pollution by carrying out the travel demand management components of the RTP. The program maximizes investments in the transportation system and eases traffic congestion by managing travel demand, particularly during peak commute hours. Specific RTO strategies include promoting transit, shared trips, bicycling, walking, and telecommuting. Approximately two-thirds of the RTO funding is awarded through grants to the region's government and non-profit partners working to reduce auto trips.

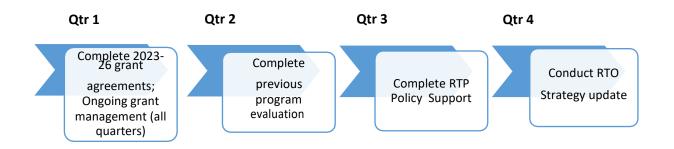
RTO is an ongoing program for more than two decades. It is the demand management element of the region's Congestion Management Process and the Transportation System Management and Operations strategy. Since 2003, the program has been coordinated and guided by a strategic plan, and an independent evaluation occurs after the end of each grant cycle to measure and improve performance. In 2018, the RTO Strategy was updated to better align the program with the updated goals, objectives and performance targets of the 2018 RTP, and to create goals and objectives for the SRTS program. The RTO Strategy focuses on equity, safety, addressing climate change and congestion as key policy foci of the program.

Program work for the 2023-2024 fiscal year will encompass the following areas:

- Program policy The program is reorganizing into three separate but coordinated sub programs: Commuter, Community, and Safe Routes to School. This will increase focus on achieving specific outcomes as defined through the RTP, Climate Smart Strategies, Regional Mobility Policy, Employee Commute Options rules and other state and regional policy direction. Work will continue in 2023-2024 to develop goals, objectives and actions for each of these areas, and to identify potentially needed updates to the RTO Strategy following the 2023 RTP update.
- RTP Policy Support RTO staff will develop region-specific guidance and tools to support the
 implementation of the Regional Mobility Policy update and associated performance
 measures. This work will coincide with the 2023 RTP Update and will also be used to identify
 needed updates to the RTO Strategy following the 2023 RTP Update.
- Grants A new round of grantmaking opens in January 2023. The grant categories have been revised to align with the three sub programs indicated above, aimed at providing funding for key RTO initiatives, and ensuring that the program funds are accessible by a broad spectrum of regional partners. Projects to be funded through this opportunity will begin on or after July 1, 2023 and will be for one to three years in length. Grantees are required to submit quarterly reports and invoices, which comprise a significant part of staff time to review and process.

Program evaluation and research – As the previous grant cycle comes to an end, staff will
conduct an evaluation and prepare a report of the outcomes of RTO investments. Staff will
conduct survey, focus group or other research to inform RTO strategy and practice.

Key Project Deliverables / Milestones



Requirements:	¢ 562,022	Resources:	<u>,</u>	2.024.500
Personnel Services	\$ 563,932	RTO (FTA Grant)	\$	3,824,560
Materials & Services ^{1 2}	\$ 3,901,389	RTO (FTA Grant) Match (Metro)	\$	128,711 ³
Indirect Costs	\$ 230,648	RTO (ODOT/FHWA	\$	306,789
		Grant)		
		RTO (ODOT/FHWA	\$	19,400 ⁴
		Grant) Match (Metro)		
		Portland TDM (FTA	\$	416,509 ⁵
		Grant)		
TOTAL	\$ 4,695,969	TOTAL	\$	4,695,969

¹The budgeted amount for Materials & Services includes potential costs for consultant activities.

² As part of Metro's commitment to break down barriers that exclude Black, Indigenous, People of Color and other marginalized people from meaningful participation in our decision-making processes, this activity may include financial support (e.g. stipends) to defray costs of community member participation. These stipends are for community members who are not public sector employees and who are not otherwise receiving federal funding for their time.

³ In addition to the above Metro provided match, an additional \$309,027 of match is provided by Metro's grantees.

⁴Only a portion of this grant has a match requirement.

⁵ Match requirement is covered by the City of Portland.

Safe Routes to School Program

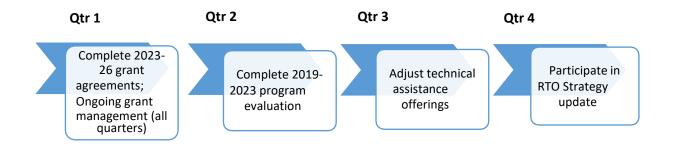
Staff Contact: Noel Mickelberry, noel.mickelberry@oregonmetro.gov

Description

Metro's Safe Routes to School (SRTS) program provides resources to support K-12 students to use walking, rolling, and transit to access school and their community. In 2018, Metro's Regional Travel Options Strategy was updated to better align the program with the updated goals, objectives and performance targets of the 2018 RTP, and to create goals and objectives for the SRTS program. The RTO Strategy focuses on equity, safety, addressing climate change and congestion as key policy foci of the program. SRTS implements RTP policies and the Regional Travel Options Strategy to reduce drivealone auto trips and personal vehicle miles of travel and to increase use of travel options. Approximately two-thirds of the SRTS funding is awarded through grants to the region's government, school district, and non-profit partners working to support kids and families on their trip to school.

Program work for the 2023-2024 fiscal year will encompass the following areas:

- Program policy The RTO program is reorganizing into three separate but coordinated sub programs: Commuter, Community, and Safe Routes to School. By defining Safe Routes to School as a standalone program category embedded in the larger TO program, it allows a focus on achieving specific outcomes as defined through the RTP, Climate Smart Strategies, Regional Mobility Policy, and other state and regional policy direction. Work will continue in 2023-2024 to develop goals, objectives and actions for each of these areas, and to identify potentially needed updates to the RTO Strategy following the 2023 RTP update.
- Grants A new round of grantmaking opens in January 2023 and grant agreements will begin July 1, 2023. The grant categories have been revised to align with the three sub programs indicated above, aimed at providing funding for key RTO and SRTS initiatives, and ensuring that the program funds are accessible by a broad spectrum of regional partners. Projects to be funded through this opportunity will begin on or after July 1, 2023 and will be for one to three years in length. Grantees are required to submit quarterly reports and invoices, which comprise a significant part of staff time to review and process.
- Technical Assistance In addition to grants, Metros SRTS program provides technical
 assistance to local partners and programs. In 2023-2024 this work will include a translation
 and interpretation portal for all program materials to be provided in up to 5 languages, a
 micro-grant program for individual schools to purchase materials and supplies for school
 safety efforts, and shared resources to provide scooter and pedestrian safety to all
 elementary students in the region.
- Regional Coordination Metro convenes a monthly coordination meeting between all
 regional practitioners to ensure efficiency and collaboration to achieve shared program goals
 and outcomes. This work will continue in 2023-2024 to include working groups on specific
 strategies to reduce VMT including Walking School Bus/Bike Bus funding & policy and
 Arrival/Dismissal strategies.



FY 2023-24 Cost and Funding Sources	FY	2023-	24 Cos	t and F	unding	Sources
-------------------------------------	----	-------	--------	---------	--------	---------

Requirements:		Resources:
Personnel Services	\$ 105,855	Safe Routes to Schools \$ 530,643 (FTA Grant)
Materials & Services ¹	\$ 404,000	Safe Routes to Schools \$ 22,507 ² (FTA Grant) Match (Metro)
Indirect Costs	\$ 43,295	
TOTAL	\$ 553,150	TOTAL \$ 553,150

-

¹The budgeted amount for Materials & Services includes potential costs for consultant activities.

² In addition to the above Metro provided match, an additional \$38,228 of match is provided by Metro's grantees.

Transportation System Management and Operations – (TSMO) Regional Mobility Program

Staff Contact: Caleb Winter, caleb.winter@oregonmetro.gov

Description

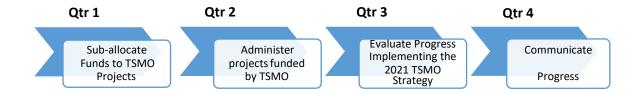
The regional Transportation System Management and Operations Regional Mobility Program (TSMO Program) provides a demand and system management response to issues of mobility, reliability, safety and more. The program works to optimize infrastructure investments, promote travel options in real-time, reduce greenhouse gas emissions and increase safety, all through a racial equity focus integrated into the 2021 TSMO Strategy. The TSMO Strategy and Program involves local and state agencies in developing increasingly sophisticated ways to operate the transportation system. Operators include ODOT, TriMet, Clackamas County, Multnomah County, Washington County, cities of Beaverton, Gresham, Portland and more city partners, Port of Portland, Portland State University and Southwest Washington State partners.

The TSMO Program engages operators through TransPort, Subcommittee of the Transportation Policy Alternatives Committee (TPAC) and a broad range of stakeholders through planning and partnerships. The regionally adopted 2021 TSMO Strategy set a ten-year horizon with 21 actions to implement. These actions range from deploying Intelligent Transportation Systems (ITS) to Mobility on Demand. The TSMO Program shares some cross-over with the Regional Travel Options Strategy and Emerging Technology Strategy.

The TSMO Program includes key components of Metro's system monitoring, performance measurement and Congestion Management Process (CMP). The 2021 TSMO Strategy incorporates performance measures that both relate to the CMP and Regional Mobility Policy update.

In 2023-24, the TSMO program will work with partners to implement the 21 actions identified in the TSMO Strategy, such as enhancing intersections with technology and data communications to give green lights to buses running late; pedestrian and bicycle detection for safer crossings; freight-responsive technology and improved signal timing from a centralized signal system. TSMO will also coordinate corridor and regional capabilities such as data partnerships to improve operators' situational awareness of incidents and development of regional capabilities for Mobility on Demand.

In FY 2023-24, the program will continue convening TransPort and related working groups and administer TSMO Program funds that support implementation of the 2021 TSMO Strategy. Staff and community representatives will advise a portion of project scopes where additional racial equity connections can be made. Staff will also build levels of planning support, research partnerships and communications. The TSMO Program is ongoing and more information can be found at www.oregonmetro.gov/tsmo.



FY 2023-24 Cost and Funding Sources						
Requirements:			Resources:			
Personnel Services	\$	176,252	STBG	\$	225,751	
Materials & Services	\$	3,250	STBG Match (Metro)	\$	25,838	
Indirect Costs	\$	72,087				
TOTAL		251.589	TOTAL	Ś	251.589	

Transportation System Management and Operations (TSMO) Program Plus

Staff Contact: Caleb Winter, caleb.winter@oregonmetro.gov

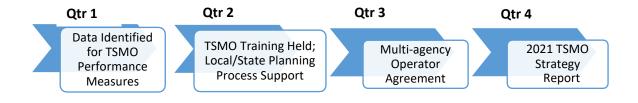
Description

TSMO Program Plus supplements professional services from both internal staff and consultants to boost the technical side (e.g., information technologies, engineering, modeling, IGA writing) and communications to accelerate implementation of the 2021 TSMO Strategy. The 2019 TSMO solicitation process recommended funding for tasks that include:

- planning support to extend the 2021 TSMO Strategy to city, county and related state planning efforts:
- operator agreement development (e.g., IGAs) to apply mutually agreed upon policies across multiple operators, for data sharing agreements and similar efforts called for by the 2021 TSMO Strategy;
- research based on performance measures identified in Chapter 4 of the 2021 TSMO Strategy, fulfilling data needs outlined by the TSMO Equity Tree and data analysis or predictive modeling, to understand performance of different operations scenarios;
- training, supportive of the skills desired by TSMO partners; and,
- communications supportive of TSMO partners implementing the 2021 TSMO Strategy, highlighting solutions and outcomes.

These are one-time funds that will produce deliverables in each of these tasks including capacity to support cities, counties and state planning efforts to utilize the 2021 TSMO strategy. New operator agreements will be drafted, performance measures that do not yet have data sources will be completed and featured in 2021 TSMO Strategy quarterly progress reports, several trainings will be offered, and communications will be made more accessible based on stakeholder input (e.g., one-pagers translated into multiple languages, slide deck, interactive web site and storytelling with data).

Key Project Deliverables / Milestones



FY 2023-24 Cost and Funding Sources

Requirements:		Resources:	
Personnel Services	\$ 17,770	TSMO Program Plus	\$ 161,548
		Grant (ODOT)	
Materials & Services ^{1 2}	\$ 155,000	TSMO Program Plus	\$ 18,490
		Grant (ODOT) Match	
		(Metro)	
Indirect Costs	\$ 7,268		
TOTAL	\$ 180,038	TOTAL	\$ 180,038

¹The budgeted amount for Materials & Services includes potential costs for consultant activities.

² As part of Metro's commitment to break down barriers that exclude Black, Indigenous, People of Color and other marginalized people from meaningful participation in our decision-making processes, this activity may include financial support (e.g. stipends) to defray costs of community member participation. These stipends are for community members who are not public sector employees and who are not otherwise receiving federal funding for their time.

Better Bus Program

Staff Contact: Alex Oreschak, alex.oreschak@oregonmetro.gov

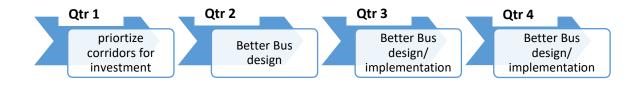
Description

The Better Bus program is a joint Metro and TriMet endeavor that identifies transit priority and access treatments to improve the speed, reliability, and capacity of TriMet frequent service bus lines or streetcar lines, building on the previous Enhanced Transit Concepts (ETC) Program. Better Bus treatments are relatively low-cost to construct, context-sensitive, and can be implemented quickly to improve transit service in congested corridors. The program develops partnerships with local jurisdictions, roadway owners and transit agencies to design and implement Better Bus capital and operational investments.

In FY 2022-2023, TriMet selected a contractor to work on design and construction of Better Bus projects. Metro and TriMet also worked to update the previous ETC program criteria and schedules for Better Bus and met with jurisdictional partners to identify their priority projects. Completed ETC projects in FY 2022-2023 included SW Alder and E Burnside. These projects were constructed as part of the City of Portland's Rose Lane Project. By improving transit travel times and rider safety, they will support Metro's Climate Smart Strategy, adopted by the Joint Policy Advisory Committee on Transportation (JPACT) and the Metro Council in 2014, and Metro's Equity and Congestion goals.

In FY 2023-2024, the Better Bus program will evaluate and select projects for design and construction and begin initial design and implementation work on the first round of projects. The program will assess currently planned transportation projects in the region for their capacity to include Better Bus treatments to leverage already-planned work, reduce construction costs, and to distribute projects across a larger geography. The program will conduct systemwide analysis to consider integration of future FX corridors into the transit system, and also investigate opportunities to implement Better Bus projects benefiting areas where TriMet-identified equity transit lines and Metro-identified Equity Focus Areas overlap. Unlike the ETC program, Better Bus will include funding for project construction, possibly requiring a local match.

Key Project Deliverables / Milestones



FY 2023-24 Cost and Funding Sources

Requirements:		Resources:	
Personnel Services	\$ 198,293	Metro Direct Contribution	\$ 2,579,395
Materials & Services ¹	\$ 2,300,000		
Indirect Costs	\$ 81,102		
TOTAL	\$ 2,579,395	TOTA	AL \$ 2,579,395

_

¹The budgeted amount for Materials & Services includes potential costs for consultant activities.

Connecting First and Last Mile: Accessing Mobility through Transit Study

Staff Contact: Ally Holmqvist (ally.holmqvist@oregonmetro.gov)

Description

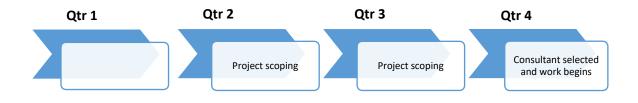
Providing high quality transit service across the region is a defining element of the 2040 Growth Concept, the long-range blueprint for shaping growth in our region. Expanding quality transit in our region is also key to achieving transportation equity, maintaining compliance with state and federal air quality standards and meeting greenhouse gas (GHG) reduction targets set by the State of Oregon.

In 2018 Metro adopted a comprehensive Regional Transit Strategy to help guide investment decisions to ensure that we deliver the transit service needed to achieve these outcomes. The high-capacity transit element of the strategy was updated as part of the 2023 Regional Transportation Plan (RTP) update, and additional work to complement that study to better plan for improved local access to the regional transit network was identified by local stakeholders as part of the RTP update.

Local transit service has long used smaller vehicles that range from vans and shuttles to small buses with fixed to flexible routes to fill the gap between traditional bus and rail services, as well as local destinations. An emerging trend in these types of services is using-ride-hailing and other new technologies to provide on-demand micro transit services.

This study will identify service and coordination gaps specific to the Metro region, especially in suburban areas of the region, document the range of potential solutions and explore innovative ways to improve transit access and convenience for users. This work will build upon local planning efforts (e.g., Transit Development Plans, Statewide Transportation Improvement Fund Plans) and be completed in close coordination with applicable jurisdictions and public transit service providers in the region and be supported by consultants. The project will conclude in late-2025 and recommendations carried forward for consideration in the 2027 RTP update.

Key Project Deliverables / Milestones



FY 2023-24 Cost and Funding Sources

Requirements:		Resources:		
Materials & Services ^{1 2}	\$ 256,000	Metro Direct Contribution		\$ 256,000
TOTAL	\$ 256,000		TOTAL	\$ 256,000

¹The budgeted amount for Materials & Services includes potential costs for consultant activities.

² As part of Metro's commitment to break down barriers that exclude Black, Indigenous, People of Color and other marginalized people from meaningful participation in our decision-making processes, this activity may include financial support (e.g. stipends) to defray costs of community member participation. These stipends are for community members who are not public sector employees and who are not otherwise receiving federal funding for their time.

Safe Streets and Roads for All (SS4A)

Staff Contact: Lake McTighe, lake.mctighe@oregonmetro.gov

Description

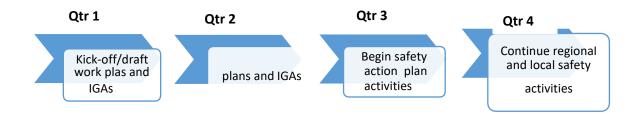
The Bipartisan Infrastructure Law (BIL) established the new Safe Streets and Roads for All (SS4A) discretionary program to fund regional, local, and Tribal initiatives through grants to prevent roadway deaths and serious injuries. More information on the program can be found here: https://www.transportation.gov/grants/SS4A.

With the SS4A grant, Metro will complete supplemental planning activities to benefit all jurisdictions in the MPO area. Additionally, Metro will administer grant funds to East Multnomah County (and cities, excluding Portland), Washington County, and the City of Tigard to complete safety action plans consistent with the SS4A guidelines, which will complement and support implementation of the adopted Regional Transportation Safety Strategy (2018). Regional and local program activities will be coordinated to share data, analysis, and engagement as appropriate.

Metro will use grant funds to develop enhanced data collecting and analysis, integrating FARS and speed data for use by cities, counties, and other stakeholders. Metro will work with the agencies listed above and other partners to develop a list of prioritized pedestrian crossing locations across the region for quick build, high-impact projects. The Metro supplemental planning activities and development of the local safety action plans will be based in best practices and using the Safe System approach to support achieving the region's adopted goal of zero traffic fatalities and serious injuries by 2035.

The county and city safety actions plans will be data-driven and focus on identifying near-term, effective strategies to address locally identified safety issues. Strategies include setting appropriate speed limits, applying proven countermeasures at intersections, addressing driver impairment and distraction, crosswalk visibility enhancements, and accessibility improvements. Inclusive, culturally-appropriate and meaningful engagement of communities and jurisdictional partners will be used throughout the planning process.

In FY 2022-23, Metro and partner agencies submitted a joint application and were awarded an SS4A grant. In the last quarter of FY 22-23 Metro began the process with FHWA to initiate an Intergovernmental Agreement for Metro activities and administered grant funds. And, as grant administrator, Metro began the process with East Multnomah County, Washington County, and the City of Tigard to develop work plans and Intergovernmental Agreements to complete the SS4A safety action plans.



FY 2023-24 Cost and Funding Sources

Requirements:		Resources:	
Personnel Services	\$ 139,629	SS4A (FTA Grant)	\$ 613,218
Materials & Services ^{1 2}	\$ 482,285	SS4A (FTA Grant) Match (Metro)	\$ 65,804 ³
Indirect Costs	\$ 57,108		

TOTAL \$ 679,022 TOTAL \$ 679,022

¹The budgeted amount for Materials & Services includes potential costs for consultant activities.

² As part of Metro's commitment to break down barriers that exclude Black, Indigenous, People of Color and other marginalized people from meaningful participation in our decision-making processes, this activity may include financial support (e.g. stipends) to defray costs of community member participation. These stipends are for community members who are not public sector employees and who are not otherwise receiving federal funding for their time.

³ In addition to the above Metro provided match, an additional \$87,500 of match is provided by Metro's grantees.

Economic Value Atlas (EVA) Implementation

Staff Contact: David Tetrick, David.tetrick@oregonmetro.gov

Description

Metro's Economic Value Atlas (EVA) establishes tools and analysis that align planning, infrastructure, and economic development to build agreement on investments to strengthen our economy. The EVA entered an implementation phase in FY 2019-2020 that included test applications among partner organizations and jurisdictions, refinements to the tool, and integration into agency-wide activities.

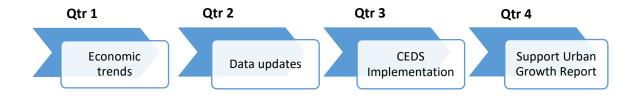
This is an ongoing program. In FY 2019-2020, the EVA tool provided new mapping and discoveries about our regional economic landscape, linked investments to local and regional economic conditions and outcomes and was actively used to inform policy and investment – it provides a foundation for decision-makers to understand the impacts of investment choices to support growing industries and create access to family-wage jobs and opportunities for all.

In FY 2020-2021, there were final tool refinements and the data platform was actively used to help visualize equitable development conditions in SW Corridor and the region, aligned with agency-wide data and planning projects, including the Columbia Connects and Planning for Our Future Economy projects.

In FY 2021-2022, Metro participated in a group of peer regions organized by The Brookings Institution for other regions to benefit from the EVA as a model for their applications and to share best practices. The EVA has informed the conditions assessment of the Comprehensive Economic Development Strategy, is being used similarly to support the Columbia Connects project, and was integrated into the Comprehensive Recovery Data dashboard under development by the Research Center.

In FY 2022-23, staff continued to share best practices with the peer group through its completion. The EVA was updated with new data and added functionality. The EVA supported data benchmarking in the Comprehensive Economic Development Strategy, and informed the Emerging Growth Trends, Regional Transportation Plan, and Urban Growth Report.

In FY 2023-24, staff will continue to share best practices with regions across the nation. The EVA will tie to regional benchmarking for the implementation of the Comprehensive Economic Development Strategy and will inform the economic analysis for the Urban Growth Report. The tool supports policy decisions on an ongoing basis.



Requirements:		Resources:	
Personnel Services	\$ 30,250	STBG	\$ 38,245
Indirect Costs	\$ 12,372	STBG Match (Metro)	\$ 4,377
TOTAL	\$ 42,622	TOTAL	. \$ 42,622

Regional Emergency Transportation Routes

Staff Contact: John Mermin, john.mermin@oregonmetro.gov

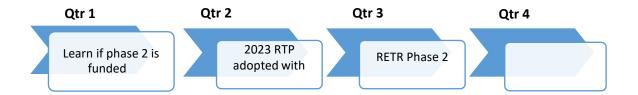
Description

Identified in Chapter 8 of the <u>2018 Regional Transportation Plan</u>, this project is a collaborative effort between public, private and non-profit stakeholders, co-led by the five-county, bi-state <u>Regional Disaster Preparedness Organization (RDPO)</u> and Metro to improve the safety and resiliency of the region's transportation system to natural disasters, extreme weather events and climate change.

From 2019 - 2021 the RDPO and Metro partnered to complete phase 1 of the project - updating the designated Regional Emergency Transportation Routes (RETRs) for the five-county Portland-Vancouver metropolitan region, which includes Clackamas, Columbia, Multnomah and Washington counties in Oregon and Clark County in Washington. The routes had not been updated since 2006.

A second phase of follow-on work is proposed for 2023-2026 to prioritize/tier the updated routes and develop operational guidance for route owners/operators. For more information on RETRs, please visit https://rdpo.net/emergency-transportation-routes.

In FY 2022-23, interim activities have been underway and will continue into FY 2023-24 to help prepare for phase 2. Metro is bringing the updated RETRs into the 2023 Regional Transportation Plan (RTP) update. RDPO has conducted additional technical analysis required before the launch of Phase 2, including updates to some public works facilities information, and an updated analysis of potential Cascadia earthquake impacts to RETRs. RDPO and Metro plan to leverage the recently developed Social Vulnerability Toolkit (SVT) to deliver a set of equity case studies (expected to be available in June 2023) looking at the Regional ETRs and how they serve specific vulnerable populations in the region. This work will help inform the wider application of SVT data in the Phase 2 process of tiering/prioritization and operational guidelines. RDPO submitted the Phase 2 project concept to its project pipeline in the fall of 2022 with an aim to secure federal funding through the Urban Areas Security Initiative (UASI) grant program to be available in the Spring of 2024.



Requirements:		Resources:	
Personnel Services	\$ 49,440	STBG	\$ 62,507
Indirect Costs	\$ 20,221	STBG Match (Metro)	\$ 7,154
TOTAL	\$ 69,661	TOTAL	\$ 69,661



Metro-Led Corridor/Area Planning

Investment Areas (Corridor Refinement and Project Development)

Staff Contact: Kelly Betteridge, kelly.betteridge@oregonmetro.gov

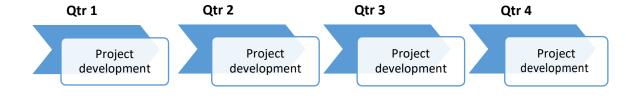
Description

Metro's Investment Areas program works with partners to develop shared investment strategies that help communities build their downtowns, main streets and corridors and that leverage public and private investments that implement the region's 2040 Growth Concept. Projects include supporting compact, transit-oriented development (TOD) in the region's mixed use areas, conducting multijurisdictional planning processes to evaluate high capacity transit and other transportation improvements, and integrating freight and active transportation projects into multimodal corridors.

The Investment Areas program completes system planning and develops multimodal projects in major transportation corridors identified in the Regional Transportation Plan (RTP) as well as developing shared investment strategies to align local, regional and state investments in economic investment areas that support the region's growth economy. It includes ongoing involvement in local and regional transit and roadway project conception, funding, and design. Metro provides assistance to local jurisdictions for the development of specific projects as well as corridor-based programs identified in the RTP. Metro works to develop formal funding agreements with partners in an Investment Area, leveraging regional and local funds to get the most return. This program coordinates with local and state planning efforts to ensure consistency with regional projects, plans, and policies.

In FY 2022-2023, Investment Areas staff have supported partner work on TV Highway, Better Bus, Columbia Connects, 82nd Ave, the Interstate Bridge Replacement Program, additional support for the Southwest Equitable Development Strategy, McLoughlin corridor, Sunrise Corridor visioning, mobility and transit capacity improvements across the region.

This is an ongoing program; staff will further refine the projects listed above as well as potentially identifying additional projects to further the goals identified for mobility corridors in our region.



FY 2023-24 Cost and Funding Sources

Requirements:		Resources:	
Personnel Services	\$ 427,071	STBG	\$ 383,519
Materials & Services	\$ 33,550	STBG Match (Metro)	\$ 43,896
Indirect Costs	\$ 174,672	Metro Direct	\$ 207,878
		Contribution	
TOTAL	\$ 635,293	TOTAL	\$ 635,293

Southwest Corridor Transit Project

Staff Contact: Michaela Skiles, Michaela. Skiles@oregonmetro.gov

Description

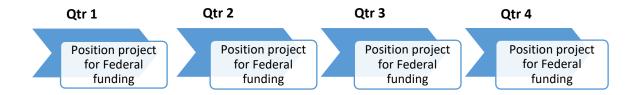
The Southwest Corridor Transit Project would extend the MAX light rail system to connect downtown Portland with southwest Portland, Tigard and Tualatin. The project is 11 miles long and includes 13 stations, new connections to regional destinations, and major enhancements to roadway, sidewalk, bike, transit and stormwater infrastructure. Program activities include environmental review and concurrence, collaborative project design, coordination on land use planning, and development of an equitable development strategy to protect and enhance housing options and jobs for all households.

The project supports local land use plans and zoning and is a key element to support the region's 2040 Growth Concept by allowing for compact development in regional town centers. The project advances 2018 RTP policy direction on vibrant communities, shared prosperity, transportation choices, healthy people and climate leadership. It provides progress on travel options and congestion, and is a model for incorporating equitable outcomes into transportation projects.

TriMet will design, build, operate and maintain the light rail. The project is guided by a steering committee composed of representatives from TriMet, ODOT, Metro, Washington County, Portland, Tigard, Tualatin and Durham, whose staff collaborate on project planning and design. Project planning and design (including the steering committee) were put on pause in late 2020 after the regional transportation funding measure did not pass.

In FY 2022-23 the project continued to work with the Federal Transit Administration on developing and publishing the Final Environmental Impact Statement, receiving associated federal approvals, and a Record of Decision. Metro and TriMet continue to work with partners to identify funding opportunities and potential paths forward for the project. This is an ongoing program. Please contact staff for more detail.

Metro is also continuing to work with the Southwest Corridor Equity Coalition to support the goals of the Southwest Corridor Equitable Development Strategy through a grant from FTA. These activities encompass the anticipated FY2023-24 costs for the project.



FY 2023-24 Cost and Funding Sources

Requirements:		Resources:	
Personnel Services	\$ 115,317	SW Corridor Equitable	\$ 630,000
		Dev. Strategy (FTA	
		Grant)	
Materials & Services ¹	\$ 630,000	SW Corridor Equitable	\$ 124,434
		Dev. Strategy (FTA	
		Grant) Match (Metro)	
Indirect Costs	\$ 47,165	Metro Direct	\$ 38,047
		Contribution	
TOTAL	\$ 792,482	TOTAL	\$ 792,482

¹The budgeted amount for Materials & Services includes potential costs for consultant activities.

Columbia Connects

Staff Contact: Kate Hawkins, kate.hawkins@oregonmetro.gov

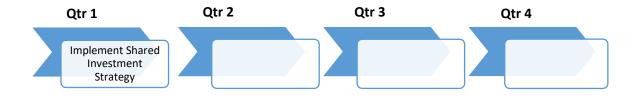
Description

Columbia Connects is a regional project with Oregon and Washington planning partners collaborating to unlock the potential for equitable development and programs which is made more difficult by infrastructure barriers, and state and jurisdictional separation.

Columbia Connects' purpose is to improve the economic and community development of a subdistrict of the region near the Columbia River, by developing a clear understanding of the economic and community interactions and conditions within this sub-district; the shared economic and community values of the region; the desired outcomes; and by creating strategies, projects, and programs, as well as an action plan to achieve these outcomes.

The Columbia Connects project is consistent with the Regional Transportation Plan (RTP) 2018 goals and 2040 Vision supporting a healthy economy that generates jobs and business opportunities, safe and stable neighborhoods, improved transportation connections for equity, efficient use of land and resources for smart growth and development, and opportunities for disadvantaged groups. The project is separate and complementary to the I- 5 Bridge Replacement Project. Columbia Connects will identify projects and programs that will strengthen bi-state connections and institutional partnerships with or without a bridge and high capacity transit project.

The project has resulted in a Columbia Connects Shared Investment Strategy that outlines specific opportunities for investment based on feasibility, effectiveness, equity, and project champions input. Projects and programs include test approaches and pilot projects aligned with the region's Comprehensive Economic Development Strategy. Based on the Strategy and coordination with partners, the partners will finalize and implement actions included in a Shared Investment Strategy, continuing to partner across state boundaries to establish agreements and commitments for implementation and ongoing coordination on resource acquisition.



FY 2023-24 Cost and Funding Sources

Requirements:		Resources:	
Personnel Services	\$ 57,511	STBG	\$ 72,711
Indirect Costs	\$ 23,522	STBG Match (Metro)	\$ 8,322
TOTAL	\$ 81,033	TOTAL	\$ 81,033

TV Highway Transit and Development Project

Staff Contact: Jessica Zdeb, jessica.zdeb@oregonmetro.gov

Description

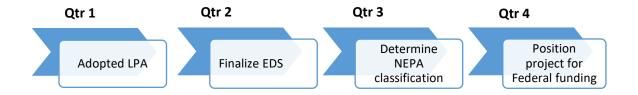
The Tualatin Valley (TV) Highway transit and development project creates a collaborative process with the surrounding communities and relevant jurisdictions to design high-capacity transit, specifically enhanced transit or Bus Rapid Transit (BRT) in the corridor, building on recent work undertaken by Washington County. It also brings together community to strategize future equitable development to disrupt inequitable historic patterns and counteract forces of gentrification when future transportation investments occur. It is a partnership between Metro and TriMet, ODOT, Washington County, Beaverton, Hillsboro, Cornelius and Forest Grove. The project consists of two elements: the equitable development strategy (EDS) and creation of a locally preferred alternative (LPA) transit design. Work on both parts of the project will continue into FY 2023-24.

The goal of the EDS is to minimize and mitigate displacement pressures within the corridor, particularly in high poverty census tracts where public investments may most affect property values. The EDS may identify additional housing needs, workforce development gaps and opportunities for residents, regulatory issues to be addressed particularly around land use and development, additional public investments, community-led development initiatives, and leadership training and education for residents. It is being guided by a coalition of community- based organizations (CBOs) that represent communities of color and other marginalized communities within the study area.

The transit LPA advances conceptual designs enough to apply for entry to Federal project development, which includes analysis of alternatives for roadway design, transit priority treatments, transit station design and station placement. This effort will be informed by a travel time and reliability analysis, coordination with ODOT as the roadway owner, and evaluation of implementation scenarios that identifies a feasible, eligible, and competitive transit project. The transit project evaluates the feasibility of using electric buses in the corridor. This work is guided by a Steering Committee that includes elected officials, agency leaders, and members of EDS coalition. Once the LPA is approved by Metro Council, further efforts with partners will continue advancing NEPA work and planning for funding of both project development and eventual project implementation.

This project supports the 2018 Regional Transportation Plan policy guidance on equity, safety, climate and congestion. It is coordinated with the implementation of the OTC Strategic Action Plan's Equity and Modern Transportation System goals. Typical project activities include coordinating and facilitating the project steering committee, jurisdictional partner staff meetings, and the community engagement program; stewarding creation of the equitable development strategy; and undertaking design work and analysis related to the locally preferred transit project.

Additional project information is available at: https://www.oregonmetro.gov/public-projects/tualatin-valley-highway-hope-grant



FY 2023-24 Cost and Fur	ndir	g Sources		
Requirements:			Resources:	
Personnel Services	\$	478,527	HOPE - TV Highway (FTA Grant)	\$ 121,922
Materials & Services ^{1 2}	\$	125,200	HOPE - TV Highway (FTA Grant) Match (Metro)	\$ 03
Indirect Costs	\$	195,718	TV Highway (FTA Grant – Flex Transfer)	\$ 220,839
			TV Highway (FTA Grant – Flex Transfer) Match (Metro)	\$ 03
			Metro Direct	\$ 216,684
			Contribution	
			Local Support	\$ 240,000
TOTAL	\$	799,445	TOTAL	\$ 799,445

¹ The budgeted amount for Materials & Services includes potential costs for consultant activities.

² As part of Metro's commitment to break down barriers that exclude Black, Indigenous, People of Color and other marginalized people from meaningful participation in our decision-making processes, this activity may include financial support (e.g. stipends) to defray costs of community member participation. These stipends are for community members who are not public sector employees and who are not otherwise receiving federal funding for their time.

³ Match amount provided in a previous fiscal year.

82nd Avenue Transit Project

Staff Contact: Elizabeth Mros-O'Hara, elizabeth.mros-ohara@oregonmetro.gov

Description

Metro Regional Government, in partnership with the City of Portland, TriMet, Clackamas County and ODOT is leading a collaborative process to complete an alternatives analysis, develop a conceptual transit design, and analyze travel time and reliability, to advance a bus rapid transit (BRT) on the 82nd Avenue Corridor. Over FY2022-23, the project has developed a coordination strategy; developed a committee structure to coordinate across jurisdictions and include community feedback in decision making, developed goals and objectives; conducted design, traffic, and transit analysis; and begun to develop transit concepts for consideration. In addition, Metro has worked to support the community efforts of the community coalition to develop an equitable development strategy.

This work will continue to be coordinated with community partners and will leverage TriMet's Division Transit Project and the City of Portland's Building a Better 82nd Avenue Program to improve safety and livability on the corridor into F7 2023-24. The project consists of two elements: the locally preferred alternative (LPA) transit concept and the equitable development strategy (EDS).

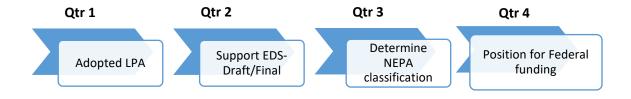
The goal of the EDS is to provide a table for the community to identify their priorities to minimize and mitigate displacement pressures and enhance the community in ways that are outside of but related to a major investment in a transit project and support for their efforts. The EDS is community led with technical support from Metro staff and potential grants. As part of the EDS, the community may identify priorities related to housing, greenspaces and trees, workforce development, additional public investments, community-led development initiatives, and leadership training and education for residents. These items are still being determined.

The transit LPA will identify the transit concept to serve the 82nd Avenue corridor. The concept will be developed to reflect community feedback and direction of the project steering committee. Based on the LPA, conceptual designs will be advanced enough to apply for entry into Federal project development, includes analysis of roadway design, transit priority treatments, transit station design and station placement. This effort will be informed by a travel time and reliability analysis; coordination with ODOT, Portland, and potentially the Port of Portland as the roadway owners; and evaluation of implementation scenarios that identifies a feasible, eligible, and competitive transit project. In particular, the transit project will need to be closely coordinated with the Building a Better 82nd Avenue Program led by the City of Portland that is improving the roadway for seven miles of the transit alignment. The transit analysis is guided by a Steering Committee that includes elected officials, agency leaders, and members of the EDS community coalition. Once the LPA is approved by local jurisdictions and Metro Council, further efforts with partners will continue advancing NEPA work and planning for funding of both project development and eventual project implementation.

This project supports the 2018 Regional Transportation Plan policy guidance on equity, safety, climate and congestion. It is coordinated with jurisdictional partners and in particular the Building a Better 82nd Avenue program improvements and planning. Typical project activities include coordinating and facilitating the project steering committee, jurisdictional partner staff meetings, community

engagement; stewarding creation of the equitable development strategy; and undertaking design work and traffic and transit analysis related to the locally preferred transit project.

Additional project information is available at: https://www.oregonmetro.gov/public-projects/82nd-avenue-transit-project



FY 2023-24 Cost and Fur	ndin	g Sources		
Requirements:			Resources:	
Personnel Services	\$	566,913	STBG	\$ 312,972
Materials & Services ^{1 2}	\$	457,500	STBG Match (Metro)	\$ 35,821
Indirect Costs	\$	231,867	Metro Direct	\$ 707,487
			Contribution	
			Local Support	\$ 200,000
TOTAL	\$	1,256,280	TOTAL	\$ 1,256,280

¹ The budgeted amount for Materials & Services includes potential costs for consultant activities.

² As part of Metro's commitment to break down barriers that exclude Black, Indigenous, People of Color and other marginalized people from meaningful participation in our decision-making processes, this activity may include financial support (e.g. stipends) to defray costs of community member participation. These stipends are for community members who are not public sector employees and who are not otherwise receiving federal funding for their time.



Metro Administration & Support

MPO Management and Services

Staff Contact: Tom Kloster (tom.kloster@oregonmetro.gov)

Description

The Metropolitan Planning Organization (MPO) Management and Services program is responsible for the overall management and administration of the region's responsibilities as a federally-designated MPO. These responsibilities include:

- creation and administration of the annual Unified Planning Work Program (UPWP)
- procurement of services
- contract administration
- federal grants administration
- federal reporting
- annual self-certification for meeting federal MPO planning requirements
- periodic on-site certification reviews with federal agencies
- public participation in support of MPO activities
- convening and ongoing support for MPO advisory committees

As an MPO, Metro is regulated by Federal planning requirements and is a direct recipient of Federal transportation grants to help meet those requirements. Metro is also regulated by State of Oregon planning requirements that govern the Regional Transportation Plan (RTP) and other transportation planning activities. The purpose of the MPO is to ensure that Federal transportation planning programs and mandates are effectively implemented, including ongoing coordination and consultation with state and federal regulators.

Together, the Metro Council and the Joint Policy Advisory Committee on Transportation (JPACT) serve as the MPO board for the region in a unique partnership that requires joint action on all MPO decisions. The Transportation Policy Alternatives Committee (TPAC) serves as the technical body that works with Metro staff to develop policy alternatives and recommendations for JPACT and the Metro Council.

As the MPO, Metro is also responsible for preparing the annual Unified Planning Work Program (UPWP), the document you are holding in your hands now, and that coordinates activities for all federally funded planning efforts in the Metro region.

Metro also maintains the following required intergovernmental agreements (IGAs) and memorandums of understanding (MOUs) with local on general planning coordination and special planning projects:

- ODOT/Metro Local Agency Master Certification IGA and Quality Program Plan (effective through June 30, 2023)
- 4-Way Planning IGA with ODOT, TriMet and SMART (effective through June 30, 2024)
- SW Regional Transportation Council (RTC) MOU (effective through June 30, 2024)
- Oregon Department of Environmental Quality MOU (effective through March 7, 2023)

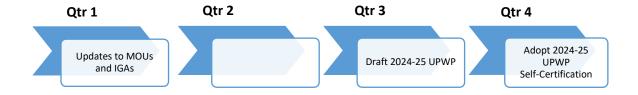
Metro also administers the delivery of projects which were initially allocated federal dollars but swapped for local monies through the Intergovernmental Agreement Fund Management program. This program creates efficiencies by reducing the number of smaller-scale projects undergoing the federal aid process and supports flexibility in project development and regional planning studies not funded with federal dollars.

Metro belongs to the Oregon MPO Consortium (OMPOC), a coordinating body made up of representatives of all eight Oregon MPO boards, and Metro staff also collaborates with other MPOs and transit districts in quarterly staff meetings districts convened by ODOT. OMPOC is funded by voluntary contributions from all eight Oregon MPOs.

Metro continues to work with our federal partners to implement the 2020 federal certification review, including an ongoing work program and timeline for addressing corrective actions and recommendations identified in the review. Metro tracks progress on this work in our annual self-certification as part of adopting the UPWP.

Key Project Deliverables / Milestones

The primary deliverables include annual updates to MOUs and IGAs, as needed, development and adoption of the UPWP and self-certification with federal planning requirements. Ongoing administrative deliverables include administration of contracts, coordinating, leading and documenting TPAC and JPACT meetings and required federal reporting.



FY 2023-24 Cost and Funding Sources

Requirements:			Resources:	
Personnel Services	\$ 31	.8,162	PL	\$ 420,701
Materials & Services ¹	\$ 45	,600	PL Match (ODOT)	\$ 48,151
Indirect Costs	\$ 13	0,128	Metro Direct	\$ 25,038
			Contribution	
TOTAL	49	3,890	TOTAL	\$ 493,890

¹As part of Metro's commitment to break down barriers that exclude Black, Indigenous, People of Color and other marginalized people from meaningful participation in our decision-making processes, this activity may include financial support (e.g. stipends) to defray costs of community member participation. These stipends are for community members who are not public sector employees and who are not otherwise receiving federal funding for their time.

Civil Rights and Environmental Justice

Staff Contact: Clifford Higgins, clifford.higgins@oregonmetro.gov

Description

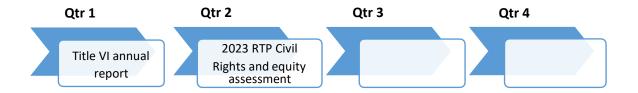
Metro's transportation-related planning policies and procedures respond to mandates in Title VI of the 1964 Civil Rights Act and related regulations; Section 504 of the 1973 Rehabilitation Act and Title II of the 1990 Americans with Disabilities Act; the federal Executive Order on Environmental Justice; the United States Department of Transportation (USDOT) Order; the Federal Highway Administration (FHWA) Order; Goal 1 of Oregon's Statewide Planning Goals and Guidelines and Metro's organizational values of Respect and Public Service.

The Civil Rights and Environmental Justice program works to continuously improve practices to identify, engage and improve equitable outcomes for historically marginalized communities, particularly communities of color and people with low income, and develops and maintains processes to ensure that no person be excluded from the participation in, be denied the benefits of, or be otherwise subjected to discrimination on the basis of race, color, national origin, sex, age or disability.

This is an ongoing program. Typical activities include receiving, investigating and reporting civil rights complaints against Metro and its sub-recipients; conducting benefits and burdens analysis of investments and decisions to ensure that the burdens do not fall disproportionately on the region's underserved populations; conducting focused engagement with communities of color, persons with limited English proficiency and people with low income for transportation plans and programs, providing language resources, including translation of vital documents on the Metro website for all languages identified as qualifying for the Department of Justice Safe Harbor provision, providing language assistance guidance and training for staff to assist and engage English language learners.

In Q2 FY2022-23, Metro updated its Title VI Plan. In Q3 FY2022-23, Metro performed a Civil Rights and equity assessment on the 2024-27 Metropolitan Transportation Improvement Program. In Q1 and Q2 FY2022-23, Metro established its Accessibility Program, including an annual budget of \$95,000 and two FTE, responsible for fulfilling ADA Title II and Rehabilitation Act Section 504 responsibilities. In Q2 FY2022-23, it completed its Self Assessment and Transition Plan focused Metro programs (Metro is implementing the MRC accessible facility plan). In Q3 FY2022-23, Metro established the Accessibility Advisory Committee, a 15-member body comprised of community members who identify as people with disabilities.

Key Project Deliverables / Milestones



FY 2023-24 Cost and Funding

Note: Civil Rights and Environmental Justice costs are part of Metro's central communications department and are allocated through Metro's cost allocation plan.

Data Management and Visualization

Staff Contact: Cindy Pederson, cindy.pederson@oregonmetro.gov

Description

Metro's Data Resource Center (DRC) provides Metro and the region with technical services including data management, visualization, analysis, application development and systems administration. The DRC collaborates with Metro programs to support planning, modeling, forecasting, policymaking, resiliency and performance measurement activities.

The DRC's work in FY 2023-24 will span all of these disciplines. In the fields of data management and analytics, the DRC will provide technical expertise and data visualization products for Regional Transportation Planning, including continued work on the 2023 Regional Transportation Plan Update, the Metropolitan Transportation Improvement Program, Performance Measures, and the Transportation Data Program. The Demographics and Equity Team will continue implementing the department's Equity Analytics Strategy and reaching out to Community Based Organizations to review data and analysis.

The DRC develops applications and provides systems administration for a variety of tools. Recent examples are the Crash Map, a tool for the analysis of transportation safety data, the High Injury Corridors dashboard that displays areas with the most collisions, and the Social Vulnerability Explorer, which allows users to explore metrics representing Portland metropolitan area communities' barriers to emergency services and programs before, during and after disasters.

In addition, the Data Management and Visualization program will support and expand its geospatial technology platform through system upgrades to increase maintainability and usability, as well as by providing interactive map applications. The program will also provide GIS and Power BI governance for the agency to standardize data maintenance and distribution.

The DRC will continue adding value relevant to Metro's MPO functions via the Regional Land Information System (RLIS) by maintaining publishing data on a continual basis. RLIS Live includes quarterly updates to transportation datasets such as street centerlines, sidewalks, trails, and public transit routes; annual updates to crash data and vehicle miles traveled; and continued work on emergency transportation route data and their incorporation into online applications. Demographic and land use data included in RLIS, such as the American Community Survey, zoning plans and vacant land inventory, also inform transportation planning. Through RLIS, the DRC provides essential data and technical resources to Metro programs, such as Safe Routes to Schools and the State of Safety Report, and partner jurisdictions throughout the region.

RLIS, Metro's Geographic Information System (GIS), is an on-going program with a 30+ year history of being a regional leader in GIS and providing quality data and analysis in support of Metro's MPO responsibilities.



FY 2023-24 Cost and Fu	ndir	ng Sources		
Requirements:			Resources:	
Personnel Services	\$	1,168,377	5303	\$ 341,177
Materials & Services ¹	\$	490,300	5303 Match (Metro)	\$ 39,049
Indirect Costs	\$	477,866	STBG	\$ 201,893
			STBG Match (ODOT)	\$ 23,108
			Metro Direct	\$ 1,531,317
			Contribution	17
TOTAL	. \$	2,136,543	TOTAL	\$ 2,136,543

Land Use and Socio-Economic Modeling Program

Staff Contact: Matt Bihn, matt.bihn@oregonmetro.gov

Description

The Land Use and Socio-Economic Modeling Program assembles historical data and develops future forecasts of population, land use, and economic activity that support Metro's regional transportation planning and transportation policy decision-making processes. The forecasts are developed for various geographies, ranging from regional (MSA) to Transportation Analysis Zone (TAZ) level, and across time horizons ranging from 20 to 50 years into the future. The Land Use and Socio-Economic Modeling Program also includes activities related to the continued development of the analytical tools and models that are applied to produce the abovementioned forecasts.

Long-range economic and demographic projections are regularly updated to incorporate the latest observed changes in demographic, economic, and real estate development conditions. Metro staff rely on the forecasts to study transportation corridor needs, formulate regional transportation plans, analyze the economic impacts of potential climate change scenarios, and to develop land use planning alternatives. This work creates the key inputs (i.e., population, housing, jobs) for the analytical tools (e.g., travel demand model) that are used to carry out federal transportation planning requirements and support regional transportation planning process and project needs.

The resources devoted to the development and maintenance of the Metro's core forecast toolkits are critical to Metro's jurisdictional and agency partners to do transportation planning and transportation project development. Local jurisdictions across the region rely on the forecast products to inform their comprehensive plan and system plan updates. Because the modeling toolkit provides the analytical foundation for informing the region's most significant decisions, ongoing annual support acts to leverage significant historical investments and to ensure that the analytical tools are always ready to fulfill the project needs of Metro's partners. The analytical tools are also a key source of data and metrics used to evaluate the region's progress toward meeting its equity, safety, climate, and congestion goals. This is an ongoing program.

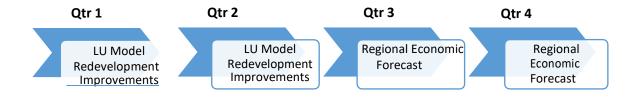
Work completed (July 2022 – June 2023):

- Regional Economic Forecast Updates
- Ongoing Mapping & Data Analytics of Census 2020 Data (flow basis)
- Ongoing Maintenance of Land Development Monitoring System
- Update of Vacant Lands Inventory

Work to be initiated/continued/completed (July 2023 – June 2024):

- Land Use Model Improvements
 - Update Regional Zone Class Look-up Tables for Estimating Regional Supply (conform with OR HB 2001 regulations)
 - Update Building Classifications (conform with OR HB 2001 regulations)
 - Revise Pro-Forma-based Approach to Forecasting Redevelopment Supply (conform with OR HB 2001)
 - Create New Buildable Land Model / Inventory Approach (conform with HB 2001 regulations)

- Develop of a New Land Use Model Platform to Replace MetroScope (multi-year)
- Develop New Regional Economic Forecast (2024 -2044) to Replace Existing 2018 2038
 Forecast
 - Update / revise Population, Housing, Migration & Vital Statistics (up through 2020 Census)
 - Update / revise Employment data (i.e., BLS, BEA, Census data inputs)
 - o Re-estimate Regional Economic Model Equations as needed
 - o Assess / recalibrate Regional Economic Model Forecast Performance
- Analysis/Application of Census 2020 Data



FY 2023	-24 Cost	and Fun	ding 9	Sources
1 1 2023	-とマ しじろし	and I an	MILIE	Judices

Requirements:		Resources:		
•				
Personnel Services	\$ 170,005	5303	Ş	248,989
Materials & Services ¹	\$ 137,950	5303 Match (Metro)	\$	28,498
Indirect Costs	\$ 69,532	Metro Direct	\$	100,000
		Contribution		
TOTAL	\$ 377.487	TOTAL	Ś	377.487

Travel Model Program

Staff Contact: Matt Bihn, matt.bihn@oregonmetro.gov

Description

The Travel Model Program is a coordinated portfolio of projects and tasks devoted to the continued development and maintenance of the core analytical toolkit used to inform and support regional transportation policy and investment decision-making. Individual elements of the toolkit include:

- Trip-based Travel Demand Model
- Activity-based Travel Demand Model (CT-RAMP, ActivitySim)
- Freight Travel Demand Model
- Bicycle Route Choice Assignment Model
- Multi-Criterion Evaluation Tool (Benefit/Cost Calculator)
- Housing and Transportation Cost Calculator
- FTA Simplified Trips On Project Software (STOPS)
- Dynamic Traffic Assignment Model
- VisionEval Scenario Planning Tool

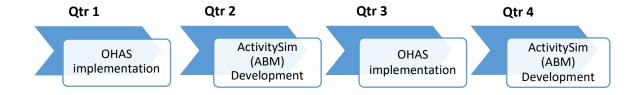
The resources devoted to the development and maintenance of the travel demand modeling toolkit are critical to Metro's jurisdictional and agency partners. Because the modeling toolkit provides the analytical foundation for evaluating the region's most significant transportation projects, ongoing annual support acts to leverage significant historical investments and to ensure that the modeling toolkit is always ready to fulfill the project needs of Metro's partners. The modeling toolkit is also a key source of data and metrics used to evaluate the region's progress toward meeting its equity, safety, climate, and congestion goals. This is an ongoing program.

Work completed (July 2022 – June 2023):

- Travel Demand Calibration/Validation to 2020 Base Year Conditions for RTP Application
 - o Release New Model Version and Finalize Validation Report
- Activity-based Travel Demand Model (i.e., ActivitySim) Development
 - Update Population Synthesizer (i.e., PopSim)
 - o Refine MAZs/TAZs, Networks
 - o Initial Calibration, Reasonableness Checking, and Region-Specific Customization
- DTA Model Development and Application in Support of Regional Pricing Studies
- Freight Model Dashboard Validation and Application
- Mobility Policy Update Metric Application
- Oregon Household Activity Survey Implementation, Spring 2023

Work to be initiated/continued/completed (July 2023– June 2024):

- Completion of Oregon Household Activity Survey, Fall 2023
- Activity-based Travel Demand Model (i.e., ActivitySim) Development
 - Initial Statewide Estimation of ActivitySim model using OHAS results
 - o Porting of Statewide Estimation of ActivitySim model to Portland region
 - o Further refinement of networks, land use, and other inputs to ActivitySim model



FY 2023-24 Cost and Fu	nding Sources		
Requirements:		Resources:	
Personnel Services	\$ 391,821	5303	\$ 88,247
Materials & Services ¹	\$ 185,600	5303 Match (Metro)	\$ 10,100
Indirect Costs	\$ 160,255	Metro Direct	\$ 389,329
		Contribution	
		Local Support	\$ 250,000
TOTAL	. 737,676	TOTAL	\$ 737,676

Oregon Household Travel and Activity Survey Program

Staff Contact: Joe Broach, joe.broach@oregonmetro.gov

Description

Transportation analysts, planners, and decision-makers depend on periodic travel surveys to provide a reliable "snapshot" of current household travel behavior reflected through changing population, demographic, and travel trends. Surveys provide a comprehensive picture of personal travel behavior that is lacking in other data sources, such as the Census. Data collected through surveys are also critical for updating and improving travel demand models, the foundational analytical tool used to support regional transportation planning activities.

Through the Oregon Statewide Modeling Collaborative (OMSC), Metro partners with ODOT, the members of the Oregon MPO Consortium and the Southwest Washington Regional Council to conduct a statewide survey, both to share costs and to provide a statewide data set with broader applications and more consistency than would be possible if each of these partners were to conduct survey efforts independently.

The current household survey project is structured around three major phases:

- Phase I Scoping (October 2021 December 2021)
- Phase II Survey Design (January 2022 Sep 2022)
- Phase III Survey Implementation (Data Collection to begin Spring 2023, FY 2022-2023, and continue through Spring 2024, FY 2023-2024)

The survey data will be critical for policy and decision-makers across the state. It will be used in the development of a variety of MPO and statewide trip-based and activity-based travel models throughout Oregon, including models in the Portland/Vancouver, WA area and other Oregon metropolitan and non-metropolitan areas. It will also support the development of integrated land use economic transportation models being developed by ODOT.

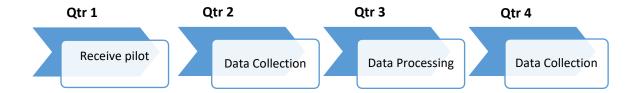
Work completed (July 2022 – June 2023):

- Procurement and contracting
- Scoping/design/testing, including equity focus groups
- Partner engagement
- Survey pilot and initial data collection

Anticipated work (July 2023 - June 2024):

- Sampling strategy adjustments based on Spring 2023 survey pilot
- Receive initial survey data
- Fall 2023 and Spring 2024 data collection

Key Project Deliverables / Milestones



FY 2023-24 Cost and Funding Sources

Requirements:		Resources:	
Personnel Services	\$ 93,777	5303	\$ 118,562
Indirect Costs	\$ 38,355	5303 Match (Metro)	\$ 13,570
TOTA	L 132.132	TO	OTAL \$ 132,132

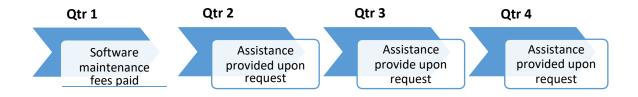
Technical Assistance Program

Staff Contact: Matt Bihn, matt.bihn@oregonmetro.gov

Description

US Department of Transportation protocols and procedures require the preparation of future year regional travel forecasts to analyze project alternatives. The Technical Assistance Program provides transportation data and travel modeling services for projects that are of interest to local partner jurisdictions. Clients of this program include regional cities and counties, TriMet, the Oregon Department of Transportation, the Port of Portland, private sector businesses, and the general public.

Client agencies may also use funds from this program to purchase and maintain copies of the transportation modeling software used by Metro. An annual budget allocation defines the amount of funds available to each regional jurisdiction for these services, and data and modeling outputs are provided upon request. This is an ongoing program.



FY 2023-24 Cost and Funding Sources						
Requirements:			Resources:			
Personnel Services	\$	44,421	STBG	\$	88,464	
Materials & Services	\$	36,000	STBG Match (Metro)	\$	10,125	
Indirect Costs	\$	18,168				
TOTAL	\$	98,589	TOTAL	\$	98,589	



State-Led Transportation Planning of Regional Significance

ODOT – Development Review

Staff Contact: Neelam Dorman, Neelam.Dorman@ODOT.oregon.gov

Description

Oregon Department of Transportation (ODOT) reviews local land use actions and participates in development review cases when those actions may have safety or operational impacts (for all modes of travel) on the state highway system, or if they involve access (driveways) to state roadways. ODOT staff work with jurisdictional partners and applicants/developers. Products may include written responses and/or mitigation agreements. This work also includes review of quasi-judicial plan amendments, code and ordinance text amendments, transportation system plan amendments, site plans, conditional uses, variances, land divisions, master plans/planned unit developments, annexations, urban growth boundary expansions and recommendations for industrial land site certifications. ODOT also works to ensure that long-range planning projects integrate development review considerations into the plan or implementing ordinances, so that long-range plans can be implemented incrementally over time.

In a typical fiscal year, Region 1 staff review of over 2,000 land use actions, with approximately 200 written responses and 100 mitigation agreements.

Qtr 1	Qtr 2	Qtr 3	Qtr 4	
Ongoing response letters, mitigation agreements				

FY 2023-24 Cost and Funding Sources				
Requirements: (Est.) Personnel	\$ 450,000	Federal grant	\$ 403,785	
Services Materials & Services	\$ 0	Local Match	\$ 46,215	
TOTAL	\$ 450,000	TOTAL	\$ 450,000	

ODOT – Transportation and Growth Management

Staff Contact: Neelam Dorman, Neelam.Dorman@ODOT.oregon.gov

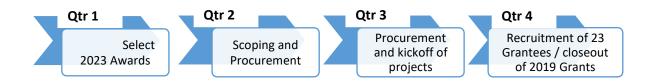
Description

The Transportation and Growth Management (TGM) program is a partnership between the Oregon Department of Land Conservation and Development and Oregon Department of Transportation. The program helps governments across Oregon with skills and resources to plan for long-term, sustainable growth in their transportation systems in line with other planning for changing demographics and land uses. TGM encourages governments to take advantage of assets they have, such as existing urban infrastructure, and walkable downtowns and main streets. The Goals of the program are:

- 1. Provide transportation choices to support communities with the balanced and interconnected transportation networks necessary for mobility, equity, and economic growth
- 2. Create communities composed of vibrant neighborhoods and lively centers linked by convenient transportation
- 3. Support economic vitality by planning for land uses and the movement of people and goods
- 4. Save public and private costs with compact land uses and well-connected transportation patterns
- 5. Promote environmental stewardship through sustainable land use and transportation planning

TGM is primarily funded by federal transportation funds, with additional staff support and funding provided by the State of Oregon. ODOT Region 1 distributes approximately \$650 - \$900 Thousand annually to cities, counties and special districts within Hood River and Multnomah counties plus the urban portions of Clackamas and Washington County. Grants typically range from \$100,000 to \$300,000 and can be used for any combination of staff and consulting services. ODOT staff administer the grants alongside a local agency project manager.

Key Project Deliverables / Milestones



FY 2023-24 Cost and Funding Sources

Requirements: (Est.)		Resources:	
Personnel	\$ 100,000	Federal grant	\$ 852,435
Services			
Materials & Services	\$ 850,000	Local Match	\$ 97,565
TOTAL	\$ 950,000	TOTAL	\$ 950,000

ODOT Region 1 Active Transportation Strategy

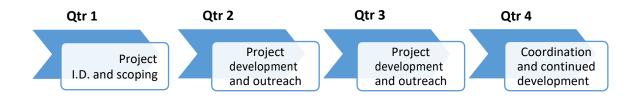
Staff Contact: Kristen Stallman, Kristen.Stallman@odot.oregon.gov

Description

Refine and update the Oregon Department of Transportation Active Transportation Needs Inventory (ATNI) enabling ODOT Region 1 to identify gaps and deficiencies among sidewalks and bike facilities in the system and support conceptual planning of projects that increase biking, walking and access to transit including ADA conformance. This data can be referenced across all disciplines and ODOT teams to elevate biking and walking facilities in scoping and program development activities. Primary activities include project identification, scoping for identified needs and gaps, and pairing improvements projects with relevant funding sources to maximize the inclusion of active transportation needs and costs in planning and project development as a proactive rather than reactive effort. ATNI also complements the implementation of ODOTs Blueprint for Urban Design guidance on best practices for enhancing livability on the arterial highway network.

Education and outreach efforts in coordination with ODOT Region 1 Planning & Development, ODOT Office of Civil Rights, ODOT's Ped Bike Program, ODOT Traffic Safety and Safe Routes to School, will engage partner agencies and community members in identifying needs and solutions sooner in the planning and project delivery timeline.

The Oregon Transportation Plan set a goal of completing the state biking and walking network by 2030. The 2016 Statewide Bicycle and Pedestrian Plan and accompanying Implementation Plan establish a framework for pursuing this long-term goal.



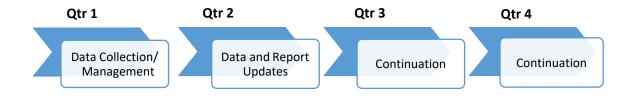
FY 2023-24 Cost and Funding Sources					
Requirements:			Resources:		
Personnel	\$	200,000	Federal grant	\$	224,325
Services					
Materials & Services	\$	50,000	Local Match	\$	25,675
TOTAL	L	250.000	TOT	AL Ś	250.000

ODOT Region 1 Systems Analysis and Technical Assistance

Staff Contact: Kristen Stallman, Kristen.Stallman@odot.oregon.gov

Description

In recent years, the Oregon Department of Transportation (ODOT) has produced several atlas-style documents to support the planning, programming and development of transportation investments around the region. These include the Interchange Atlas, Corridor/Traffic Performance Report, COVID Traffic Reports and Active Traffic Management Study. Every year, the data underlying these studies requires management and upkeep. The purpose of these projects is to ensure that ODOT and its partners always have up to date and useful data available. These efforts provide technical assistance, updates and refinements to important reference data sets and documents.



FY 2023-24 Cost and Funding Sources					
Requirements:			Resources:		
Personnel	\$	187,500	Federal grant	\$	336,488
Services					
Materials & Services	\$	187,500	Local Match	\$	38,513
TOTAL		375,000	TOTA	L \$	375,000

ODOT Region 1 Planning for Operations

Staff Contact: Kristen Stallman, Kristen.Stallman@odot.oregon.gov

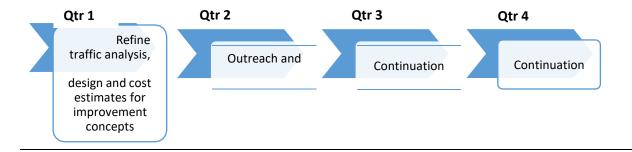
Description

The Oregon Department of Transportation (ODOT) seeks to leverage its work program investments in diagnosing bottlenecks and developing a strategy for active traffic management (ATM). This project will seek to identify and plan for project investments that support Transportation System Management and Operations (TSMO) on highways throughout the region. These investments are meant to improve safety and efficiency for all users of the transportation system.

ODOT also works to identify and prioritize investment opportunities where the Transportation System Management and Operations (TSMO) can improve safety and efficiency; collaborate with local and regional agencies to find and implement cost-effective TSMO investments; enhance ODOT's ability to support local planning efforts with respect to planning for operations; and support the regional Congestion Management Process and compliance with federal performance-based planning requirements, consistent with the ODOT-Metro agreement's identification of opportunities to coordinate, cooperate and collaborate.

Identification of safety and efficiency improvements through planning for operations includes identifying investment opportunities that are focused on improving safety for all users of the transportation system, as well as improving efficiency, which can lead to improvements in congested conditions and climate impacts, which is consistent with 2018 RTP policy guidance related to safety, congestion and climate change. In FY 2023-24 work will focus on refining traffic analysis, planning level design and cost estimates for improvement concepts.

Key Project Deliverables / Milestones



FY 2022-23 Cost and Funding Sources

Requirements:		Resources:	
Personnel	\$ 100,000	Federal grant	\$ 269,190
Services			
Materials & Services	\$ 200,000	Local Match	\$ 30,810
TOTAL	\$ 300,000	TOTAL	\$ 300,000

ODOT I-5 Boone Bridge Seismic Enhancement and Interchange Improvement Project

Staff Contact: Amy Jones, Amy.Jones@ODOT.Oregon.Gov

Description

At the direction of the 2019 Oregon Legislature, the Oregon Department of Transportation (ODOT) conducted a study to determine the best approach for addressing congestion, safety and the seismic resiliency of Interstate 5 in the vicinity of the Boone Bridge. Based on the results of the study, it is recommended to proceed with the bridge replacement option to achieve the planned operational upgrades and seismic resiliency.

In 2021, the Oregon Transportation Commission allocated \$3.7M for the Planning Phase.

In FY 2022-23 the Boone Bridge project selected a consultant team to complete the Planning and Environmental Linkages ("PEL") process and began coordination for this work. The PEL phase will be completed before conducting the National Environmental Policy Act (NEPA) process.

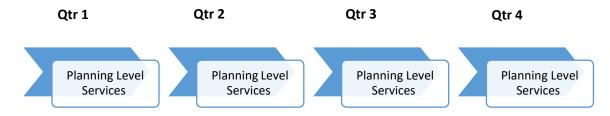
In FY 2023-24, the project will continue the PEL process, which will include conceptual design, public involvement, transportation planning and analysis (i.e. travel patterns, demand), traffic engineering analysis, land use analysis and other related consulting and technical advising services. The PEL process for Boone Bridge will be focused on planning-level analysis and coordination that will lead into NEPA. Further analysis will be completed to refine project costs, advance project design, determine bicycle, pedestrian, and public transportation access, conduct stakeholder engagement, develop and integrate an equity framework, evaluate land use impacts, coordinate with Regional Mobility Pricing Project analysis, determine the NEPA class of action, and prepare the purpose and need statement. This phase of the work is anticipated to be completed in FY 2024-2025. ODOT staff will consult with regional partners throughout this phase on travel demand and land use.

The next phase of work and associated costs will be outlined in the FY 2024-2025 UPWP.

Additional details for the project including previous studies can be found on the project website: Oregon Department of Transportation: Project-Details: Projects: State of Oregon

Key Project Deliverables / Milestones

TOTAL \$ 3,700,000



FY 2023-24 Cost and Funding Sources							
Requirements:		Resources:					
Personnel	\$ 2,000,000	Federal grant	\$ 2,960,000				
Services							
Materials & Services	\$ 1,700,000	Local Match	\$ 740,000				

TOTAL \$ 3,700,000

Clackamas Connections Integrated Corridor Management

Staff Contact: Scott Turnoy, Scott.TURNOY@odot.oregon.gov

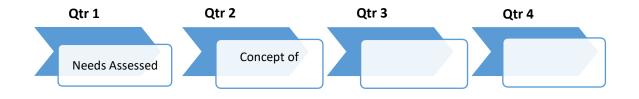
Description

The Clackamas Connections Integrated Corridor Management (ICM) project will develop a Concept of Operations based on Transportation System Management and Operations (TSMO) strategies around better traveler information, smarter traffic signals and efficient incident response to increase reliability. ICM results in a shared Concept of Operations that integrates agencies operationally, institutionally and technologically. This project is funded through Metro's regional TSMO program and relates to the 2021 TSMO Strategy which stems from 2018 RTP Goal 4, Reliability and Efficiency utilizing demand and system management strategies. This project generates recommended action for several corridors, predominantly in Clackamas County, consistent with safety, equity and climate policies.

Corridors subject to the initial phase of needs analysis are expected to include, but are not limited to, sections of Interstate 5 and along Interstate 205, Wilsonville Road, Elligsen Road, Stafford Road, 65th Avenue, Borland Road, Willamette Falls Drive, 82nd Drive/Avenue, McLoughlin Boulevard (OR 99E) and OR 224 in Clackamas County. The project will be beneficial for freight drivers as they make route decisions to reach destinations in the region and beyond. It will also make use of the region's transit investments, improving operations by integrating Intelligent Transportation Systems (ITS).

This project will begin during the second quarter of FY 2022-23 and will extend to the 2nd quarter of FY 2023-24. The project will engage a broad group of stakeholders starting with operator agencies such as TriMet, ODOT, and cities and counties within the study area and others.

Key Project Deliverables / Milestones



FY 2023-24 Cost and Fun	din	g Sources			
Requirements:			Resources:		
Personnel	\$	70,000	Federal grant		\$ 200,000
Services					
Materials & Services	\$	150,891	Local Match		\$ 22,891
TOTAL	\$	220,891	TO	OTAL	\$ 220,891

Westside Multimodal Improvements Study

Staff Contact: Stephanie Millar, Stephanie.l.millar@odot.oregon.gov

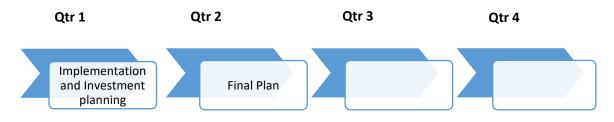
Description

The Oregon Department of Transportation (ODOT) and Metro are co-managing the Westside Multimodal Improvements Study and working in collaboration with local agency partners and the community to identify transportation needs, challenges, and opportunities in the Westside Corridor. The Westside corridor study area is centered on the US 26 (Sunset Highway) from Hillsboro through the Vista Ridge Tunnel where it intersects with the I-405 loop accessing I-5, and I-84. The solutions being evaluated may extend beyond these boundaries. The 2018 Regional Transportation Plan includes this project as 8.2.4.6 Hillsboro to Portland (Mobility Corridors 13, 14 and 16).

The project will consider potential multimodal projects, strategies, and technologies to develop a preferred set of investments and programs to address the identified needs. Options will be evaluated for their potential to address existing deficiencies and support future development and growth in freight, commuters, and commercial traffic in job centers and other regional destinations, including between Hillsboro's Silicon Forest, Northern Washington County's agricultural areas, and the Portland Central City, I-5 and I-84, the Port of Portland marine terminals, rail facilities, and the Portland International Airport.

The Study began in Fall 2021 and is estimated to be completed by the end of 2023.

Key Project Deliverables / Milestones



Requirements:		Resources:		
Personnel	\$ 200,000	Federal grant		\$ 451,3115
Services				
Materials & Services	\$ 300000	Local Match		\$ 48,685
TOTAL	500,000	TO	TAL	\$ 500,000



Locally Led Transportation Planning of Regional Significance

Clackamas County Sunrise Gateway Corridor Community Visioning Project

Staff Contact: Jamie Stasny, jstasny@clackamas.us

Description

The Sunrise Gateway Corridor Community Visioning Project is a collaborative project intending to partner with community and other regional partners to define a plan for this corridor to thrive. We intend to create a clear, community-supported vision and recommended actions for land use, housing, community health, the transportation system and other infrastructure in the area. It will inform future infrastructure, health and economic investments needed within the project area and needed to support the broader urban, unincorporated Clackamas County area. The final product will analyze health impacts, economic opportunities, and other infrastructure, and take into consideration the current and projected future impacts of climate change and climate actions. This effort is also intended to help build relationships with community and to improve engagement approaches for future projects.

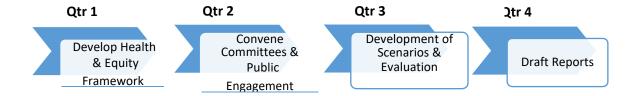
In FY 2022-23 the visioning project:

- Developed a clear scope with partners
- Completed and published the RFP
- Held a pre-bid conference

In FY 2023-24, the project will develop the health & equity framework form, convene the Technical Advisory Committee & Steering Committee, be actively collaborating and engaging with the community, develop the vision and evaluation criteria & be working toward preferred alternative selection, develop economic competitiveness report, develop anti-displacement strategy and draft the final report and recommendations. This project will support transportation planning and comprehensive plan work underway in both Happy Valley and Clackamas County.

This project is consistent with the Regional Transportation Plan (RTP) 2018 goals and 2040 Vision supporting a healthy economy that generates jobs and business opportunities, safe and stable neighborhoods, improved transportation connections for equity, efficient use of land and resources for smart growth and development, and opportunities for disadvantaged groups. This area was included in the 2018 RTP as part of Clackamas to Columbia Corridor (Mobility Corridor 24), 8.2.4.7.

Key Project Deliverables / Milestones



FY 2023-2024 Cost and Funding Sources Note: Funding listed in this narrative is draft, and subject to change.

Requirements:			Resources:		
Personnel	\$	200,000	Federal grant	\$	2,800,000
Services					
Materials & Services ¹	\$	2,800,000	Local Match	\$	200,000
TOTAL	Ś	3.000.000	TOTAL	. Ś	3.000.000

¹The budgeted amount for Materials & Services includes potential costs for consultant activities.

TriMet Comprehensive Service Planning

Staff Contact: Kate Lyman, lymank@trimet.org

Description

In FY23-24, TriMet will continue its medium-term and long-term service planning efforts. In FY22, TriMet began a Comprehensive Service Analysis – Forward Together – a 9-month project to recommend near-term changes to address the changing transit needs of our region as a result of the pandemic. These plans were communicated with the public in fall 2022 with the intention to begin implementation in fall 2023.

During FY23-24, TriMet will use funds received through the Federal Transit Administration's Route Planning Restoration Grant to continue planning for the implementation of the full Forward Together concept, the pace of which will be dependent on fleet and labor force availability. This work will also inform TriMet's future fleet planning needs. Immediately following, TriMet will begin development of a longer-range plan for service upgrades for both bus and MAX light rail beyond the Forward Together timeline, referred to as Forward Together 2.0. This long-range plan will incorporate stakeholder interests in additional TriMet service and will include a financial analysis to determine resources needed to allow implementation of those services. Forward Together 2.0 is not expected to be complete until FY25-26.

Key Project Deliverables / Milestones

The service planning work will result in updated long-range transit service plans and enhance partnerships with community groups and local jurisdictions for future transit service. Further information on all the above is available from the project manager.



Requirements: Personnel Services	\$ 200,000	Resources: Federal grant	\$ 541,045
Materials & Services ¹ TOTAL	 341,045 541,045	STIF dollars TOTAL	\$ 541,045

¹The budgeted amount for Materials & Services includes potential costs for consultant activities.

TriMet Eastside Park & Ride Transit Oriented Development (TOD) Planning

Staff Contact: Guy Benn, benng@trimet.org

Description

Through a Federal Transit Administration (FTA) PILOT grant, this planning work will promote the activation of two under-utilized park & ride facilities located on MAX Blue light rail line at Burnside Street and 122nd Ave, and Burnside and 181st Ave. This transit-oriented development (TOD) planning work will leverage other capacity-enhancing investments in TriMet's MAX system by clarifying the appropriate types, densities, and forms of development at each location and highlighting ways for all stakeholders to participate in this development. By clarifying the conditions and needs at each station area, the planning work will highlight what development is possible and desired and create certainty that is catalytic to additional investment.

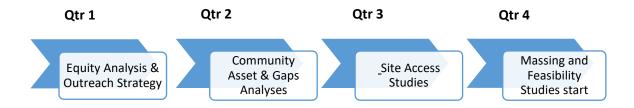
Work commenced in Spring 2023 on receipt of grant funding with contract procurement and scope clarification through vendor contract negotiations. Work in FY2023-24 will include the following tasks: Equity Analysis and Outreach Strategy; Site Access Studies; Community Assets and Gaps Analyses; Site Master Plan & Massing Studies; Feasibility Assessments; and Joint Development Strategic Plans. This work is anticipated to extend into FY2024-25.

To deliver contextual and relevant conclusions, the project references past and current planning work relevant to each park & ride area. This includes the East Portland Action Plan, Rockwood-West Gresham Renewal Plan, Metro's 2040 Growth and TOD plans, and so on. By promoting equitable transit-oriented development, the Eastside Park & Ride TOD Planning project aligns with Metro's 2018 RTP policy guidance on equity, safety, climate, and congestion.

Project materials will be publicly available when finalized, with conclusions from the planning work published on TriMet's website. In the interim, further information on all the above is available from the project manager.

Key Project Deliverables / Milestones

This TOD planning work will provide site masterplans that promote equitable development capable of bringing housing, economic, community and environmental benefits to each site. The work will further increase transparency in TriMet's TOD program, helping attract investment into these areas.



Requirements:		Resources:		
Personnel	\$ 153,034	Federal grant	\$	450,000
Services				
Materials & Services ¹	\$ 450,000	Local Match	\$	153,034
TOTAL	\$ 603,034	TOTA	AL \$	603,034

¹The budgeted amount for Materials & Services includes potential costs for consultant activities.

City of Portland Transit and Equitable Development Assessment

Staff Contact: Brian Harper, brian.harper@oregonmetro.gov

Description

The project seeks to create an equitable development plan for two future transit-oriented districts — one in NW Portland and one in Inner East Portland. This project is intended to complement potential transit improvements to better connect Montgomery Park with the Hollywood District. The project will identify the land use and urban design opportunities, economic development and community benefit desires and opportunities leveraged under a transit-oriented development scenario. The project will consider how such opportunities could support the City's racial equity, climate justice, employment and housing goals, and the 2035 Comprehensive Plan.

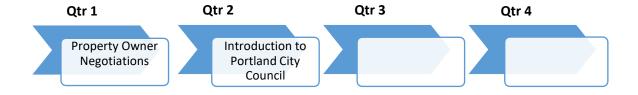
In FY 2022-23 the Montgomery Park to Hollywood project:

- Completed an Equitable Development Report
- Completed a Transportation Analysis Plan
- Will introduce land use changes to the Portland Planning & Sustainability Commission

In FY 2023-24, the City of Portland will be negotiating Community Benefit Agreements and zone change proposals for eventual consideration by the Portland City Council.

This program is ongoing.

Key Project Deliverables / Milestones



FY 2023-24 Cost and Fu	nding Sources		
Requirements: Materials & Services	\$ 20,000	Resources: Montgomery Park / Hollywood Transit (FTA Grant)	\$ 20,000
TOTAL	\$ 20,000	TOTAL	\$ 20,000

Hillsboro Oak and Baseline Adams Avenue – SE 10th Avenue

Staff Contact: Karla Antonini, karla.antonini@hillsboro-oregon.gov

Description

The Oak, Baseline and 10th Avenue study will evaluate design alternatives and select a preferred design that creates an environment supporting business investment and comfortable, safe travel for all users in Downtown Hillsboro.

This project seeks to establish a clear vision on how best to improve walkability and provide safer access across the Oak/Baseline couplet, particularly at currently unsignalized intersections, which would allow the City to pursue other funding opportunities proactively, or in conjunction with private development, to address these access safety deficiencies.

This project seeks to support redevelopment along the Oak/Baseline couplet by providing a more comfortable environment for residents and business customers while at the same time accommodating auto, transit, and truck traffic along the State highway. It also seeks to increase accessibility by persons using all modes of transport to priority community service destinations such as City and County offices, the Health & Education District, the 10th Avenue commercial corridor as well as the Main Street district, with its restaurants, retailers and arts and entertainment venues. The project will also enhance access to the regional light rail system located in the heart of the Downtown, as well as bus access to the TriMet Line 57 Frequent Service route, and routes 46, 47, and 48, and the Yamhill County fixed-route bus service at MAX Central Station, located one block north of the Oak-Baseline couplet.

In FY 2021-2022, Hillsboro and ODOT entered into a contract with Kittelson & Associates. To date the consultant team has completed three technical memorandums consisting of Land Use & Urban Design Assessment; Transportation Existing Conditions and Future No-Build; and Criteria and Evaluation Memorandum. A corridor vision statement was created with input from the PAC and TAC. An online open house introduced the public to the project and allowed input.


In April of 2022 city staff requested an amendment to the scope of work to do the following:

- require some products to be developed in CAD;
- modification of public workshops for review and input from the Planning Advisory Committee and the Technical Advisory Committee;
- Add a fourth planning concept. This increases the number of planning concepts from 3 to 4.

The city is paying for the amendment.

The consultant team is currently working on developing four design concepts for public input. The design concepts will then be evaluated and a final concept chosen to move into developing the concept plan for the corridor. The projected completion date is November 2023.

Key Project Deliverables / Milestones



Requirements:		Resources:	
Personnel Services	\$ 0	Federal grant	\$ 50,000.00
Materials &	\$ 80,000.00	Local Match	\$ 10,000.00
Services ¹		Amendment (city	20,000.00*
		funded)	
TOTA	l \$ 80,000.00	TOTAL	\$ 80,000.00

¹The budgeted amount for Materials & Services includes potential costs for consultant activities.

^{*}The city will be funding the amendment fully for \$159,345.76. In FY 23-24 we estimate we will spend \$20,000.00 of that.

Council Creek Regional Trail

Staff Contact: Julie Sosnovske, Washington County, julie_sosnovske@washingtoncountyor.gov

Description

The Council Creek Regional Trail (CCRT) project will develop a safer, car-free transportation alternative to Tualatin Valley Highway (TV Highway/OR 8). The project is being developed with regional partners including Washington County, the cities of Hillsboro, Cornelius and Forest Grove as well as Metro, TriMet, ODOT and Clean Water Services. The future trail will link the Hillsboro Hatfield Government Station Max stop (end of the line) with downtown Forest Grove, through the city of Cornelius and will become part of a greater network of trails planned from the Portland metropolitan region to the Oregon Coast.

The current project will build on the 2015 Council Creek Regional Trail Master Plan, identifying a project footprint and taking design plans to 30 percent. This includes preliminary design of a preferred trail cross-section, identifying environmental and right of way impacts, trailhead locations, surface design concept, lighting options, intersection design, landscaping, way finding and signage. It will also develop a corridor delivery and implementation strategy including permitting, construction, ownership and maintenance. The preliminary design phase is expected to be complete by the end of 2023. At that time, it will quickly move into final design since a federal RAISE (Rebuilding American Infrastructure for Sustainability and Equity) grant has been awarded for final design and project construction.

The communities in the project area have a higher percentage of BIPOC (Black, Indigenous, and People of Color), higher limited English proficiency (LEP) rate, and lower household income than Washington County and the Portland Metro Region as a whole. The community engagement plan has been informed by this demographic information.

In FY 2022-23 the Council Creek Regional Trail project team:

- Developed a vision statement, project goals and design objectives for the trail
- Conducted alternatives analysis and selected a preferred alignment for the trail within the right-of-way
- Began to develop options for trail cross-sections

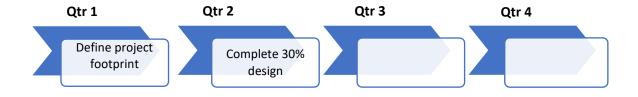
In FY 2023-24 the Council Creek Regional Trail project will complete 30 percent design for the trail, including a project footprint and determination of key project needs such as whether a new bridge over Dairy Creek will be required or the existing bridge will be rehabilitated. In coordination with project partners, an implementation and management plan will be developed.

The CCRT project will meet all of Metro's 2018 RTP policy guidance, including Equity, Safety, Climate and Congestion goals by providing safer transportation access for non-motorized modes on a separated pathway instead of on TV Highway.

The preliminary design phase of the CCRT project is expected to be complete by the end of 2023. The project will quickly advance to the next phase, final design, in 2024. Please see

https://www.washingtoncountyor.gov/lut/planning/council-creek-regional-trail or contact Washington County staff for more information about the project.

Key Project Deliverables / Milestones



Requirements:		Resources:		
Personnel Services	\$ 1,354,950	Federal grant		\$ 1,345,950
Materials & Services	\$ 154,050	Local Match		\$ 154,050
TOTAL	\$ 1,500,000		TOTAL	\$ 1,500,000

Interstate 5 Rose Quarter Reconnecting Communities grant

Staff Contact: Mauricio Leclerc, Mauricio.Leclerc@portlandoregon.gov

Description

The Interstate 5 Rose Quarter Improvement Project (I5RQ) makes improvements to Interstate 5 and surrounding surface streets in the Rose Quarter. The original construction of I-5 in the 1950s and 60s divided the Albina neighborhood, which was then the heart of Portland's Black community, and the project aims to reconnect the neighborhood by building highway covers that create new development opportunities and street connections.

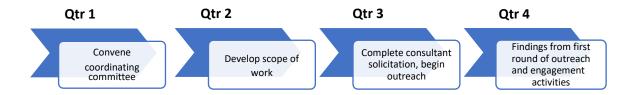
The ISRQ Reconnecting Communities grant project will develop a plan to ensure that the new land created by the broader ISRQ project helps to restore justice and wealth to Black residents who were displaced from Albina in a way that also meets current community needs and aligns with the scope and timeline of ISRQ. This grant-funded project will support community engagement and the creation of a new framework to identify the development and governance structures needed to evaluate how the new land created by the highway cover can best integrate with the surrounding Rose Quarter/Lower Albina neighborhood. Portland Bureau of Transportation will partner other City of Portland bureaus and with Albina Vision trust to engage residents and current stakeholder group To create this planning framework.

This is a new planning project; the grant to fund the project was announced in early 2023. The I5RQ Reconnecting Communities grant project is consistent with the Regional Transportation Plan (RTP), which includes the broader RQIP; the 2040 Vision, which calls for the continued development of Rose Quarter and the surrounding area into a regional center; and with prior area planning completed by the City of Portland, including the North/Northeast Quadrant Plan and Central City Plan. The project is separate and complementary to the I5RQ, which is an ODOT-led project included in the RTP.

In FY 2023-24, the project will:

- Convene a coordinating committee that includes representatives of City bureaus, Albina Vision Trust, and partner agency staff to guide the project.
- Draft a detailed work plan for the grant project, including deliverables, timeline, and responsible parties.
- Engage consultant services to support project implementation.
- Begin outreach and engagement with project stakeholders and community members, consistent with adopted City plans and the Albina Vision Trust Community Framework.
- Confirm / refine project area vision and implementation actions that form the basis for a community framework agreement.

Key Project Deliverables / Milestones



Requirements:		Resources:	
Personnel Services	\$ 350,000	Federal grant	\$ 400,000
Materials & Services	\$ 150,000	Local Match	\$ 100,000
TOTAL	\$ 500,000	TOT	AL \$ 500,000



Appendices

	Requirements						Resources					
METRO	Total Direct and Indirect Costs	PL	PL Match (ODOT)	5303	5303 Match (Metro)	STBG	STBG Match (Metro/ODOT)	FTA, FHWA, ODOT Grants	FTA, FHWA, ODOT Grants Match (Metro)	Metro Direct Contribution	Local Support	Total
Metro led Regionwide Planning												
1 Transportation Planning	\$ 810,468	\$ 426,832	\$ 48,853	\$ 176,838	\$ 20,240	\$ 123,563	\$ 14,142					\$ 810,468
2 Climate Smart Implementation	\$ 364,200					\$ 45,942	\$ 5,258			\$ 313,000		\$ 364,200
3 Regional Transportation Plan Update (2023)	\$ 1,583,649	\$ 570,951	\$ 65,348	\$ 308,621	\$ 35,323	\$ 446,951	\$ 51,156			\$ 105,300		\$ 1,583,649
4 Metropolitan Transportation Improvement Program	\$ 1,332,366	\$ 1,105,802	\$ 126,564							\$ 100,000		\$ 1,332,366
5 Air Quality Program	\$ 25,038					\$ 22,467	\$ 2,571					\$ 25,038
6 Regional Transit Program	\$ 270,414					\$ 242,642	\$ 27,772					\$ 270,414
7 Regional Freight Program	\$ 315,406			\$ 69,721	\$ 7,980	\$ 177,401	\$ 20,304	\$ 40,000				\$ 315,406
8 Complete Streets Program	\$ 79,863	\$ 79,863										\$ 79,863
9 Regional Travel Options	\$ 4,695,969							\$ 4,547,858	\$ 148,111			\$ 4,695,969
10 Safe Routes to School Program	\$ 553,150							\$ 530,643	\$ 22,507			\$ 553,150
11 Transportation System Management & Operations - Regional Mobility Program	\$ 251,589					\$ 225,751	\$ 25,838					\$ 251,589
12 TSMO Program Plus	\$ 180,038							\$ 161,548	\$ 18,490			\$ 180,038
13 Better Bus Program	\$ 2,579,395									\$ 2,579,395		\$ 2,579,395
Connecting First and Last Mile: Accessing Mobility through Transit Study	\$ 256,000									\$ 256,000		\$ 256,000
15 Safe Streets and Roads for All (SS4A)	\$ 679,022							\$ 613,218	\$ 65,804			\$ 679,022
16 Economic Value Atlas	\$ 42,622					\$ 38,245						\$ 42,622
17 Regional Emergency Transportation Routes	\$ 69,661					\$ 62,507						\$ 69,661
Metro led Regionwide Planning Total:	\$ 14,088,851	\$ 2,183,448	\$ 240,765	\$ 555,180	\$ 63,543	\$ 1,385,468	\$ 158,573	\$ 5,893,267	\$ 254,912	\$ 3,353,695	\$ -	\$ 14,088,850
Metro led Corridor / Area Planning												
Investment Areas (Corridor Refinement and Project Development)	\$ 635,293					\$ 383,519	\$ 43,896			\$ 207,878		\$ 635,293
2 Southwest Corridor Transit Project	\$ 792,482							\$ 630,000	\$ 157,500	4,982		\$ 792,482
3 Columbia Connects	\$ 81,033					\$ 72,711	\$ 8,322					\$ 81,033
4 TV Highway Transit and Development Project	\$ 799,445							\$ 342,761		\$ 216,684	\$ 240,000	\$ 799,445
5 82nd Ave Transit Project	\$ 1,256,280					\$ 312,972	\$ 35,821			\$ 707,487	\$ 200,000	\$ 1,256,280
Metro led Corridor / Area Planning Total:	\$ 3,564,533	\$ -	\$ -	\$ -	\$ -	\$ 769,202	\$ 88,039	\$ 972,761	\$ 157,500	\$ 1,137,031	\$ 440,000	\$ 3,564,533
Metro Administration & Support												
1 MPO Management and Services	\$ 493,890	\$ 420,701	\$ 48,151							\$ 25,038		\$ 493,890
Data Management and Visualization	\$ 2,136,543			\$ 341,177	\$ 39,049	\$ 201,893	\$ 23,108			\$ 1,531,317		\$ 2,136,543
3 Land Use and Socio-Economic Modeling Program	\$ 377,487			\$ 248,989	\$ 28,498					\$ 100,000		\$ 377,487
4 Travel Model Program	\$ 737,676			\$ 88,247	\$ 10,100					\$ 389,329	\$ 250,000	\$ 737,676
5 Oregon Household Travel and Activity Survey Program	\$ 132,132			\$ 118,562	\$ 13,570							\$ 132,132
6 Technical Assistance Program	\$ 98,589					\$ 88,464						\$ 98,589
Metro Administration & Support Total:	\$ 3,976,317	\$ 420,701	\$ 48,151	\$ 796,975	\$ 91,217	\$ 290,357	\$ 33,233	\$ -	\$ -	\$ 2,045,684	\$ 250,000	\$ 3,976,317
Locally led Planning of Regional Significance												
City of Portland Transit and Equitable Development Assessment	\$ 20,000							\$ 20,000				\$ 20,000
Locally led Planning of Regional Significance Total:	\$ 20,000	\$ -	\$ -	\$ -	\$ -	\$ -	\$ -	\$ 20,000	\$ -	\$ -	\$ -	\$ 20,000
GRAND TOTAL	\$ 21,649,700	\$ 2,604,149	\$ 288,916	\$ 1,352,155	\$ 154,760	\$ 2,445,027	\$ 279,844	\$ 6,886,028	\$ 412,412	\$ 6,536,409	\$ 690,000	\$ 21,649,700
	+ ==,0.10,1.00	7 -/55 //- 15	7	, + -,,	7	7 -,,	7	, , ,,,,,,,,,,,,,,,,,,,,,,,,,,,,,,,,,,,	7,	, , ,,,,,,,,,,,,,,,,,,,,,,,,,,,,,,,,,,,	+,	+,,

As of 4/26/23

^{*}Please refer to the Overview section of the UPWP for a Glossary of Resource Funding Types.

2023 Metro Transportation Management Area (TMA) Certification Review Table

Corrective Actions, Recommendations & Proposed Actions

Topic Area	Corrective Action / Recommendation	Proposed Action
1. Metropolitan Transportation Plan (MTP)	Corrective Action 1: By December 23, 2023, with the update of the MTP, Metro must create a financial plan that meets the requirements of 23 CFR 450.324(f)(11), including: Document revenue and cost estimates in YOE dollars In revenue estimation, develop one consistent process for all agencies and separate out ODOT revenues from Federal funding Define operations and maintenance for highway and transit to use in MTP and TIP financial planning processes.	Metro will change its methodology to account for the effects of inflation on financial constraint and reflection of "year of expenditure dollars" from a discounting of revenues method to an inflation of costs method. Metro participates in the statewide working group led by ODOT to forecast federal and state transportation revenues for long-range plans. This forecast information will serve as the basis for forecasting what portions of those revenues are reasonably expected to be available in the Metro MPO region for the 2023 RTP update. Federal and state revenues will be reported separately. A methodology for how these funds will be applied to OM&P and capital project costs prioritized in the plan update will also ensure federal, state, and local revenues as applied to those costs can be tracked separately. Metro will provide guidance to be followed for the development of local revenue to create consistency in the forecast approach. However, locally generated revenues used for transportation purposes (e.g. system development charges or parking revenues) can be unique, and may continue to utilize forecasting methods appropriate to their locally unique conditions. Any unique methods for

Topic Area	Corrective Action / Recommendation	Proposed Action
		the forecast of local revenues will be vetted at the regional level and documented.
		Metro will work with agencies to create definitions of operations, maintenance, preservation, and capital projects and programs, and develop cost estimation guidance to consistently apply these definitions to cost categories. These definitions will be consistent with ODOT and the region's transit agency cost methods. Transit state of good repair, TAM plans and service plans will be used as sources for cost estimates of transit operations and maintenance activities.
		Local agencies provide cost estimates for their operations, maintenance and preservation, and each agency's method may differ. For example, one agency may consider asphalt sealant a maintenance activity while another considers it a preservation activity. It may not be possible for agencies to tease apart and re-estimate category costs in strict adherence to a regional guidance document. These slight differences will not impact total cost estimates for these OM&P activities that then allow the region to establish revenues available for capital projects. Nor will they have measurable impacts to performance measures related to OM&P activities on the NHS.
	Recommendation 1: As part of fiscal constraint	Metro staff will work with agency staff to develop
	documentation, Metro should develop cost and revenue estimates for functional categories (e.g., preventive maintenance, operations and	cost estimates for functional categories. OM&P costs will be attributed to time periods (or cost bands).
	management, capital), time periods (e.g., 2020-2030, 2030-2040) and by major travel modes	The current revenue forecast and capital project cost estimating methodologies anticipates that

Topic Area	Corrective Action / Recommendation	Proposed Action
	(e.g., roadways, public transit, bike and pedestrian) to provide more specific detail describing how available revenues can meet projected costs overtime.	revenue forecasts will be developed for time periods within the plan years of 2024 through 2040. Capital projects will be assigned for implementation within time periods in YOE costs, limited to the revenue capacity within those time periods. Capital projects will identify all major travel modes provided or impacted by the project. For projects that provide or impact multiple modes, it may be difficult to attribute costs and apportionment of revenues to singular modal categories.
	Recommendation 2: Metro should develop a single definition for a regionally significance project and use it consistently throughout all documents and processes.	Metro expects to establish a comprehensive definition for the term "regionally significant" as part of the 2023 RTP update.
	Recommendation 3: Metro should look at MTPs of peer MPOs and consider changes to provide a more user-friendly and accessible MTP format.	As part of the 2023 RTP update, Metro is considering options for preparing a simplified version of the plan that is more accessible to the general public. We are contacting peer MPOs for examples. One of the burdens unique to our MPO is that our RTP is also regulated by Oregon's statewide planning laws, as well as Metro's own regional planning requirements under a voter-approved charter. As a result, our RTP serves many masters, each with specific requirements for its content and degree of detail.
		Given these conditions and requirements, we are considering a separate, simplified summary version aimed at the general public and policy makers. The MTC in the Bay Area is a good example of this

Topic Area	Corrective Action / Recommendation	Proposed Action
		approach, though our own work will be subject to budget and capacity availability.
	Recommendation 4: Metro should include the timelines for re-evaluation points, equity milestones, and follow-up actions to ensure accountability and benchmarks for success in the <i>Transportation Equity Evaluation</i> section of the MTP/RTP.	Metro staff will consider incorporating this recommendation as part of updating the regional equity analysis and findings for the 2023 RTP.
2. Transportation Improvement Program	Recommendation 5: Metro should include a breakdown of each federal funding source by amount and by year within the main document of the MTIP.	Metro staff will look to extract from the programming tables and the more detailed appendices of revenue and programming information, a user-friendly table of each federal funding source by amount and year within the main document of the 2024-27 MTIP.
	Recommendation 6: Metro should address ADA Transition Plan implementation in the TIP project prioritization and selection processes.	Metro will request ODOT and transit agencies to document how their prioritized investments and programming address their ADA Transition Plans. Additionally, the MTIP will document how the allocation of U-STBG, TAP and CMAQ funds accounted for ADA Transition Plans.
3. Congestion Management Process	Recommendation 7: Metro should continue to address the following portions of their congestion management process (CMP): • Methods to monitor and evaluate the performance of the multimodal transportation system by identifying the underlying causes of recurring and non-recurring congestion; identifying and evaluating alternative strategies;	As part of the 2023 RTP update Metro is working in partnership with ODOT to update the region's mobility policy. This work is expected to conclude in mid-2022 and recommendations from the work will be carried forward to be applied and incorporated into the 2023 RTP. The updated policy will also be considered for amendment into the Oregon Highway Plan by the Oregon Transportation Commissions.

Topic Area	Corrective Action / Recommendation	Proposed Action
	providing information supporting the implementation of actions; and evaluating the effectiveness of implemented actions; • Identification and evaluation of the anticipated performance and expected benefits of appropriate congestion management strategies that contribute to the more effective use of and improved safety of existing and future transportation systems based on the established performance measures. • Implementation of a process for periodic assessment of the effectiveness of implemented strategies, in terms of the area's established performance measures.	As part of the 2023 RTP update, Metro will be revising Chapter 4 (Existing Conditions) and completing our 4-year System Performance Report (as required by federal regulations). In addition, Metro will update a needs assessment to evaluate performance of our multimodal transportation system, and setting investment priorities following the CMP process described in the RTP.
4. Consultation	Corrective Action 2: By June 30, 2022, Metro must document its formal consultation process developing with applicable agencies that outlines roles, responsibilities, and key decision points for consulting with other governments and agencies defined in 23 CFR 450.316(b), (c), and (d), as required in 23 CFR 450.316(e).	Metro has created a more formal process for consultation for consulting with other governments and agencies and has incorporated it into the 2023 RTP work plan and 2023 MTIP project plan. MPO staff will extract those elements into a separate consultation document by December 31, 2023 and include additional learnings from the RTP and MTIP processes.
5. Public Participation	Corrective Action 3: By June 30, 2023 Metro must update the PPP to meet all requirements of 23 CFR 450.316, including: • Simplifying the PPP document through summaries, visualization, and other techniques to make the document	Metro is in the process of updating the agencies Public Engagement Guide, with the completion goal of meeting the PPP components by June 30, 2023. The current PPP, titled "Get involved in Transportation Planning", will be incorporated into the Public Engagement Guide and revised to include the points requested and required.

Topic Area	Corrective Action / Recommendation	Proposed Action
	 accessible and comprehensible to the widest possible audience Explicit procedures for outreach to be conducted at the identified key decision points. Specific outreach strategies to engage traditionally underserved populations. Criteria or process to evaluate the effectiveness of outreach processes. A minimum public comment period of 45 calendar days shall be provided before the revised participation plan is adopted by the MPO. 	Regarding the recommendation to simplify through summaries, visualizations and other techniques, Metro staff would benefit from additional direction from FHWA, and would welcome the opportunity to review PPP documents from other MPOs that could be used as strong examples.
	Recommendation 8: Metro should use just one document as the MPO's Public Participation Plan to make it easier for the public participation processes.	Metro plans to update to the "practitioner's portion" of the Public Engagement Guide and include that as secondary content (appendices and attachments) in the updated Public Engagement Guide, which will serve as the PPP. This Public Engagement Guide update was launched as a process but was cut short in March 2020 due to impacts from the COVID-19 pandemic. The process has resumed in 2023.
	Recommendation 9: Metro should include information in the PPP on how the public can volunteer to serve on committees.	Metro will pursue this recommendation, understanding that multiple departments outside of the MPO function also manage and recruit for committees.
	Recommendation 10: Metro should update the Language Assistance link on its website so it's stated in the prominent languages in the region, as determined in the LEP Four-Factor Analysis and the Safe Harbor Provision.	Metro is currently developing its next website to comply with technical support and security updates to its Drupal platform. This recommendation has been included in the requirements and project plan for the new website, and the initial version was expected in early 2023 but has been delayed to 2025 due to COVID pandemic-related budget and staffing issues.

Topic Area	Corrective Action / Recommendation	Proposed Action
6. Civil Rights (Title VI, EJ, LEP, ADA)	Corrective Action 4: By December 31, 2022, Metro must complete an ADA self-evaluation of all Metro programs, services, and activities that identifies universal access barriers and describes the methods to remove the barriers, along with specified timelines to come into compliance with Section 504 of the Rehabilitation Act of 1973/Americans with Disabilities Act (ADA) of 1990. The self-evaluation and transition plan should include a list of advocacy groups/individuals consulted with as part of the self-evaluation/transition plan process and be posted on Metro's website for public information and opportunity to provide feedback.	Metro has assigned a project manager to create the self-evaluation and action plan for programs, services and activities and including these elements. The project was expected to be completed by December 31, 2022 but Metro asked for and was granted an extension from FHWA for completion December 31, 2023.
	Recommendation 11: It is recommended Metro ensure the ADA Notice can be easily located on its website, and in Metro buildings, and include the basics of ADA requirements of the State or local government, written in easy to understand plain language format, and contact information of the ADA Coordinator.	These recommendations are included in the work of the ADA Coordinator and ADA self-assessment project manager. This information has also been referred to the website update project team, and we expect this notice to be easier to locate on the new site. The current site has been updated to include an "Access" category prominently displayed in the bottom "wrap" (information that transfers across all web pages). This Access category includes plain language categories of "Know your rights" and "Accessibility at Metro," both of the pages for which include the ADA Notice, requirements and ADA Coordinator contact information.

Recommendation 12: It is recommended Metro work with ODOT's Title VI staff to:

- Clarify compliance reporting procedures and timelines;
- Ensure that USDOT Standard Assurances associated with FHWA financial assistance are signed and incorporated into Metro's Title VI Plan;
- Confirm ODOT's expectations related to collection and analysis of Title VI data;
- Revise its Title VI complaint procedures to include FHWA's guidance on processing Title VI complaints;
- Remove age and disability from the Title VI Plan, complaint procedures, and any other associated documents and ensure only appropriate groups are included.

Metro will continue to – and more actively – work with ODOT Title VI staff. Metro intends to update its Title VI Plan this year, incorporating the elements recommended.

Metro staff would benefit from more direction from FHWA regarding removing the age and disability from the Title VI Plan. From a program management and public communications perspective, Metro strives to address Civil Rights holistically, while still meeting our responsibilities for Title VI programming and reporting under its MPO functions. Metro has also taken guidance from USDOT practice in its program and communications around Civil Rights, addressing protections and processes beyond the Title VI requirements for race, color and national origin. See: https://www.transportation.gov/civil-rights/complaint-resolution/complaint-process.

One potential path is to clarify that Metro's Civil Rights program has that holistic approach, and reflect that in a "Civil Rights Plan," inclusive of but in place of a "Title VI Plan," that meets the regulations and requirements of FHWA for Title VI.

Topic Area	Corrective Action / Recommendation	Proposed Action
	Recommendation 13: It is recommended Metro use the U.S. Census American Community Survey data as the primary data sources for identifying Limited English Proficiency populations and incorporating a more comprehensive, multiple data-set, approach.	Metro agrees with this recommendation and continues to follow this practice. The ACS remains our primary data source for identifying Limited English Proficiency populations. Oregon Department of Education data is used as a secondary source where ACS data aggregates LEP populations such as "Other Indo-European languages"; "Other African languages"; etc. as the best data to align with ACS data and disaggregate languages which may fall within the Safe Harbor guidance.
7. Transit Representation on MPO Board	Recommendation 14: Metro should work with the JPACT members and regional transit agencies to define how regional transit interests are represented on the committee. The JPACT By-Laws should explicitly and clearly describe the role of the regional transit representation seat, currently held by TriMet. The representation of transit agencies on JPACT could be further supported by interlocal agreements between the transit agencies. It is also recommended Metro consider direct representation of regional transit agencies on technical advisory boards and committees such as the Transportation Policy Alternative Committee (TPAC).	In 2008, JPACT updated the committee bylaws to clarify a formal role for TriMet as representative of all transit service providers, and in turn, TriMet would be expected to coordinate directly with area transit providers, including C-TRAN. More recently, South Metro Area Rapid Transit (SMART) asked JPACT to consider adding a second transit seat to the committee. Metro offered to SMART and TriMet to work with a third-party consultant to convene facilitated meetings between the transit agencies to discuss a mutually beneficial path forward and improve communication between agencies. At this time, TriMet continues to serve as the representative at JPACT with the expectation that they represent all transit providers at JPACT. TPAC has somewhat different representation than JPACT, and its bylaws already include two transit representatives. TriMet holds a voting position on TPAC and C-TRAN has a non-voting position on the committee.

If you picnic at Blue Lake or take your kids to the Oregon Zoo, enjoy symphonies at the Schnitz or auto shows at the convention center, put out your trash or drive your car – we've already crossed paths.

So, hello. We're Metro - nice to meet you.

In a metropolitan area as big as Portland, we can do a lot of things better together. Join us to help the region prepare for a happy, healthy future.

Metro Council President

Lynn Peterson

Metro Councilors

Ashton Simpson, District 1 Christine Lewis, District 2 Gerritt Rosenthal, District 3 Juan Carlos González, District 4 Mary Nolan, District 5 Duncan Hwang, District 6

Auditor

Brian Evans

Stay in touch with news, stories and things to do.

oregonmetro.gov/news

If you have a disability and need accommodations, call 503-220-2781, or call Metro's TDD line at 503-797-1804. If you require a sign language interpreter, call at least 48 hours in advance.



600 NE Grand Ave. Portland, OR 97232-2736 503-797-1700 503-797-1804 TDD 503-797-1795 fax

For more information, visit **oregonmetro.gov/rtp**

Printed on recycled-content paper

2023 Metro Self-Certification

1. Metropolitan Planning Organization Designation

Metro is the metropolitan planning organization (MPO) designated by Congress and the State of Oregon for the Oregon portion of the Portland/Vancouver urbanized area, covering 24 cities and three counties. It is Metro's responsibility to meet the requirements of federal planning rules as defined in Title 23 of U.S. Code Part 450 Subpart C and Title 49 of U.S. Code Part 613 Subpart A, the Oregon Transportation Planning Rule, which implements Statewide Planning Goal 12, and the Metro Charter for this MPO area. In combination, these requirements call for development of a multi-modal transportation system plan that is integrated with and supports the region's land use plans and meets federal and state planning requirements.

Metro is governed by an elected regional council, in accordance with a charter approved by the voters in 1979. The Metro Council is comprised of representatives from six districts and a Council President elected regionwide. The Chief Operating Officer is appointed by the Metro Council and leads the day-to-day operations of Metro, including MPO administration.

2. Geographic Scope

The Metropolitan Planning Area (MPA) boundary establishes the area in which the Metropolitan Planning Organization conducts federally mandated transportation planning work, including: a long-range Regional Transportation Plan, the Metropolitan Transportation Improvement Program for capital improvements identified for a four-year construction period, a Unified Planning Work Program, a congestion management process, and conformity to the state implementation plan for air quality for transportation related emissions.

The MPA is established by the governor and individual Metropolitan Planning Organizations within the state, in accordance with federal metropolitan planning regulations, and updated following each federal census. The MPA boundary must encompass the existing urbanized area and the contiguous areas expected to be urbanized within a 20-year forecast period. Other factors may also be considered to bring adjacent territory into the MPA boundary. The boundary may be expanded to encompass the entire metropolitan statistical area or combined as defined by the federal Office of Management and Budget.

The current MPA boundary was updated and approved by the Governor of Oregon in July 2015 following the 2010 census and release of the new urbanized area definitions by the Census Bureau. The MPA boundary is currently under review in response to the 2020 Census and may be adjusted based upon a final determination by the Governor.

3. Responsibilities, Cooperation and Coordination

Metro uses a decision-making structure that provides state, regional and local governments the opportunity to participate in the transportation and land use decisions of the organization. Two key committees are the Joint Policy Advisory Committee on Transportation (JPACT) and the Metro Policy Advisory Committee (MPAC). These committees are comprised of elected and appointed officials and receive technical advice from the Transportation Policy Alternatives Committee (TPAC)

and the Metro Technical Advisory Committee (MTAC).

While MPAC serves in a policy advisory role to the Council under Metro's charter, JPACT is a full partner with the Council in jointly acting as the MPO policy board. Under this format, agreement of both the Council and JPACT is required when making policy decisions as the MPO.

Joint Policy Advisory Committee on Transportation

JPACT is chaired by a Metro Councilor and includes two additional Metro Councilors, seven locally elected officials representing cities and counties, and appointed officials from the Oregon Department of Transportation (ODOT), TriMet, the Port of Portland, and the Department of Environmental Quality (DEQ). The State of Washington is also represented with three seats that are traditionally filled by two locally elected officials and an appointed official from the Washington Department of Transportation (WSDOT). Together, JPACT and the Metro Council serve as the MPO board for the region in a partnership that requires joint action on all MPO decisions.

All transportation-related actions (including Federal MPO actions) are recommended by JPACT to the Metro Council. The Metro Council can approve the recommendations or refer them back to JPACT with a specific concern for reconsideration until both bodies have reached agreement on a decision. Final approval of each action requires the concurrence of both JPACT and the Metro Council. JPACT is primarily involved in periodic updates to the Regional Transportation Plan (RTP), Metropolitan Transportation Improvement Program (MTIP), and review of ongoing studies and financial issues affecting transportation planning in the region.

Bi-State Coordination Committee

Based on a recommendation from the I-5 Transportation & Trade Partnership Strategic Plan, the Bi-State Transportation Committee became the Bi-State Coordination Committee in early 2004. The Bi-State Coordination Committee was chartered through resolutions approved by Metro, Multnomah County, the cities of Portland and Gresham, TriMet, ODOT, the Port of Portland, Southwest Washington Regional Transportation Council (RTC), Clark County, C-Tran, Washington State Department of Transportation (WSDOT) and the Port of Vancouver. The Committee is charged with reviewing and coordinating all issues of bi-state significance for transportation and land use.

Metro Policy Advisory Committee

MPAC was established by the Metro Charter to provide a vehicle for local government involvement in Metro's growth management planning activities. It includes eleven locally elected officials, three appointed officials representing special districts, TriMet, a representative of school districts, three citizens, two Metro Councilors (with non-voting status), two officials from Clark County, Washington and an appointed official from the State of Oregon (with non-voting status). Under Metro Charter, this committee has responsibility for recommending to the Metro Council adoption of, or amendment to, any element of the Charter-required Regional Framework Plan.

The Regional Framework Plan was first adopted in December 1997 and addresses the following topics:

- Transportation
- Land Use (including the Metro Urban Growth Boundary (UGB))
- Open Space and Parks

- Water Supply and Watershed Management
- Natural Hazards
- Coordination with Clark County, Washington
- Management and Implementation

In accordance with these requirements, the Regional Transportation Plan is developed to meet Federal transportation planning guidelines such as FAST Act and MAP-21, the Oregon Transportation Planning Rule, and Metro Charter requirements, with input from both MPAC and JPACT. This ensures proper integration of transportation, land use, and environmental concerns.

4. Metropolitan Transportation Planning Products

a. Unified Planning Work Program

The Unified Planning Work Program (UPWP) is adopted annually by Metro as the MPO for the Portland metropolitan area. It is a federally required document that serves as a tool for coordinating all federally funded transportation planning activities to be conducted over the course of each fiscal year, beginning on July 1st. Included in the UPWP are descriptions of each planning program or project, including the major transportation planning tasks and milestones and a summary of the amount and source of state and federal funds to be used for planning activities. Some regionally or locally funded planning projects are also included in the UPWP when they related to other, federally-funded work or are of a scale that has regional implications.

The UPWP is developed by Metro with input from local governments, TriMet, ODOT, Port of Portland, FHWA and FTA, including a formal consultation meeting with state and federal agencies. Additionally, Metro conducts its annual self-certification process for demonstrating the region's compliance with applicable federal transportation planning requirements as part of the UPWP adoption process.

b. Regional Transportation Plan (RTP)

The RTP must be prepared and updated every 5 years and cover a minimum 20-year planning horizon from the date of adoption. The RTP is the primary tool for implementing federal, state and regional policy and identifies transportation projects that are eligible for federal funding.

Scope of the planning process

The metropolitan planning process shall provide for consideration of projects and strategies that will:

- a. support the economic vitality of the metropolitan area, especially by enabling global competitiveness, productivity, and efficiency;
- b. increase the safety of the transportation system for motorized and non-motorized users;
- c. increase the security of the transportation system for motorized and non-motorized users;
- d. increase the accessibility and mobility of people and for freight;
- e. protect and enhance the environment, promote energy conservation, improve the quality of life, and promote consistency between transportation improvements and state and local planned growth and economic development patterns;
- f. enhance the integration and connectivity of the transportation system, across and between modes, for people and freight;
- g. promote efficient system management and operation; and

h. emphasize the preservation of the existing transportation system.

Metropolitan planning organizations (MPOs) must establish and use a performance-based approach to transportation decision making and development of transportation plans to support the national goal areas:

- **Safety** To achieve a significant reduction in traffic fatalities and serious injuries on all public roads.
- Infrastructure Condition To maintain the highway infrastructure asset system in a state of good repair
- **Congestion Reduction** To achieve a significant reduction in congestion on the National Highway System
- System Reliability To improve the efficiency of the surface transportation system
- Freight Movement and Economic Vitality To improve the national freight network, strengthen the ability of rural communities to access national and international trade markets, and support regional economic development.
- **Environmental Sustainability** To enhance the performance of the transportation system while protecting and enhancing the natural environment.
- Reduced Project Delivery Delays To reduce project costs, promote jobs and the economy, and expedite the movement of people and goods by accelerating project completion through eliminating delays in the project development and delivery process, including reducing regulatory burdens and improving agencies' work practices

Elements of the RTP

The long-range transportation plan must include the following:

- Identification of transportation facilities (including major roadways, transit, bike, pedestrian and intermodal facilities and intermodal connectors) that function as an integrated metropolitan transportation system.
- A description of the performance measures and performance targets used in assessing the performance of the transportation system and how their development was coordinated with state and public transportation providers
- A system performance report and subsequent updates evaluating the condition and performance of the transportation system with respect to the performance targets
- A discussion of types of potential environmental mitigation activities and potential areas
 to carry out these activities, including activities that may have the greatest potential to
 restore and maintain the environmental functions affected by the plan.
- A financial plan that demonstrates how the adopted transportation plan can be implemented; indicates resources from public and private sources that are reasonably expected to be made available to carry out the plan; and recommends any additional financing strategies for needed projects and programs.
- Operational and management strategies to improve the performance of existing transportation facilities to manage vehicular congestion and maximize the safety and mobility of people and goods.
- Capital investment and other strategies to preserve the existing and projected future metropolitan transportation infrastructure and provide for multimodal capacity increases based on regional priorities and needs.
- Proposed transportation and transit enhancement activities

c. Metropolitan Transportation Improvement Program

The Metropolitan Transportation Improvement Program (MTIP) is a critical tool for implementing and monitoring progress of the Regional Transportation Plan (RTP) and 2040 Growth Concept. The MTIP programs and monitors funding for all regionally significant projects in the metropolitan area. Additionally, the program administers the allocation of urban Surface Transportation Program (STP), Congestion Mitigation Air Quality (CMAQ) and Transportation Alternatives Program (TAP) funding through the regional flexible fund process. Projects are allocated funding based upon technical and policy considerations that weigh the ability of individual projects to implement federal, state, regional and local goals. Funding for projects in the program are constrained by expected revenue as defined in the Financial Plan.

The MTIP is also subject to federal and state air quality requirements, and a determination is made during each allocation to ensure that the updated MTIP conforms to air quality regulations. These activities require special coordination with staff from U.S. Department of Transportation, U.S. Environmental Protection Agency, Oregon Department of Environmental Quality, Oregon Department of Transportation (ODOT), TriMet, South Metro Area Regional Transit (SMART), and other regional, county and city agencies.

The 2021 -24 MTIP was adopted in July 2020 and was incorporated into the 2021 -24 STIP. Amendments to the MTIP and development of the 2024 -27 MTIP are included as part of the Metropolitan Transportation Improvement Program work program.

The short-range metropolitan TIP includes the following required elements:

- A priority list of proposed federally supported projects and strategies to be carried out within the TIP period.
- A financial plan that demonstrates how the TIP can be implemented.
- Descriptions of each project in the TIP.
- Programming of funds in year of expenditure dollars.
- Documentation of how the TIP meets other federal requirements such as addressing the federal planning factors and making progress toward adopted transportation system performance targets.
- The MTIP also includes publication of the annual list of obligated projects. The most recent publication was provided in December 2020. All prior year obligation reports are available on the Metro website.

d. Congestion Management Process (CMP)

The 2007 SAFETEA-LU federal transportation legislation updated requirement for a Congestion Management Process (CMP) for metropolitan planning organizations (MPOs) in Transportation Management Areas (TMAs – urban areas with a population exceeding 200,000), placing a greater emphasis on management and operations and enhancing the linkage between the CMP and the long-range regional transportation plan (RTP) through an objective-driven, performance-based approach. MAP-21 and FAST Act retained the CMP requirement while enhancing requirements for congestion and reliability monitoring and reporting. The most recent federal transportation legislation, the Infrastructure Investment and Jobs Act (IIJA), retained the CMP requirement set forth in MAP-21.

A CMP is a systematic approach for managing congestion that provides information on transportation system performance. It recommends a range of strategies to minimize congestion and enhance the mobility of people and goods. These multimodal strategies include, but are not limited to, operational improvements, travel demand management, policy approaches, and additions to capacity. The region's CMP will continue to advance the goals of the 2014 RTP and strengthen the connection between the RTP and the Metropolitan Transportation Improvement Program (MTIP).

The goal of the CMP is to provide for the safe and effective management and operation of new and existing transportation facilities through the use of demand reduction and operational management strategies. As part of federal transportation performance and congestion management monitoring and reporting, Metro also continues to address federal MAP-21 and IIJA transportation performance monitoring and management requirements that were adopted as part of the 2018 Regional Transportation Plan (RTP). The performance targets are for federal monitoring and reporting purposes and are coordinated with the Oregon Department of Transportation (ODOT), TriMet, South Metro Area Regional Transit (SMART) and C-TRAN. The regional targets support the region's Congestion Management Process, the 2018 policy guidance on safety, congestion and air quality, and complements other performance measures and targets contained in Chapter 2 of the 2018 RTP.

e. Air Quality

The Air Quality Program ensures the Regional Transportation Plan (RTP) and the Metropolitan Transportation Improvement Program (MTIP) for the Portland metropolitan area address state and federal regulations and coordinates with other air quality initiatives in the region.

While the region is no longer an active Maintenance Area for Ozone precursors or Carbon Monoxide (CO) and therefore is not required to complete air quality conformity analysis and findings for those pollutants for each RTP and MTIP update, the region is still required to comply with the State Implementation Plan (SIP) requirements that were developed and adopted in response to previously being out of compliance for those pollutants. The SIP requirements still in effect include the Transportation Control Measures (TCMs) adopted within the Ozone and CO SIPs.

Most immediately relevant of the TCMs is the requirement to annually monitor the region's motor vehicle miles traveled (VMT) per capita and institute spending and planning requirements if the rate increases significantly. Specifically, if the rate increases by 5% in a year, planning requirements are instigated to investigate the cause and propose remedies to reduce the VMT per capita rate. If the rate increases again in the second year by 5% or more, mandatory spending increases on programs that help reduce VMT would be instituted, potentially redirecting funds from other projects.

Metro also has agreements with the Oregon Department of Environmental Quality to cooperate on monitoring and analyzing emissions for all of the federal criteria pollutants and for other emissions known to impact human health as a part of the transportation planning and programming process. To do so, Metro keeps its transportation emissions model current to federal guidelines.

5. Planning Factors

The recently approved \$1.2 trillion Infrastructure Investment and Jobs Act (IIJA) includes \$550 billion for new programs and \$650 billion for the continuation of core programs, which have been previously authorized under the Fixing America's Surface Transportation (FAST) Act and other authorizations. This approval represents a significant amount of new funding and programs and largely protects the priorities of the Biden administration through and beyond his initial term of office (the transportation funding incorporated in this bill extends through federal FY 2026). While the bill covers a 10-year period, much of the funding is spread over five years.

Current requirements call for MPOs to conduct planning that explicitly considers and analyzes, as appropriate, eleven factors defined in federal legislation:

- 1. Support the economic vitality of the metropolitan area, especially by enabling global competitiveness, productivity and efficiency;
- 2. Increase the safety of the transportation system for motorized and non-motorized users;
- 3. Increase the security of the transportation system for motorized and non-motorized users;
- 4. Increase the accessibility and mobility of people and for freight;
- 5. Protect and enhance the environment, promote energy conservation, improve quality of life, and promote consistency between transportation improvements and state and local planned growth and economic development patterns;
- 6. Enhance the integration and connectivity of the transportation system, across and between modes, for people and freight;
- 7. Promote efficient system management and operation; and
- 8. Emphasize the preservation of the existing transportation system.
- 9. Improving transportation system resiliency and reliability;
- 10. Reducing (or mitigating) the storm water impacts of surface transportation; and
- 11. Enhancing travel and tourism.

	System Planning	High Capacity	
Factor	(RTP)	Funding Strategy (MTIP)	Transit (HCT)
	· · · · · · · · · · · · · · · · · · ·	` '	• •
1. Support Economic			2018 Regional Transit Strategy designed to
		•	Strategy designed to
Vitality	promote economic	policies on economic	support continued
	development.	development and	development of regional
	Industrial areas and	promotion of	centers and central city
	intermodal facilities	"primary" land use	by increasing transit
	identified in policies as	element of 2040	accessibility to these
	"primary" areas of focus for	development such as	locations.
	planned improvements.	centers, industrial	HCT improvements
	 Comprehensive, multimodal 	areas and intermodal	identified in the 2018
	freight improvements that	facilities.	Regional Transit Strategy
	link intermodal facilities to	 Special category for 	for major commute
	industry are detailed for 20-	freight improvements	corridors lessen need for
	year plan period.	in Metro allocation	major capacity
	 Highway LOS policy tailored 	process calls out the	improvements in these
	to protect key freight	unique importance for	locations, allowing for
	corridors.	these projects.	freight improvements in
	• The 2018 RTP recognizes	 Coordinate with ODOT 	other corridors.
	need for freight linkages to	allocations to support	
	destinations beyond the	their Transportation	
	region by all modes.	Plan Goal 3 of	
		Economic Vitality for	
		all investments, and	
		includes a specific	
		project funding	
		program, the	
		Immediate	
		Opportunity Fund,	
		that supports local	
		development projects	
		which demonstrate	
		job growth.	
2. Increase	• The 2018 RTP policies call out	All Metro allocation	Station area planning for
Safety	safety as a primary focus for	projects rated	proposed HCT
	improvements to the system.	according to specific	improvements is primarily
	Safety is identified as one of	safety criteria.	driven by pedestrian
	three implementation	All Metro allocation	access and safety
	priorities for all modal	projects must be	considerations.
	systems (along with	consistent with	
	preservation of the system	regional street design	
	and implementation of the	guidelines that provide	
	region's 2040-growth	safe designs for all	
	management strategy).	modes of travel.	

	System Planning	Funding Strategy	High Capacity
Factor	(RTP)	(MTIP)	Transit (HCT)
		Coordinate with ODOT All Roads Transportation Safety funding program select projects with proven safety elements to address high crash sites/corridors.	
3. Increase Security	The 2018 RTP calls for implementing investments to increase system monitoring for operations, management, and security of the regional mobility corridor system.	 Coordinate with ODOT on implementation of their Transportation Plan Goal 5 of Safety and Security. Looking to incorporate recommendations from the current Metro area Emergency Transportation Routes technical study and any follow-up studies into funding programs. TriMet has updated its approach and investments in public safety and security utilizing recommendations from its Transit Public Safety Advisory Committee to address racial justice issues. 	System security has been a routine element of the HCT program, and does not represent a substantial change to current practice.

Table 1: Federal Transportation Planning Factors System Planning Funding Strategy High Canasity				
Fastan	System Planning	Funding Strategy	High Capacity	
Factor	(RTP)	(MTIP)	Transit (HCT)	
4. Increase Accessibility	 The 2018 RTP policies are organized on the principle of providing accessibility to centers and employment areas with a balanced, multimodal transportation system. The policies also identify the need for freight mobility in key freight corridors and to provide freight access to industrial areas and intermodal facilities. 	 Measurable increases in accessibility to priority land use elements of the 2040-growth concept is a criterion for all projects. The MTIP program places a heavy emphasis on non-auto modes in an effort to improve multi-modal accessibility in the 	 The planned HCT improvements in the region will provide increased accessibility to the most congested corridors and centers. Planned HCT improvements provide mobility options to persons traditionally underserved by the transportation system. 	
5. Protect Environment and Quality of Life	 The 2018 RTP is constructed as a transportation strategy for implementing the region's 2040-growth concept. The growth concept is a long-term vision for retaining the region's livability through managed growth. The 2018 RTP system has been "sized" to minimize the impact on the built and natural environment. The region has developed an environmental street design guidebook to facilitate environmentally sound transportation improvements in sensitive areas, and to coordinate transportation project development with regional strategies to protect endangered species. The 2018 RTP conforms to the Clean Air Act. 	region. The MTIP implements the Transportation Control Measures (TCMs) of the air quality SIP for CO and Ozone related emissions. The MTIP focuses on allocating funds for clean air (CMAQ), livability (Transportation Enhancement) and multi- and alternative modes (STIP). Bridge projects in lieu of culverts have been funded through the MTIP and other regional sources to enhance endangered salmon and steelhead passage.	 Light rail improvements provide emission-free transportation alternatives to the automobile in some of the region's most congested corridors and centers. HCT transportation alternatives enhance quality of life for residents by providing an alternative to auto travel in congested corridors and centers. 	

	System Planning Funding Strategy High Capacity		
Factor	(RTP) (MTIP) Transit (HCT)		
ructor	Many new transit, bicycle,	(101111)	Transic (ITCT)
5. Protect	pedestrian and TDM projects		
Environment			
	have been added to the plan		
and Quality of	in recent updates to provide		
Life (continued)	a more balanced multi-modal		
	system that maintains		
	livability.		
	• 2018 RTP transit, bicycle,		
	pedestrian and TDM projects		
	planned for the next 20 years		
	will complement the compact		
	urban form envisioned in the		
	2040 growth concept by		
	promoting an energy-		
	efficient transportation		
	system.		
	 Metro coordinates its system 		
	level planning with resource		
	agencies to identify and		
	resolve key issues.		
6. System	• The 2018 RTP includes a	 Projects funded 	Planned HCT
Integration/	functional classification	through the MTIP	improvements are closely
Connectivity	system for all modes that	must be consistent	integrated with other
	establishes an integrated	with regional street	modes, including
	modal hierarchy.	design guidelines and	pedestrian and bicycle
	• The 2018 RTP policies and	the RTP that has	access plans for station
	Functional Plan* include a	resolved system	areas and park-and-ride
	street design element that	integration and	and passenger drop-off
	integrates transportation	connectivity issues.	facilities at major stations.
	modes in relation to land use	 Freight improvements 	
	for regional facilities.	are evaluated	
	• The 2018 RTP policies and	according to resolving	
	Functional Plan include	potential conflicts with	
	connectivity provisions that	other modes.	
	will increase local and major	other modes.	
	street connectivity.		
	• The 2018 RTP freight policies		
	and projects address the intermodal connectivity		
	•		
	needs at major freight		
	terminals in the region.		
	The intermodal management		
	system identifies key		

Contain Planning - Sounding Chartery - High Connector			
	System Planning	Funding Strategy	High Capacity
Factor	(RTP)	(MTIP)	Transit (HCT)
	intermodal links in the region.		
7. Efficient Management & Operations	 The 2018 RTP policy chapter includes specific system management policies aimed at promoting efficient system management and operation. Proposed 2018 RTP projects include many system management improvements along regional corridors. The 2018 RTP financial analysis includes a comprehensive summary of current and anticipated operations and maintenance costs. 	 The regional travel options (RTO) and TSMO programs are funded through Metro allocations, TDM/TSMO is encouraged to be included in the scope of capital projects to reduce SOV pressure on congested corridors. ODOT also provides funding support to TDM and TSMO programs. TriMet and SMART both operate TDM and Employer commute reduction programs. 	Proposed HCT improvements include redesigned feeder bus systems that take advantage of new HCT capacity and reduce the number of redundant transit lines.
8. System Preservation	 Proposed 2018 RTP projects include major roadway preservation projects. The 2018 RTP financial analysis includes a comprehensive summary of current and anticipated operations and maintenance costs. 	 Reconstruction projects that provide long-term maintenance are identified as a funding priority. The ODOT Fix-It program and TriMet and SMART Preventive Maintenance programs that fund system preservation are two of the largest investment areas in the MTIP. 	The 2018 RTP financial plan includes the 30-year costs of HCT maintenance and operation for planned HCT systems.
9. Resilience and Reliability	The 2018 RTP policy chapter includes specific system resilience and reliability policies aimed at promoting predictable system management and operation needed to meet	Projects funded through the MTIP must be adopted as part of the 2018 RTP and thereby found to be consistent with RTP policies for	HCT projects defined in the 2018 RTP are part of a regional reliability strategy, as defined in RTP policy and evaluated in the RTP systems analysis of proposed investments.

	System Planning	Funding Strategy	High Capacity
Factor	(RTP)	(MTIP)	Transit (HCT)
	broader RTP outcomes, such as economic vitality and transportation equity.	resiliency and reliability through systems analysis of proposed RTP investments. • MTIP coordination with ODOT's efforts to incorporate resilience into the Fix-It funding program including the effects of climate change on asset management approach to their maintenance projects.	
10. Stormwater Mitigation	 The 2018 RTP policy chapter includes specific stormwater management policies that shaped the projects and programs in the plan. Street design best practices for implementing the 2018 RTP stormwater policies were published in the 2019 Designing Livable Streets guidelines. 	Projects funded through the MTIP must be consistent with regional street design policy for stormwater management in the 2018 RTP and the 2019 Livable Streets guidelines that implement the policy.	HCT projects funded through the MTIP must be designed to be consistent with regional street design policy for stormwater management in the 2018 RTP and the 2019 Livable Streets guidelines.
11. Enhanced Travel and Tourism	 The 2018 RTP policy chapter includes specific system management policies aimed at promoting economic vitality, including travel and tourism as key components of the regional economy. Proposed 2018 RTP projects were evaluated for consistency with regional policies as part of plan adoption. 	Projects funded through the MTIP must be adopted as part of the 2018 RTP and thereby found to be consistent with RTP policies for promoting economic vitality, including enhancing travel and tourism.	HCT projects defined in the 2018 RTP are part of a regional economic vitality strategy, as defined in RTP policy and evaluated in the RTP systems analysis of proposed investments.

Factor	System Planning	Funding Strategy	High Capacity
	(RTP)	(MTIP)	Transit (HCT)

^{*} Functional Plan = Urban Growth Management Functional Plan, an adopted regulation that requires local governments in Metro's jurisdiction to complete certain planning tasks.

MAP-21 also requires state DOTs and MPOs to establish performance measures and set performance targets for each of the seven national goal areas to provide a means to ensure efficient investment of federal transportation funds, increase accountability and transparency, and improve investment decision-making. The MAP-21 national goal areas are:

- 1. Safety
- 2. Infrastructure condition
- 3. Congestion reduction
- 4. System reliability
- 5. Freight movement and economic vitality
- 6. Environmental sustainability
- 7. Reduce project delivery delays

6. Public Involvement

Federal regulations place significant emphasis on broadening participation in transportation planning to include key stakeholders who have not historically been involved in the planning process, including the business community, members of the public, community groups, and other governmental agencies. Effective public involvement will result in meaningful opportunities for the public to participate in the planning process.

Metro is committed to transparency and access to decisions, services and information for everyone throughout the region. Metro strives to be responsive to the people of the region, provide clear and concise informational materials and address the ideas and concerns raised by the community. Public engagement activities for decision-making processes are documented and given full consideration.

Metro's public involvement practices follow the agency's Public Engagement Guide (formerly the Public Involvement Policy for Transportation Planning) which reflects changes in the federal transportation authorization act, MAP-21. Metro's public involvement policies establish consistent procedures to ensure all people have reasonable opportunities to be engaged in planning and policy process. Procedures include outreach to communities underserved by transportation projects, public notices and opportunities for comment. The policies also include nondiscrimination standards that Metro, its subcontractors and all local governments must meet when developing or implementing projects that receive funding through Metro. When appropriate, Metro follows specific federal and state direction, such as those associated with the National Environmental Policy Act and Oregon Department of Land Conservation and Development rules, on engagement and notice and comment practices.

In 2012, Metro created a new public engagement review process, designed to ensure that Metro's public involvement is effective, reaches diverse audiences and harnesses emerging best practices.

Title VI – In April 2022, Metro completed and submitted its Title VI Plan to ODOT. This plan is now being implemented through updates to Metro's RTP and MTIP, and through corridor planning and other agency activities in the region. It includes both a non-discrimination policy and complaint procedure. In December 2019, Metro submitted its updated Limited English Proficiency Plan as part of an updated Title VI Program to FTA. The next Title VI Plan will be released in 2027. The most recent Title VI Annual Compliance Report for ODOT, covering a 12 month period from July 1, 2020, through June 30, 2021 was accepted by ODOT December 30, 2021. The next annual report will be due Oct. 1, 2022, covering July 1, 2021 to June 30, 2022.

Environmental Justice – The intent of environmental justice (EJ) practices is to ensure the needs of minority and disadvantaged populations are considered and the relative benefits/impacts of individual projects on local communities are thoroughly assessed and vetted. Metro continues to expand and explore environmental justice efforts that provide early access to and consideration of planning and project development activities. Metro's EJ program is organized to communicate and seek input on project proposals and to carry those efforts into the analysis, community review and decision-making processes.

Title VI and Environmental Justice in action – The information from and practices for engaging underserved communities were applied to the 2018 Regional Transportation Plan (RTP) update and the 2018-21 Metropolitan Transportation Improvement Program (MTIP), particularly in the civil

rights assessment, which sought to better assess the benefits and burdens of regional, programmatic investments for these communities. Using the information from the RFFA process and engaging advocates helped define and determine thresholds for analysis of effects on communities of color, with limited English proficiency and with low-income as well as communities of older and younger adults.

Diversity, Equity and Inclusion – In 2010, Metro established an agency diversity action team. The team is responsible for identifying opportunities to collaboratively develop and implement sustainable diversity initiatives across and throughout the agency. Metro's diversity efforts are most evident in three areas: Contracts and Purchasing, Community Outreach, and Recruitment and Retention. Metro initiated the Equity Strategy Program, with the objective of creating an organizing framework to help Metro consistently incorporate equity into policy and decision-making. In 2014 as a result of the work of the diversity action team, Metro's communication department explicitly identified a community engagement division, with a focus on better engaging historically underrepresented communities. These efforts aim to go beyond current regulations and guidance for engaging and considering the needs of and effects on communities of color, with limited English proficiency and with low incomes, but work in coordination with Metro's Title VI and Environmental Justice civil rights program. The *Strategic Plan to Advance Racial Equity, Diversity, and Inclusion* was adopted in June 2016.

7. <u>Disadvantaged Business Enterprise</u>

The Metro Disadvantaged Business Enterprise (DBE) seeks to achieve the following:

- Ensure nondiscrimination in the award and administration of assisted contracts;
- Create a level playing field on which DBEs can compete fairly for assisted contracts;
- Ensure that the DBE Program is narrowly tailored in accordance with applicable law:
- Ensure that only firms that fully meet 49 CFR 26 eligibility standards are permitted to participate as DBE's;
- Help remove barriers to the participation of DBEs in assisted contracts; and
- Assist the development of firms that can compete successfully in the marketplace outside the DBE program.

Policy Statement

Metro is committed to the participation of Disadvantaged Business Enterprise (DBEs) in Metro contracting opportunities in accordance with 49 Code of Federal Regulations (CFR) Part 26, Effective March 4, 1999.

It is the policy of Metro to practice nondiscrimination on the basis of race, color, sex, and/or national origin in the award and administration of Metro assisted contracts. The intention of Metro is to create a level playing field on which DBEs can compete fairly for contracts and subcontracts relating to Metro planning and professional service activities.

The Metro Council is responsible for establishing the DBE policy for Metro. The Executive Officer is responsible to ensure adherence to this policy. The Assistant Director of Administrative Services and the DBE Outreach Coordinator are responsible for the development, implementation and monitoring of the DBE program for contracts in accordance with the Metro

nondiscrimination policy. It is the expectation of the Executive Officer that all Metro personnel shall adhere to the spirit, as well as the provisions and procedures, of the DBE program.

This policy will be circulated to all Metro personnel and to members of the community that perform or are interested in performing work on Metro contracts. The complete DBE Program for contracts goals and the overall annual DBE goals analysis are available for review at the:

Metro
Contracts Division
600 NE Grand Avenue
Portland, Oregon 97232

8. Americans with Disabilities Act

Metro is committed to ensuring its programs, services, facilities and events are inclusive and accessible to people with disabilities. Over the last two decades Metro has completed reviews of its facilities and periodically reviews its policies and practices for compliance with a variety of laws, including the Title II of the Americans with Disabilities Act (ADA) and Section 504 of the Rehabilitation Act. Metro also systematically reviews new policies and practices for conformance to the requirements of federal and state civil rights and employment laws and requires design professionals, construction contractors and in-house maintenance staff to follow accessible design and construction standards, including the ADA Standards for Accessible Design and the Oregon Structural Specialty Code, during all new construction and renovations.

Metro provides services for people with disabilities –services include: devices and systems assistive listening devices, signage, American Sign Language or audio described interpretation, open captioning, Braille, etc.

An ADA self-evaluation that identifies universal access barriers and describes the methods to remove the barriers was completed in July 2019. Many improvements are slated as part of the building's maintenance schedule; a fully specified timeline and budget forecast was developed the following year. The development of the self-assessment and transition plan for the Metro Regional Center building included engagement of staff and the public. The evaluation of programs is underway this year, the self-evaluation and transition plan is expected to conclude in December 2022. This process also includes engagement with staff and the public.

9. Lobbying

Annually Metro certifies compliance with 49 CFR 20 through the FTA TEAM system and will file the Disclosure of Lobbying Activities form pursuant to 31 USC 1352. A Metro employee outside of the Planning & Development Department and MPO staff does provide support to local elected officials who communicate regional priorities for updates to federal transportation policy and project funding to members of Congress (and potentially federal staff in the future). No federal funds are used to support these activities.

STAFF REPORT

IN CONSIDERATION OF RESOLUTION NO.23-5317, FOR THE PURPOSE OF ADOPTING THE FISCAL YEAR 2023-24 UNIFIED PLANNING WORK PROGRAM AND CERTIFYING THAT THE PORTLAND METROPOLITAN AREA IS IN COMPLIANCE WITH FEDERAL TRANSPORTATION PLANNING REQUIREMENTS

Date: April 7, 2023 Prepared by: John Mermin, john.mermin@oregonmetro.gov

Department: Planning

Meeting Date: May 18, 2023

ISSUE STATEMENT

The Unified Planning Work Program (UPWP) is developed annually and documents metropolitan transportation planning activities performed with federal transportation funds (and other regionally significant planning efforts).

ACTION REQUESTED

Staff will be seeking Approval of the 2023-2024 UPWP at the May 18 JPACT and Council meetings.

IDENTIFIED POLICY OUTCOMES

The near-term investment strategy contained in the 2018 Regional Transportation Plan (RTP) focuses on key priorities for the purpose of identifying transportation needs, including projects and the planning activities contained in the UPWP. These investment priorities include a specific focus on four key outcomes:

- Equity
- Safety
- Managing Congestion
- Climate

The planning activities within the UPWP are consistent with 2018 RTP policies and intend to help the region achieve these outcomes.

POLICY QUESTION(S)

Does the UPWP adequately correlate to the 2018 RTP Policy outcomes (described above) within the UPWP project descriptions?

POLICY OPTIONS FOR COUNCIL TO CONSIDER

None recommended for this action.

STAFF RECOMMENDATIONS

Approve Resolution No. 23-5317 adopting a UPWP for the Fiscal Year 2023-24 and certifying that the Portland metropolitan area is in compliance with federal transportation planning requirements.

STRATEGIC CONTEXT & FRAMING COUNCIL DISCUSSION

How does this advance Metro's racial equity goals?

The UPWP contains Metro's Title VI and Civil Rights work plan which is basis for the agency's equity work.

How does this advance Metro's climate action goals?

UPWP contains Metro's Climate Smart work program as well as related activities that implement Metro's Climate Smart Strategy.

Community Feedback

The UPWP includes Metro's Public engagement work plan which supports community outreach across all the broader work program.

Legal Antecedents

This resolution adopts a UPWP for the Portland Metropolitan area, as defined in Title 23 of the Code of Federal Regulations, Parts 450 and 420 and title 49, of the Code of Federal Regulations, Part 13. This resolution also certifies that the Portland metropolitan area is in compliance with Federal transportation planning requirements, as defined in Title 23 of the Code of Federal Regulations, Parts 450 and 500, and title 49, of the Code of Federal Regulations, Part 613.

Anticipated Effects

Approval means that grants can be submitted and contracts executed so work can commence on July 1, 2023 in accordance with established Metro priorities.

<u>Financial Implications</u>

Approval of this resolution is a companion to the UPWP. It is a prerequisite to receipt of Federal planning funds and is, therefore, critical to the Metro budget. The UPWP matches projects and studies reflected in the proposed Metro budget submitted by the Metro Chief Operating Officer to the Metro Council. The UPWP is subject to revision in the final adopted Metro budget.

BACKGROUND

What the UPWP Is

The Unified Planning Work Program (UPWP) is developed annually by Metro as the Metropolitan Planning Organization (MPO) for the Portland Metropolitan Area. It is a federally-required document that serves as a guide for transportation planning activities to be conducted over the course of each fiscal year, beginning on July 1st. Included in the UPWP are descriptions of the transportation planning activities, the relationships between

them, and budget summaries displaying the amount and source of state and federal funds to be used for planning activities. The UPWP is developed by Metro with input from local governments, TriMet, the Oregon Department of Transportation (ODOT), the Federal Highway Administration (FHWA), and the Federal Transit Administration (FTA). It helps ensure efficient use of federal planning funds. The UPWP may be amended periodically as projects change or new projects emerge.

What the UPWP Is not

The UPWP is not a regional policy making document and does not make any funding allocations. Instead, the UPWP reflects decisions already made by JPACT, the Metro Council and/or the state legislature on funding and policy. The UPWP does not include construction, design or preliminary engineering projects. It only includes regionally significant planning projects (primarily those that will be receiving federal funds) for the upcoming fiscal year.

UPWP Adoption process

A link to download the Draft UPWP was sent out to Federal and State reviewers (and TPAC) on January 27. The required Federal and State consultation was held on March 6. Edits were made to reflect input from the consultation and TPAC. At its April 7 meeting, TPAC recommended adoption of the UPWP.

Staff will provide informational briefings to in April and then will ask for adoption at the May 18 JPACT and Council meetings. Staff will transmit the adopted UPWP to Federal & State partners by May 20. This allows time for the IGA to be signed by Metro's COO prior to June 30, allowing for federal funding to continue flowing into the region without delay.

Annual Self-Certification

As an MPO, Metro must annually undergo a process known as self-certification to demonstrate that the Portland metropolitan region's planning process is being conducted in accordance with all applicable federal transportation planning requirements, as a prerequisite to receiving federal funds. The annual self-certification is processed in tandem with the Unified Planning Work Program (UPWP) and documents that Metro has met those requirements. Required self-certification areas include:

- Metropolitan Planning Organization (MPO) designation
- Geographic scope
- Agreements
- Responsibilities, cooperation and coordination
- Metropolitan Transportation Planning products
- Planning factors
- Public Involvement
- Title VI
- Environmental Justice
- Disadvantaged Business Enterprise (DBE)
- Americans with Disabilities Act (ADA)

- Construction Contracts
- Lobbying

Each of these areas is discussed in Exhibit B to Resolution No. 23-5317

Additionally, every four years, Metro undergoes a quadrennial certification review (with the Federal Transit Administration [FTA] and Federal Highway Administration [FHWA]) to ensure compliance with federal transportation planning requirements. The most recent quadrennial certification review occurred in December 2020. Metro has provided a table in the Appendix of the 2023-24 UPWP that describes progress in addressing the Federal Corrective Actions included in the 2020 review.

A 7777	ГΛ	CII	R A		רו	CC
AT]	ΙA	LН	IVI	Ŀ	NI	13

N	on	ρ
ıv		•

- Is legislation required for Council action? X□ **Yes** □ No
- If yes, is draft legislation attached? X□ Yes □ No

Council Discussion of FY 2023-24 Approved Budget

Presentations

Metro Council Meeting
Thursday, May 18th, 2023

STAFF REPORT

FOR THE PURPOSE OF THE COUNCIL TO DISCUSS THE FY 2023-24 APPROVED BUDGET AND TO PROVIDE OPPORTUNITY FOR PUBLIC TESTIMONY

Date: May 2, 2023 Prepared by:

Patrick Dennis, Budget Coordinator

Department: Office of the Chief Operating

Officer

Presented by:

Marissa Madrigal, Chief Operating Officer Brian Kennedy, Chief Financial Officer

Meeting date: May 18, 2023 Length: 60 minutes

ISSUE STATEMENT

This meeting provides an opportunity for Council to discuss the FY 2023-24 Approved Budget in the context of the Council priorities, strategic framework, racial equity outcomes, and climate action goals.

This is a Public Hearing and public testimony will be taken by interested members of the public and agency stakeholders. Information shared at this meeting will help to guide the development of the FY 2023-24 Adopted Budget. The vote to adopt the budget is currently scheduled for June 22, 2023.

ACTIONS REQUESTED

- Council discussion and feedback on the FY 2023-24 Approved Budget.
- Council consideration of public testimony.

IDENTIFIED POLICY OUTCOMES

Development of the FY 2023-24 Adopted Budget that aligns with Council priorities.

POLICY QUESTIONS

Specific factors for Council consideration *may* include:

- Does the Council require any further explanation, or can any actions be taken, to enhance the Council's understanding of the Approved Budget?
- After robust Council discussion and thoughtful consideration of public testimony, does the Council intend to amend the Approved Budget?
 - If applicable, are Council amendments to the Approved Budget within the 10% appropriation increase limit by fund?

POLICY OPTIONS FOR COUNCIL TO CONSIDER

Each department's budget has individual items that should achieve outcomes specifically addressed by Council through the strategic framework. Council can support the budget in whole or in part, and modify individual items or larger program requests.

STAFF RECOMMENDATIONS

The Chief Operating Officer and Chief Financial Officer recommend that Council consider all public testimony and extensively discuss the FY 2023-24 Approved Budget, to ensure that the Adopted Budget aligns with Council priorities.

STRATEGIC CONTEXT & FRAMING COUNCIL DISCUSSION

Each department's FY 2023-24 base budget was developed following the Chief Financial Officer's budget instructions released in early December 2022. The base budgets allow departments to continue existing programs and projects as adjusted for various factors such as inflation, COLAs, etc.

New programs, projects, additional appropriations, and FTE are requested through the department's budget modification request process. These requests were reviewed and analyzed by the Chief Operating Officer, Deputy Chief Operating Officers, Chief Financial Officer, and General Manager of Visitor Venues. Approved requests were built into the Proposed Budget, released on April 7, 2023, and presented by the Chief Operating Officer, in their capacity as the Budget Officer, on April 11, 2023, with their budget message.

The Council, acting as Budget Committee, deliberated on the Proposed Budget, provided opportunity for public testimony, and voted to approve the budget on May 11, 2023.

Legal Antecedent

The preparation, review and adoption of Metro's annual budget is subject to the requirements of Oregon Budget Law, ORS Chapter 294. The Chief Operating Officer, acting in their capacity as the designated Budget Officer, is required to present a balanced budget to Council, acting in their capacity as Metro's Budget Committee.

BACKGROUND

The Budget Officer presented the Metro Council, acting in their capacity as the Budget Committee, the FY 2023-24 Proposed Budget to fully deliberate and to provide guidance in the development of the FY 2023-24 Approved Budget. The Council will hold robust discussions, with multiple opportunities for public input, to develop the FY 2023-24 Adopted Budget that aligns with their priorities.

Resolution No. 23-5322, For the Purpose of Selectin Scale Community Visions Projects and Awarding	ng Three Parks and Nature Bond Large g Funding for the Initial Program Cycle Resolutions
	Metro Council Meeting Thursday, May 18 th , 2023

BEFORE THE METRO COUNCIL

FOR THE PURPOSE OF SELECTING THREE)	RESOLUTION NO. 23-5322
PARKS AND NATURE BOND LARGE SCALE)	
COMMUNITY VISIONS PROJECTS AND)	Introduced by Chief Operating Officer
AWARDING FUNDING FOR THE INITIAL)	Marissa Madrigal in concurrence with
PROGRAM CYCLE)	Council President Lynn Peterson

WHEREAS, on June 6, 2019, the Metro Council referred to the Metro area voters a ballot measure authorizing the issuance of general obligation bonds in an amount not to exceed \$475,000,000.00 for the purpose of funding natural area and water quality protection and to connect people to nature close to home (the "Bond Measure"); and

WHEREAS, at the general election held on November 5, 2019, the Metro Area voters approved the Bond Measure, thereby creating a program under which a portion of the total Bond Measure proceeds would be allocated to funding large-scale projects that uplift communities by leveraging nature to achieve benefits such as job opportunities, affordable housing and safe, reliable transportation with a Council designated review cycle and selection process (referred to hereafter as the "large scale community visions Program" or "Program"); and

WHEREAS, in June 2022, the Metro Council approved a large scale community visions program pilot handbook (the "Handbook") that identified the desired outcomes for investments and eligibility requirements for the initial cycle of Program funding;

WHEREAS, Metro thereafter issued a notice of Program funding availability for \$10 million, resulting in three complete funding applications from (1) the Trust for Public Land and Oregon State University for acquisition of private timber site in the Tualatin Mountains area (the "Tualatin Mountains Acquisition Project") (2) Waterfront Education Park Development by Oregon Museum of Science and Industry, Columbia River Inter-tribal Fish Commission, Prosper Portland (the "OMSI Waterfront Education Park Project") and (3) Albina Vision Trust for site acquisition adjacent to the Willamette River (the "AVT Acquisition Project")

WHEREAS, Parks and Nature staff has reviewed and evaluated the applications and has determined that all three proposed projects are of regional significance that will increase access to nature for people in urban areas and improve the resilience of urban natural areas;

WHEREAS, the Metro Council has reviewed Parks and Nature staff's evaluations; now therefore

BE IT RESOLVED THAT

- 1. The Metro Council hereby finds that the Tualatin Mountain Acquisition Project advances the vision and goals set forth in the Bond Measure and the intent of the Large-Scale Community Visions Program;
- 2. The Metro Council hereby finds that the OMSI Waterfront Education Park Project advances the vision and goals set forth in the Bond Measure and the intent of the Large-Scale Community Visions Program;
- 3. The Metro Council hereby finds that the AVT Acquisition Project advances the vision and goals set forth in the Bond Measure and the intent of the Large-Scale Community Visions Program;

- 4. The Metro Council awards the Tualatin Mountain Acquisition Project up to \$3.5 million of funding, conditioned on eligibility requirements being satisfied and the successful execution of final funding agreements with Metro;
- 5. The Metro Council awards the OMSI Waterfront Education Park Project up to \$7 million of funding, conditioned on eligibility requirements being satisfied and the successful execution of final funding agreements with Metro;
- 6. The Metro Council awards the AVT Acquisition Project up to \$5 million of funding, conditioned on eligibility requirements being satisfied and the successful execution of final funding agreements with Metro;
- 7. The Metro Council hereby directs the Metro Chief Operating Officer to collaborate with each of the applicants and partners to increase project readiness and authorizes the COO to negotiate and execute individual funding agreements for each project, not to exceed \$10 million in large scale community visions pilot funding, when Program conditions have been met.

ADOPTED by the Metro Council this day	of, 2023.
	Lynn Peterson, Council President
Approved as to Form:	
Carrie MacLaren, Metro Attorney	_

STAFF REPORT

IN CONSIDERATION OF RESOLUTION NO. 23-5322, FOR THE PURPOSE OF SELECTING THREE PARKS AND NATURE BOND LARGE SCALE COMMUNITY VISIONS PROJECTS AND AWARDING FUNDING FOR THE INITIAL PROGRAM CYCLE

Date: May 4, 2023 Prepared by: Beth Cohen, Linda Bartolini

Department: Parks and Nature Venegas, Ashley McCarron

Meeting: May 18, 2023 Presenters: Jon Blasher, MG Devereux

ISSUE STATEMENT

In November 2019, voters in greater Portland overwhelmingly approved a \$475 million parks and nature bond. All six programs in the bond are launched and making investments in parks, trails and natural areas across the region.

The Metro Council created the bond's large scale community visions program to support projects that uplift communities by leveraging nature to achieve benefits such as job opportunities, affordable housing, and safe reliable transportation. In 2022, the Metro Council approved a pilot program handbook to govern an initial solicitation of up to \$10 million for projects that meet the bond and program criteria and goals. Staff have compiled information and evaluation from the following three applications submitted for Council consideration and review.

- Trust for Public Land and Oregon State University for acquisition of private timber site in the Tualatin Mountains
- Waterfront Education Park Development by Oregon Museum of Science and Industry, Columbia River Inter-tribal Fish Commission and Prosper Portland
- ➤ Albina Vision Trust for site acquisition adjacent to the Willamette River

Approval of Resolution No. 23-5322 allows staff to advance Council direction to award funding to all three proposed projects through successful executed funding agreements.

ACTION REQUESTED

Council consideration and approval of Resolution No. 23-5322.

IDENTIFIED POLICY OUTCOMES

Metro Council direction has and will continue to shape the large scale community visions (LSCV) program to help deliver investment in habitat preservation, restoration, and access to nature.

Eligibility with bond legal requirements, bond criteria and program goals

After hearing staff present on each of the three applications, the Metro Council has signaled that each proposed project has the potential to fully address the bond measure and program requirements as listed below. As a group, the three proposed projects offer significant investment in nature uplift and land protection and help catalyze and knit together advances in regional priority outcomes of housing, transportation, climate resilience and workforce. The three proposed

projects each require actions to meet bond legal requirements for a capitalizable asset that is publicly owned.

Requirement/criteria	Description
Bond legal requirements	Project results in a capital asset that is publicly owned
Program criteria from the bond	Improve access to nature for people
measure	
	Protect and reclaim rivers, increase tree canopy and/or
	restore or improve other important natural features in urban areas for the benefit of people and wildlife
	urban areas for the benefit of people and whome
	Create access to nature in a regional or town center,
	employment area or other areas identified as a priority for
	investment in Metro's 2040 Growth Concept
	Foster partnerships between public agencies and between
	the public and private sectors and/or catalyze private
	investment by focusing public investments and efforts on
	specific priority projects
	Meet a need identified by communities of color, Indigenous
	communities, people with low incomes and other historically marginalized communities
	marginanzeu communices
	Complement investments in affordable housing and transit
	or active transportation projects

Eligibility and alignment with pilot handbook

The Council-approved large scale community visions program pilot handbook builds on Council's direction in the bond measure by defining eligible projects for the pilot round and anticipating some, but not all of the potential complexities that accompany large projects of regional significance with both public and private interests and equities.

Requirement/criteria	Description
Defines eligible projects	Restoration projects: Create or renovate an asset to enhance fish habitat and/or wildlife connectivity by enhancing stream complexity with large woody debris, removing or replacing culverts to enhance fish passage and habitat, providing viewing platforms to reduce human impact on sensitive habitat, expanding tree canopy and the like.
	Urban transformation projects: Seek to shift the balance of marginal urban land use toward natural environment in the region's most urban settings by deindustrializing underutilized sites, removing environmental contamination or hazards to create or improve habitat, expanding tree canopy, and/or by doing ecological restoration that shifts

	marginal urban nature toward sustainable natural area nodes.
	Neighborhood livability projects: Seek to connect people to existing natural areas in ways that minimize negative impacts on natural habitats and their functionality, including but not limited to expanding the tree canopy.
Fits within parameters of pilot round	Up to \$10 million in funding awards; projects must have \$2 million in nature uplift with a \$6 million project cost
	The minimum grant amount is \$1,000,000. The total project requires match of \$5 for every \$1 of Metro funding.

STAFF RECOMMENDATION

Staff recommends that the Metro Council approve Resolution No. 23-5322 to select three large scale community visions projects to receive funding. However, given that this program is new to Metro, the Metro Chief Operating Officer (COO) also recommends the following supportive activities to ensure that staff can carry out Council's policy objectives, support a successful pilot round, right-size Metro's role in project development and match appropriate resources to project needs.

Considerations for maximizing funding allocation

In order to be responsive to Council direction to maximize the impact of the pilot and future rounds, the COO recommends not exceeding the \$10 million threshold of the pilot round by exploring relevant funding opportunities across the entire parks and nature bond that may be better matched to these projects, including, but not limited to, the protect and restore land program as well as other grant programs within Metro.

Right-sizing Metro's role and support of each proposed project

In order to be responsive to Council's direction to work with each of the applicants to become ready to receive the funding awards, the COO will direct Metro staff invest needed time, technical support and collaboration with the goal of realizing the potential of each of these proposed projects on bond criteria and program goals and executing a funding agreement that specifies an award amount.

However, the COO recommends that the Metro Council should carefully consider the risks, liabilities and tradeoffs with Metro serving as a site owner for any of these proposals. As needed, staff and Council would further examine the dynamics of Metro as a site owner related to liability, resources for site stewardship and maintenance, and precedent setting for future rounds of LSCV and other Metro grant programs.

Adjustments to current handbook and future rounds

The LSCV program is new to the parks and nature bond measure and Metro. The COO recommends that Metro Council and staff process the lessons learned from the pilot round to update the current program handbook and future rounds to better meet project opportunities, community needs and Council goals for the program based on:

• Feedback from letter of intent submitters and applicants

- Feedback from park providers and community partners who heard about the program and considered applying and those who haven't yet heard about or considered the program
- Feedback from Metro staff

Planned touchpoints with Council in the next 6-12 months

With the Metro Council's understanding that each of the projects will be ready to receive funding on a different timeline, the COO will provide an update to Council on progress towards readiness to execute initial funding agreements within three to six months of Council approval of Resolution No. 23-5322. In addition, the Metro COO will come back to Council if any of the dynamics of the three projects change from assumptions and expectations established in spring 2023. Finally, the COO plans to return to the Metro Council when each project is ready to finalize a funding agreement.

COMMUNTY INVOLVEMENT/INPUT

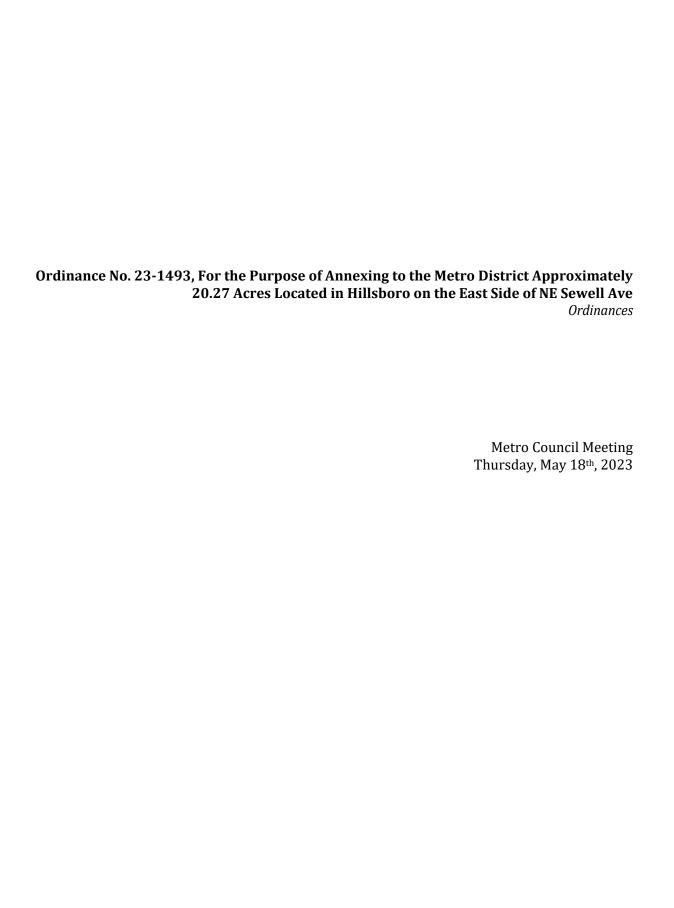
During the solicitation for letters of intent, Parks and Nature staff reached out to the region's park providers, jurisdictions and community-based organizations to understand project opportunities that may be eligible for the pilot round. Staff shared this opportunity through Metro's website, with hundreds of former and current Parks and Nature grant recipients and with housing and community development focused organizations through collaboration with the Planning, Development and Research Center team.

Staff met with over 10 different entities with potential project ideas to talk through eligibility for this pilot round. Several potential applicants signaled interest in the program but did not feel ready to apply in this project round. Before beginning the next funding cycle, staff will plan a robust outreach to strategy to ensure follow up with those entities as well as partners who are identified as a potential good fit for LSCV funding through other Parks and Nature and Metro grant programs and other partners across the region.

BACKGROUND

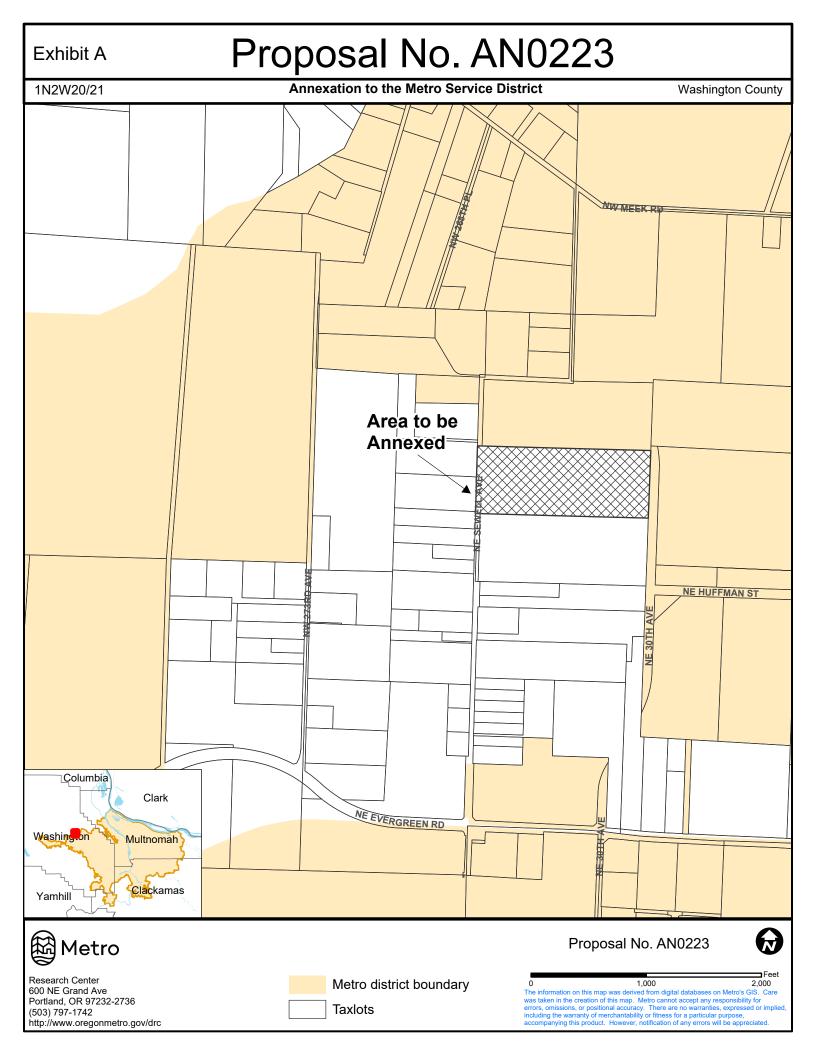
The large scale community visions program is intended to provide \$30 million in bond funds to help deliver significant investment in habitat preservation, restoration, and access to nature in coordinated and visionary capital projects. Council direction has further defined a large scale community vision project as a capital investment that uplifts community by returning natural environment to a central role in projects that seek to address job opportunities, affordable housing and safe, reliable transportation. These projects are transformative projects of regional significance that increase access to nature for people in urban areas and/or improve the resilience of urban natural areas. By leveraging other public and private investments, these capital projects will also support improvements in affordable housing and safe, reliable transportation, and job creation.

In Spring 2022, Metro Council approved a handbook for a pilot project solicitation of up to \$10 million, which received four letters of interest and three full applications. In April 2023, the Metro Council reviewed the staff evaluation of the different applications and directed staff to return with a COO recommendation for advancing all three projects for eventual funding awards.



BEFORE THE METRO COUNCIL

Connor Ayers, Recording Secretary		Carrie MacLaren, Metro Attorney	
Attest:		Approved as to form:	
		Lynn Peterson, Council President	
ADOPTED by the N	Metro Council this day of Jun	ne 2023.	
dem		eriteria in section 3.09.070 of the Metro Code, as ed May 11, 2023, attached and incorporated into this	
	Metro District Boundary Map is incorporated into this ordinance.	hereby amended, as indicated in Exhibit A, attached	
THE METR	O COUNCIL ORDAINS AS FO	DLLOWS:	
WHEREAS now, therefore,	, the Council held a public hearin	ng on the proposed amendment on May 18, 2023;	
	•	ies with Metro Code 3.09.070; and	
territory; and		he annexation from the owners of the land in the	
allow urbanization c	of the territory; and	ior to application of land use regulations intended to	
WHEREAS	, Title 11 (Planning for New Urba	an Areas) of the Urban Growth Management	
	, the Metro Council added the ter 070A adopted on November 16, 2	rritory to the urban growth boundary (UGB) by 2005; and	
	Harper Houf Peterson Righellis, acres of Hillsboro ("the territory"	s, Inc. has submitted a complete application for ") to the Metro District; and	
HILLSBORO ON T SEWELL AVE	HE EAST SIDE OF NE) Marissa Madrigal with the Concurrence of) Council President Lynn Peterson	
METRO DISTRICT APPROXIMATELY	BOUNDARY 7 20.27 ACRES LOCATED IN) Introduced by Chief Operating Officer	
	E OF ANNEXING TO THE) ORDINANCE NO. 23-1493	



STAFF REPORT

IN CONSIDERATION OF ORDINANCE NO. 23-1493, FOR THE PURPOSE OF ANNEXING TO THE METRO BOUNDARY APPROXIMATELY 20.27 ACRES LOCATED IN HILLSBORO ON THE EAST SIDE OF NE SEWELL AVE

Date: May 11, 2023 Prepared by: Glen Hamburg
Department: Planning, Development & Research Associate Regional Planner

BACKGROUND

CASE: AN-0223, Annexation to Metro District Boundary

PETITIONER: Harper Houf Peterson Righellis, Inc.

205 SE Spokane Street, Suite 200

Portland, OR 97202

PROPOSAL: The petitioner requests annexation of land in Hillsboro to the Metro District Boundary.

LOCATION: The parcel is located on the east side of NE Sewell Ave, approximately 950 feet north of

NE Evergreen Rd. The parcel is approximately 20.27 acres in area and can be seen in

Attachment 1.

ZONING: The land is zoned Industrial Sanctuary (I-S) by the City of Hillsboro.

The parcel was added to the urban growth boundary (UGB) in 2005. The territory must be annexed into the Metro District for urbanization to occur.

APPLICABLE REVIEW CRITERIA

The criteria for an expedited annexation to the Metro District Boundary are contained in Metro Code (MC) Section 3.09.070.

3.09.070 Changes to Metro's Boundary

(E) The following criteria shall apply in lieu of the criteria set forth in subsection (d) of section 3.09.050. The Metro Council's final decision on a boundary change shall include findings and conclusions to demonstrate that:

1. The affected territory lies within the UGB;

Staff Response:

The parcel was brought into the UGB in 2005 through the Metro Council's adoption of Ordinance No. 05-1070A. Therefore, the affected territory is within the UGB and the application meets the criteria of MC Subsection 3.09.070(E)(1).

2. The territory is subject to measures that prevent urbanization until the territory is annexed to a city or to service districts that will provide necessary urban services; and

Staff Response:

The City of Hillsboro has already annexed the affected territory with approval of City File No. AN-006-22. The application meets the criteria of MC Subsection 3.09.070(E)(2).

3. The proposed change is consistent with any applicable cooperative or urban service agreements adopted pursuant to ORS Chapter 195 and any concept plan.

Staff Response:

The subject territory has land use plan designations of "Industrial" in the City of Hillsboro's March 2023 Comprehensive Plan Map. The proposed boundary change would allow for industrial development of the subject territory. The subject territory is already within the UGB and is not in an urban reserve with a concept plan. Urban services will be provided by the City of Hillsboro and Clean Water Services (CWS). The application meets the criteria in MC Subsection 3.09.070(E)(3).

ANALYSIS/INFORMATION

Known Opposition: There is no known opposition to this application.

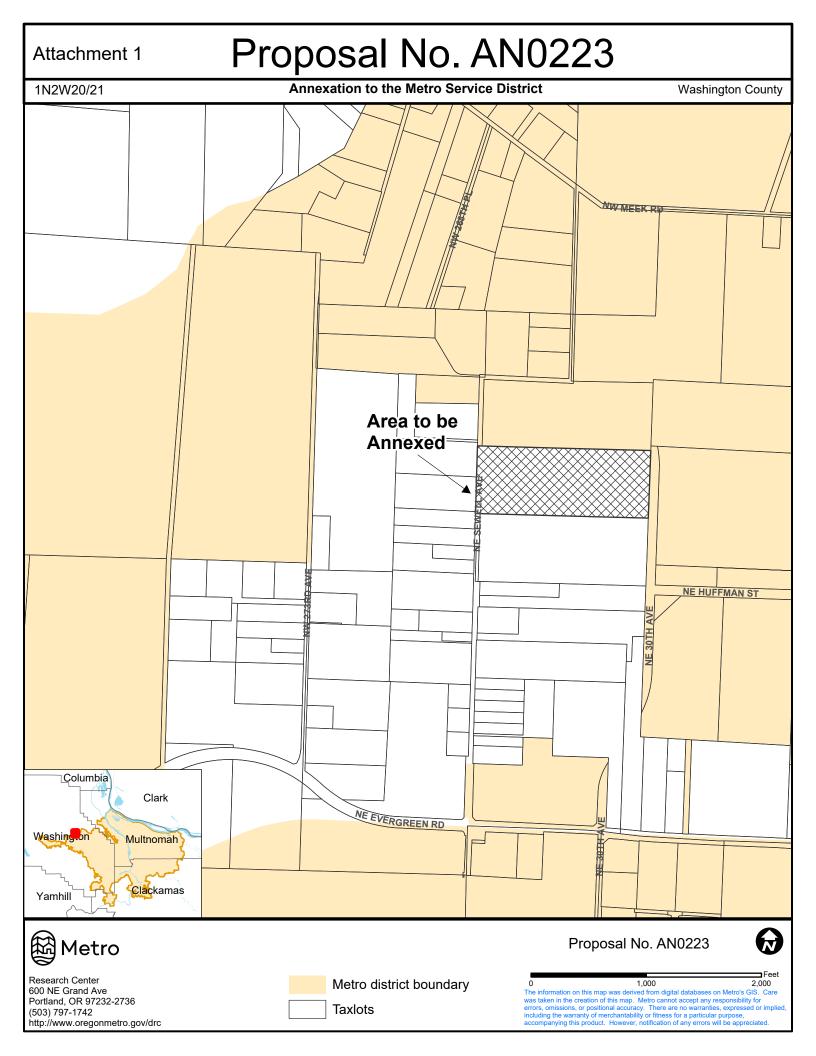
Legal Antecedents: Metro Code 3.09.070 allows for annexation to the Metro District boundary.

Anticipated Effects: This amendment will add approximately 20.27 acres to the Metro District. The land is currently within the UGB and approval of this request will allow for the urbanization of the land to occur consistent with the City of Hillsboro Comprehensive Plan.

Budget Impacts: The applicant was required to file an application fee to cover all costs of processing this annexation request. Therefore, there is no budget impact.

RECOMMENDED ACTION

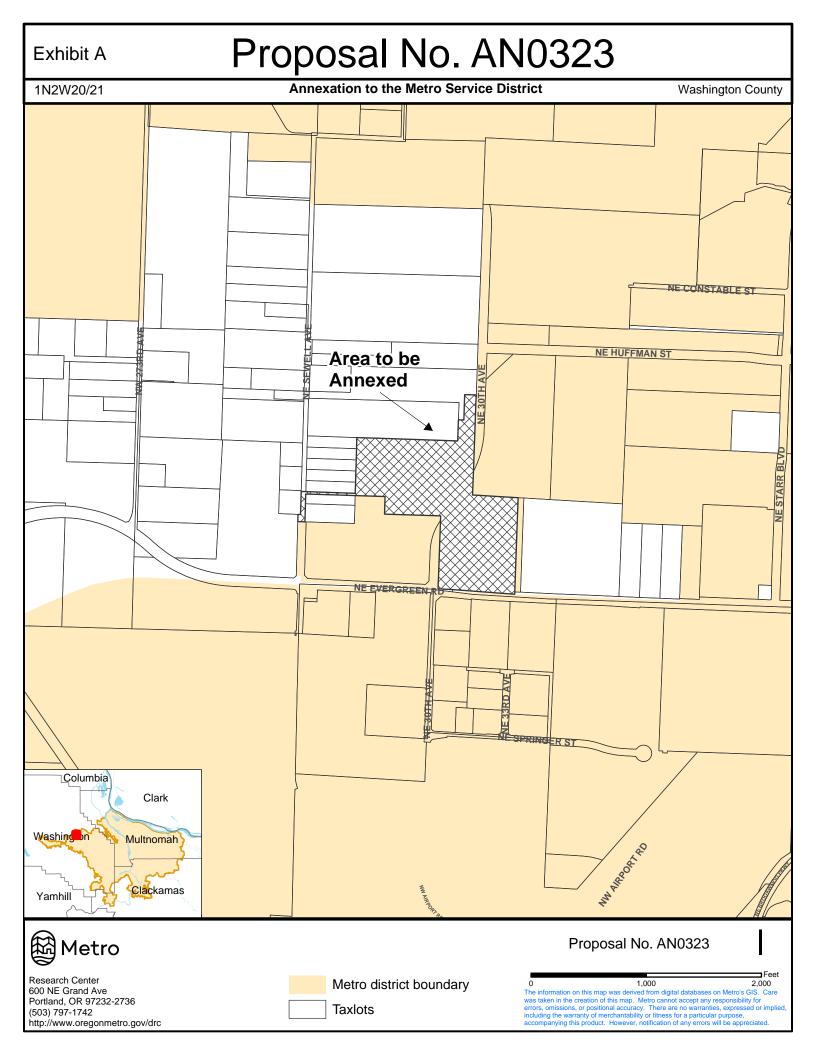
Staff recommends adoption of Ordinance No. 23-1493.



Ordinance No. 23-1494, For the Purpose of Annexing to the Metro District Approximately 27.41 Acres Located in Hillsboro on the East Side of NE Sewell Ave and the North Side of NE
Evergreen Rd
Ordinances
Metro Council Meeting Thursday, May 18 th , 2023

BEFORE THE METRO COUNCIL

FOR THE PURPOSE OF ANNEXING TO TOMETRO DISTRICT BOUNDARY	HE) ORDINANCE NO. 23-1494		
APPROXIMATELY 27.41 ACRES LOCATE			
IN HILLSBORO ON THE EAST SIDE OF N SEWELL AVE AND THE NORTH SIDE OF	,		
EVERGREEN RD	F NE) Council President Lynn Peterson)		
	,		
WHEREAS, Harper Houf Peterson Rig annexation of 27.41 acres of Hillsboro ("the ter	ghellis, Inc. has submitted a complete application for rritory") to the Metro District; and		
WHEREAS, the Metro Council added Ordinance No. 05-1070A adopted on November	the territory to the urban growth boundary (UGB) by er 16, 2005; and		
	w Urban Areas) of the Urban Growth Management rict prior to application of land use regulations intended to		
WHEREAS, Metro has received conseterritory; and	ent to the annexation from the owners of the land in the		
WHEREAS, the proposed annexation of	complies with Metro Code 3.09.070; and		
WHEREAS, the Council held a public now, therefore,	hearing on the proposed amendment on May 18, 2023;		
THE METRO COUNCIL ORDAINS A	AS FOLLOWS:		
1. The Metro District Boundary Mand incorporated into this ordinates of the second sec	Map is hereby amended, as indicated in Exhibit A, attached nance.		
	The proposed annexation meets the criteria in section 3.09.070 of the Metro Code, as demonstrated in the Staff Report dated May 11, 2023, attached and incorporated into this ordinance.		
ADOPTED by the Metro Council this day	of June 2023.		
	Lynn Peterson, Council President		
Attest:	Approved as to form:		
Connor Ayers, Recording Secretary	Carrie MacLaren, Metro Attorney		



STAFF REPORT

IN CONSIDERATION OF ORDINANCE NO. 23-1494, FOR THE PURPOSE OF ANNEXING TO THE METRO BOUNDARY APPROXIMATELY 27.41 ACRES LOCATED IN HILLSBORO ON THE EAST SIDE OF NE SEWELL AVE AND THE NORTH SIDE OF NE EVERGREEN RD

Date: May 11, 2023 Prepared by: Glen Hamburg
Department: Planning, Development & Research Associate Regional Planner

BACKGROUND

CASE: AN-0323, Annexation to Metro District Boundary

PETITIONER: Harper Houf Peterson Righellis, Inc.

205 SE Spokane Street, Suite 200

Portland, OR 97202

PROPOSAL: The petitioner requests annexation of land in Hillsboro to the Metro District Boundary.

LOCATION: The parcels are located on the east side of NE Sewell Ave and the north side of NE

Evergreen Rd, west of NE Starr Blvd. The parcels total approximately 27.41 acres in area

and can be seen in Attachment 1.

ZONING: The land is zoned Industrial Sanctuary (I-S) by the City of Hillsboro.

The parcels were added to the urban growth boundary (UGB) in 2005. The territory must be annexed into the Metro District for urbanization to occur.

APPLICABLE REVIEW CRITERIA

The criteria for an expedited annexation to the Metro District Boundary are contained in Metro Code (MC) Section 3.09.070.

3.09.070 Changes to Metro's Boundary

(E) The following criteria shall apply in lieu of the criteria set forth in subsection (d) of section 3.09.050. The Metro Council's final decision on a boundary change shall include findings and conclusions to demonstrate that:

1. The affected territory lies within the UGB;

Staff Response:

The parcels were brought into the UGB in 2005 through the Metro Council's adoption of Ordinance No. 05-1070A. Therefore, the affected territory is within the UGB and the application meets the criteria of MC Subsection 3.09.070(E)(1).

2. The territory is subject to measures that prevent urbanization until the territory is annexed to a city or to service districts that will provide necessary urban services; and

Staff Response:

The City of Hillsboro has already annexed the affected territory with approval of City File Nos. AN-002-22, AN-005-22, and AN-010-22. The application meets the criteria of MC Subsection 3.09.070(E)(2).

3. The proposed change is consistent with any applicable cooperative or urban service agreements adopted pursuant to ORS Chapter 195 and any concept plan.

Staff Response:

The subject territory has land use plan designations of "Industrial" in the City of Hillsboro's March 2023 Comprehensive Plan Map. The proposed boundary change would allow for industrial development of the subject territory. The subject territory is already within the UGB and is not in an urban reserve with a concept plan. Urban services will be provided by the City of Hillsboro and Clean Water Services (CWS). The application meets the criteria in MC Subsection 3.09.070(E)(3).

ANALYSIS/INFORMATION

Known Opposition: There is no known opposition to this application.

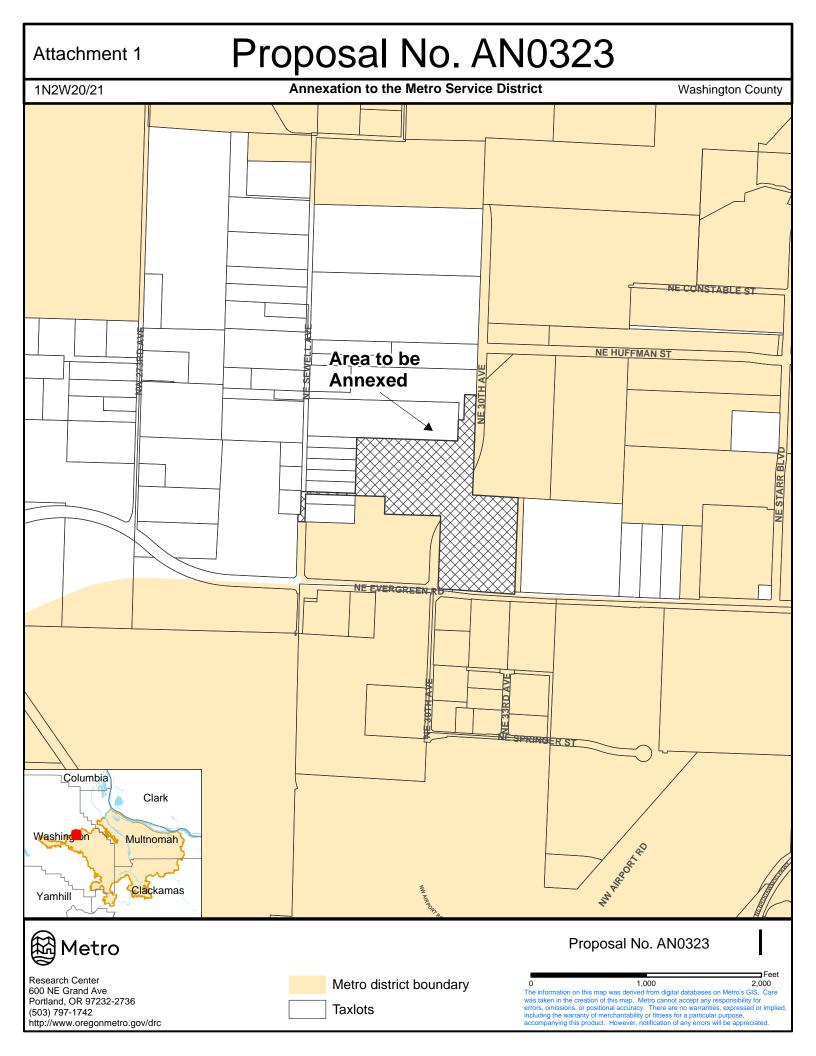
Legal Antecedents: Metro Code 3.09.070 allows for annexation to the Metro District boundary.

Anticipated Effects: This amendment will add approximately 27.41 acres to the Metro District. The land is currently within the UGB and approval of this request will allow for the urbanization of the land to occur consistent with the City of Hillsboro Comprehensive Plan.

Budget Impacts: The applicant was required to file an application fee to cover all costs of processing this annexation request. Therefore, there is no budget impact.

RECOMMENDED ACTION

Staff recommends adoption of Ordinance No. 23-1494.



Materials following this page were distributed at the meeting.



Council Discussion of the FY 2023-24 Approved Budget

May 18, 2023

Upcoming Budget Process

- Today: Budget discussion & public hearing
- May 25: Budget discussion & public hearing
- June 1: TSCC budget hearing
- June 2: Budget amendments & notes due to FRS

Upcoming Budget Process

- June 13: Discussion of budget amendments & notes
- June 15: First reading of resolution to adopt budget, vote on budget amendments & notes, public hearing
- June 22: Vote to adopt budget

Questions?

2019 Parks and Nature Large Scale Community Vision Pilot Funding

Council Meeting May 18, 2023



Background | Large scale community visions program



\$30 million for investments in capital projects that deliver nature uplift and projects that address jobs, housing and transportation

Council approved pilot program handbook and notice of funding availability emphasized projects must

- Be driven by community engagement and community interests
- Catalyze investments in transformative regional-scale projects that increase access to nature for people in urban areas and/or improve the resilience of urban natural areas
- Leverage public/private investments in affordable housing, transit and connections to local or regional parks
- Be the result of a partnership with other public agencies and private organizations



Pilot round and review process for up to \$10 million



Summer 2022

NOFA received 4 letters of intent

Winter 2022

Met with each letter of intent submitter

Spring 2023


3 applications received

April 2023

Council work session to review three applications

May 2023

Council consideration and approval of resolution 23-5322



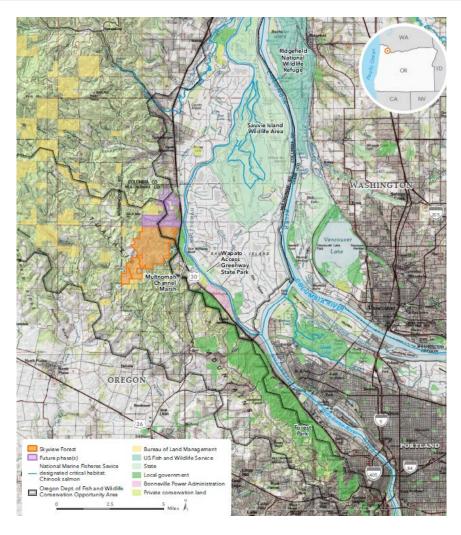
North Tualatin Mountains Forest Site Acquisition







- Requested \$3.5 million as match for a federal grant to protect an over 3,000 acre working research forest
- Opportunity to protect a significant parcel of land in an area already identified as priority habitat for Metro's land acquisition
- Opportunities for future mass timber research funding and carbon mitigation research for biofuel development



OMSI Waterfront Education Park







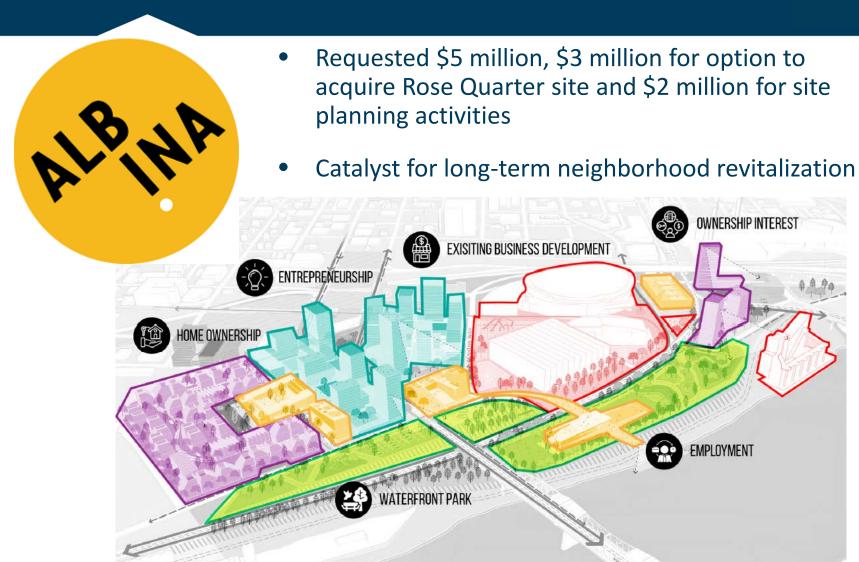


- Requested \$10 million for construction of Waterfront Education Park
- Project is catalyst for broader OMSI district vision and center for tribal nations
- Near term nature uplift in urban center of Portland



Site acquisition readiness in Albina <u>District</u>





Council direction at April 25 work session



- Demonstrate support to all three projects and help them become award ready
- Remain accountable to bond requirements and bond measure criteria
- Be strategic and efficient with program funding to ensure future flexibility

Resolution 23-5322



- Allows Council to designate awards to three proposed projects pending fulfilling bond requirements
 - Tualatin Mountain Acquisition Project up to \$3.5 million
 - OMSI Waterfront Education Park up to \$7 million
 - Site Acquisition Readiness, Albina Vision Trust up to \$5 million
- Articulates funding awards that are based on application requests, providing certainty to applicants and allowing flexibility to respond to changing project dynamics
- Ensures only \$10 million of pilot round LSCV program funds spent

Future Council touchpoints



Within 3 months:

- Updates on progress toward readiness to execute a funding award for each proposed project
- Discussion and direction on how to update and evolve the program so that it may best serve the goals of the bond measure, continue to address Metro Council's direction and meet the needs of the community in the future.

• Within 12 months:

Finalization of funding agreements

Resolution No. 23-5322



For the purpose of selecting three parks and nature bond large scale community visions projects and awarding funding for the initial program cycle

