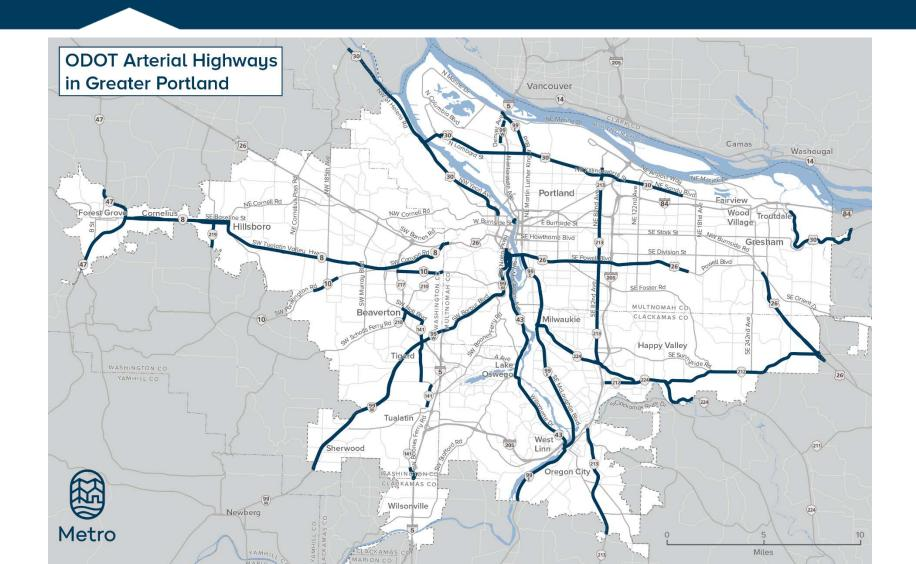


Project update for JPACT September 17, 2020

#### What we'd like to share with you today

- Background
- Summary of project work
- How the work will be used
- Calendar for finalizing project

## ODOT-owned arterial highways



## Historical background

1934

#### **Today**




Photo credit: vintageportland.wordpress.com

Photo credit: City of Portland

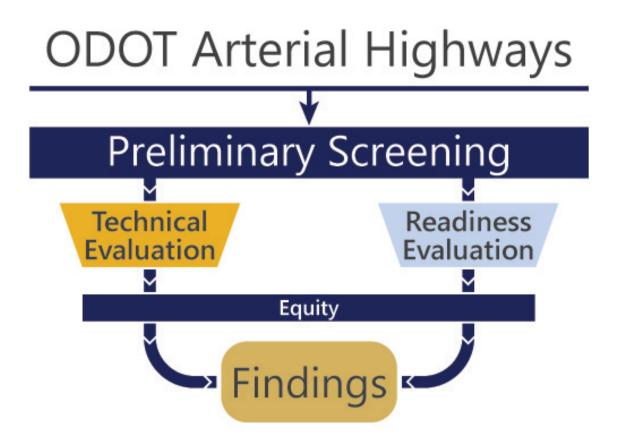
82<sup>nd</sup> Avenue (Hwy 213)

#### Project overview

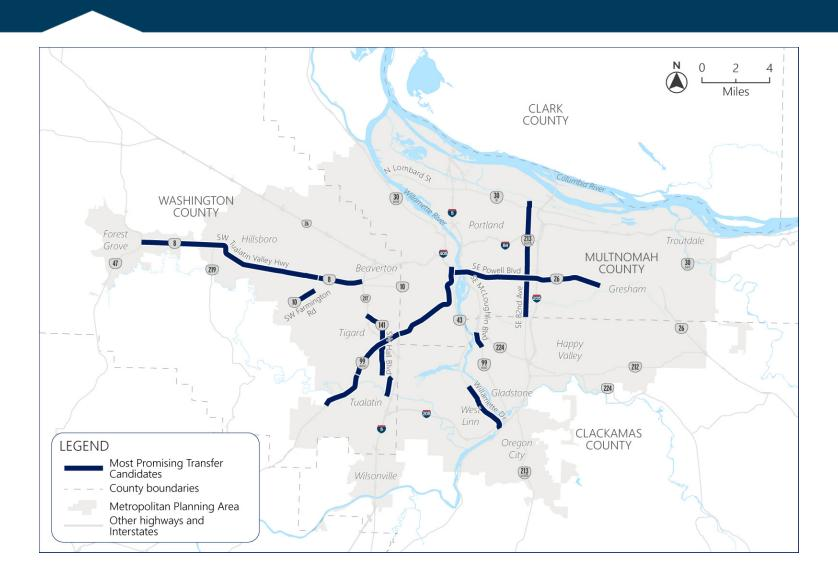


- Included in the 2018 Regional Transportation Plan (RTP)
- Aims to create framework for regional action on jurisdictional transfer
- Opportunity to address issues related to classifications, cost estimates and mechanisms for transfer
- Does not commit funds or commit a jurisdiction to transfer

## Evaluation approach



# Top tier corridors based on technical & readiness evaluations



### Work completed

- Policy Framework with best practices
- Inventory & Atlas of candidate corridors
- Evaluation of corridors
- Cost Estimation Methodology
- Roadway classification recommendations
- Equity considerations memo
- Needs Assessment of top tier corridors

Download and review report at:

www.oregonmetro.gov/jurisdictionaltransfer

#### How will this work will be used

- JPACT and Metro Council will be "Accepting" the report to carry it forward to the next RTP update
  - Could evolve further in next RTP process
- Will be housed in RTP and will become a tool to help cities/counties complete transfers
- Could become a consideration for how projects in RTP are carried out

#### Calendar

- Public Comment Period 9/15 10/22
- September 15 Metro Council Informational
- September 16 C 4 metro sub-committee briefing
- September 17 JPACT Informational
- October 12 EMCTC, WCCC briefings
- December 17 JPACT and Metro Council Action to accept final report for inclusion in 2023 RTP Appendix



Thank you! www.oregonmetro.gov/jurisdictionaltransfer